Bear-Human Interaction Monitoring Report

Sacramento Municipal Utility District

Hydro License Implementation • March 2019
Upper American River Project
FERC Project No. 2101







TABLE OF CONTENTS

1.0 INTRODUCTION AND BACKGROUND		3
2.0 MONITORING PLAN OBJECTIVES		3
3.0 STUDY AREA AND SAMPLING LOCATIONS		4
4.0 METHODS		5
5.0 RESULTS AND DISCUSSION		6
6.0 UPCOMING SURVEY PLANS		8
7.0 LITERATURE CITED		8
LIST OF TABLES Table 1. Sites associated with the UARP bear-human interaction monito	ring progran	n.4
LIST OF FIGURES		
Figure 1. Bear Monitoring Study Area Overview		9

LIST OF ATTACHMENTS

Attachment 1: Sample Signage

Attachment 2: Completed forms from 2018 Season

Attachment 3: Table Summarizing Bear-Human Interactions



Acronyms and Abbreviations

Acronym	Definition
CDFW	California Department of Fish and Wildlife
FERC	Federal Energy Regulatory Commission
GPS	Global Positioning System
SMUD	Sacramento Municipal Utility District
SWRCB	State Water Resources Control Board
UARP	Upper American River Project
USDA	U.S. Department of Agriculture
USFS	U.S. Forest Service
USFWS	U.S. Fish and Wildlife Service



1.0 INTRODUCTION AND BACKGROUND

This Bear-Human Interaction Monitoring Report addresses monitoring set forth in Condition Number 31 of Appendix B (USDA Forest Service section 4(e) conditions of the new license issuance order (Federal Energy Regulatory Commission [FERC] 2014) for the Upper American River Project (UARP; FERC Project 2101), owned and operated by the Sacramento Municipal Utility District (SMUD).

The UARP lies within El Dorado and Sacramento counties, primarily within lands of the Eldorado National Forest. The UARP consists of three major storage reservoirs: Loon Lake, Union Valley, and Ice House (with a combined capacity of approximately 379,000 acre-feet), eight smaller regulating or diversion reservoirs, and eight powerhouses. The UARP also includes recreation facilities containing over 700 campsites, five boat ramps, hiking paths, and bicycle trails at the reservoirs.

In consultation with stakeholders and the resource agencies, SMUD developed a plan to monitor bear-human interactions (Plan) (SMUD 2015). The monitoring described by this Plan will be used to determine if the measures (primarily installation of bear-proof food and trash lockers and public education) implemented by the resource agencies are successful in decreasing the number of bear incidents in the UARP. Additionally, the monitoring will help inform resource managers where there are still problems that may need to be addressed with additional bear management measures. Results of bear-human interaction monitoring conducted during the recreation season of 2018 are provided in this report.

2.0 MONITORING PLAN OBJECTIVES

The primary objectives and rationale for the bear management monitoring program, as described in Condition No. 31 – Monitoring Program of the USFS 4(e) conditions, are:

Monitor effectiveness of measures related to bear management using a method acceptable to FS, FWS, and CDFG.

This monitoring will help determine if bear management measures used to keep bear populations away from recreation sites within the UARP are effective. As described in Settlement Agreement Article 1-6.10;

If, over a 5-year period, monitoring indicates that the number of bear/human interaction incidents does not decline or decrease in severity, the licensee shall work with FS, FWS, and CDFG to identify and implement additional measures necessary to reduce such problems.

March 2019 3



3.0 STUDY AREA AND SAMPLING LOCATIONS

As was done in 2016 and 2017, monitoring was carried out at developed, UARP-related recreation facilities within the Project area (Figure 1 and Table 1). Which included both day-use and overnight facilities; hosted and unhosted.

Table 1. Sites associated with the UARP bear-human interaction monitoring program

Facility	Existing Lockers/ Trash*	Hosted Site	Monitored	Comment
Northshore RV CG	N	N	Y	Monitoring form box installed
Loon Lake Family CG; Boat Launch RV CG; Equestrian CG; Group CG; and Equestrian Group CG	Y	Y	Y	Host administering multiple LL facilities was responsible for collecting forms
Red Fir CG	N	N	Y	Monitoring form box installed; Bear lockers installed
Pleasant Boat In CG	N	N	N	Monitoring Box not deployed here; Bear lockers installed.
Airport Flat CG	Υ	N	Y	Monitoring form box installed
Gerle Creek CG	Y	Y	Y	Host supplied with forms
Sunset Family CG	Υ	Y	N	Campground closed in 2018 for renovations
Fashoda CG	Y	Y	Y	Host supplied with forms
West Point CG	. N	N	Y	Monitoring form box installed
Yellowjacket CG	N	Y	Y	Host supplied with forms
Wench Family and Group CG	Y	Y	Y	Host supplied with forms
Wolf Creek Family and Group CG	Y	Y	Y	Host supplied with forms
Azalea Cove CG	N	N	N	Site Closed for the Season; Bear lockers installed
Big Silver Group CG	N	N	Y	Monitoring form box installed; Bear lockers installed



Camino Cove CG	N	N	Y	Monitoring form box installed; Bear lockers installed.
Jones Fork CG	Y	N	Y	Monitoring form box installed
Lone Rock CG	Y	N	Y	Monitoring form box installed
Ice House Family CG	N	Y	Y	Host supplied with forms
Northwind CG	N	N	Y	Monitoring form box installed; Bear lockers installed.
Strawberry Point CG	N	N	Y	Monitoring form box installed; Bear lockers installed.
		Day-use Areas		
Angel Creek	N	N	N	Site closed for season; Bear-proof trash receptacles installed.
Gerle Creek	N	Y	Y	Host supplied with forms
Ice House	N	Y	Y	Host supplied with forms
Fashoda	N	Y	Y	Host supplied with forms
Jones Fork	N	N	Y	Monitoring form box installed at CG
Big Silver	N	N	Y	Monitoring form box installed at CG
Wench Creek	Y	Y	Y	Host supplied with forms
Loon Lake – Desolation Wilderness	N	N	Y	Monitoring form box installed at TH

^{*} Bear lockers were installed at a number of these sites at the conclusion of the recreation season.

4.0 METHODS

At the close of the 2017 recreation season, USFS staff removed most of the bearmonitoring form boxes that were installed earlier in the season in order to protect them from the weather. Prior to the start of the 2018 recreation season (Memorial Day weekend), SMUD and the USFS coordinated the redeployment of the boxes and forms at unhosted sites (See Attachment 1 for sample form). Signs alerting recreationists of the bear monitoring program, were installed by USFS staff. On May 22, 2018 the USFS hosted a recreation season kickoff meeting with its recreation concessionaire American

Sacramento Municipal Utility District Upper American River Project FERC Project No. 2101



Land and Leisure (AL&L). At this meeting, SMUD staff discussed the bear monitoring program and asked for the help of AL&L staff at hosted campgrounds to distribute forms and collect information from campers. In addition, CDFW participated with a bear awareness presentation and urged USFS and AL&L staff to continue to educate recreationists on bear safety and enforce food storage rules.

SMUD staff made several follow-up visits to a subset of the locations to check-in with camp hosts to see if more forms were needed and whether bear encounters were being recorded. A sample of unhosted sites were also checked for forms. The sites that were checked all had forms available and the campground hosts were actively engaged in helping with the reporting. Following the conclusion of the recreation season in early October 2018, SMUD contacted the USFS to ask for assistance in collecting the completed forms from camp hosts and unhosted sites. The completed forms were collected by USFS staff and provided to SMUD in the fall and several additional forms were delivered in March of 2019.

5.0 RESULTS AND DISCUSSION

SMUD received 32 completed forms from the USFS for the 2018 recreation season (Attachment 3), the results of which are summarized in an excel table located in Attachment 4. The reports came from Gerle Creek (8), Ice House (8), Airport Flat (5), Azalea Cove (2), Northshore (2), Northwind (1), Strawberry Point (1), Wench Creek (1), Wolf Creek (1) and three from other areas in the Crystal Basin. There were several other reported incidents that came from sites not associated with the Crystal Basin and SMUD's UARP and these have not been included in the discussion.

In 2016 the majority of the reported interactions came from around Gerle Creek Campground, while in 2017 the reports came from more locations in the Crystal Basin as awareness of the monitoring program increased. In 2018 there were fewer overall reports than 2017, 32 vs. 43, but the reports were similarly distributed across the Crystal Basin with 11 unique sites in 2018 compared to 13 in 2017 (Figure 1). The Gerle Creek/Airport Flat area remains especially active for recorded bear encounters with some property damage reported, including a broken window on a vehicle (in 2017 vehicle windows were broken too). Visitor's report that this bear is not easily deterred, and several campers have ended their trips early for fear of the bear repeatedly interfering with their camping experience. 2018 also had a big spike in incidents around Ice House Reservoir (10), occurring at the boat launch camping area and the main campground as well as Northwind and Strawberry Campgrounds. Some campers reported bold bear activity here as well. There are currently no bear-proof food lockers at the Ice House area campgrounds; these will be installed during the campground reconstruction scheduled for 2022, as described in SMUD's Bear-Proofing Implementation Plan (SMUD 2016).



In 2018, 18 of the 32 reports, or 56%, indicated that the bear or bears consumed food from a camp. In most of these cases food was not properly stored in a bear-proof food locker. In 55% of the instances where a bear consumed food, bear-proof food lockers were available and campers left some food or garbage out of the locker. These numbers seem to indicate that more education is needed so that visitors understand that **all food or scented products** need to be stored in a bear-proof food locker. This message needs to be consistently conveyed and enforced by the USFS and its concessionaire hosts. It should be noted that SMUD installed approximately 75 more bear-proof food lockers at multiple sites throughout the UARP, including several of the sites that had incidents last year (Northwind, Strawberry Point and Azalea Cove), and the few remaining sites that do not have lockers will be refurbished with new lockers in the next couple of years coincident with the various campground upgrades as mentioned above.

Based on the monitoring results to-date and observations made by SMUD, the following recommendations are made:

- 1. Signage informing visitors of the bear monitoring program need to be placed in highly visible locations within the campgrounds; ideally at multiple locations.
- 2. SMUD, CDFW and the USFS should meet prior to the beginning of the recreation season to coordinate efforts.
- 3. SMUD, CDFW and the USFS should continue to present information on the monitoring program to the concessionaire's campground hosts during an annual meeting and emphasize the importance of proper food storage.
- 4. SMUD or the USFS should check-in on the campground hosts at least once during the season to replenish forms.
- 5. SMUD and USFS should meet briefly once toward the middle of the recreation season to discuss the need for more forms, cooperation of concessionaire staff, how often boxes are being checked and whether signage is adequate, among other things.
- 6. At the end of the recreation season, SMUD or USFS should interview the concessionaire's campground hosts to get feedback on the bear incidents that may have occurred and to solicit input on any needed improvements to the monitoring.
- 7. Because there appears to be one or more problem bears in the Gerle Creek/Airport area as well as the Ice House area, CDFW may want to coordinate with the USFS on a strategy to address the problem. Campground hosts should have a nightly routine to check-in with each camper reminding them to store all food securely.
- 8. SMUD will continue to install bear-proof food lockers at recreation locations per the installation schedule described in SMUD's Bear-Proofing Implementation Plan (SMUD 2016).

Sacramento Municipal Utility District Upper American River Project FERC Project No. 2101



In terms of bear management, SMUD will provide the results of the monitoring to the USFS and CDFW and any management decisions or actions will be at the discretion of those agencies.

6.0 UPCOMING SURVEY PLANS

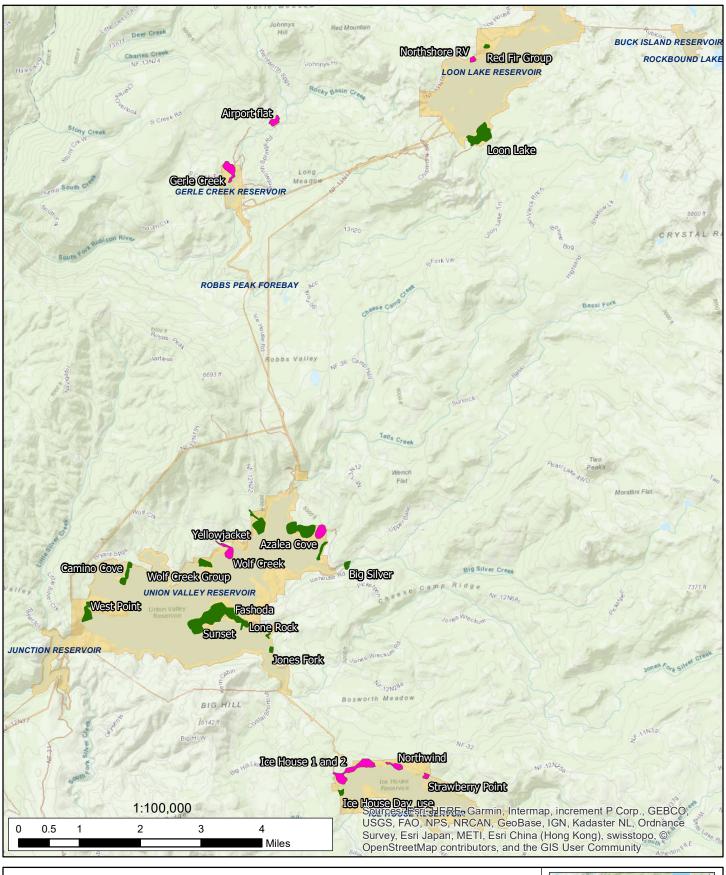
In accordance with the Plan (SMUD 2015), monitoring will occur annually during the recreation season (approximately Memorial Day through the end of September). For 2019, SMUD will ensure that each site to be monitored, including hosted sites, has adequate signage to educate the public about bears and to inform visitors of the monitoring program. SMUD will attend the annual kick-off meeting with the recreation concessionaire and the USFS to present the details of the monitoring program and enlist the support and assistance of the camp hosts and USFS recreation staff. For the monitoring to be effective it will be imperative to make sure the visiting public knows about the monitoring program and their need to fill out forms following any incidents. It is equally important that all sites have forms available throughout the year and that all forms are collected and returned to SMUD at the close of the season.

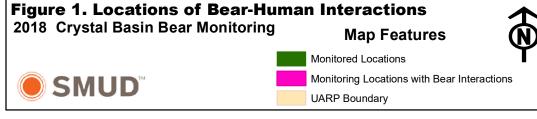
7.0 LITERATURE CITED

FERC (Federal Energy Regulatory Commission). 2014. Federal Energy Regulatory Commission Order 148 FERC 62,070 Issuing New License for the Sacramento Municipal Utility District Upper American River Hydroelectric Project No. 2101. Issued July 23, 2014.

SMUD. 2015. Bear-Human Interaction Monitoring Plan. Hydro License Implementation for the Upper American River Project (FERC Project No. 2101).

SMUD. 2016. Bear-Proofing Implementation Plan. Hydro License Implementation for the Upper American River Project (FERC Project No. 2101).











Attachment 1

ATTENTION

In the event that you have an

Encounter with a Bear

at or near this facility, please fill out a Bear-Human Interaction Monitoring Form.

The forms are located in a box near this sign and can be placed back into the box upon completion or dropped off with a Camp Host or USFS personnel.

Your effort will help us better manage our important wildlife resources.

Thank you.





Attachment 2



ected by: _	(USFS/camp host



Bear Management Monitoring Crystal Basin Recreation Area



3. Visitor activity:
a)Camping – developed campground
b. Camping – undeveloped campsite/wilderness
c. Day use area
d. Hiking on maintained trail
e. Other

6. Location of encounter:		11. How did the bear react to you?
a. Airport Flat campground	o. Northshore RV campground	After awhile, it went away when we
b. Angel Creek day use area	p. Pleasant campground	12 What did you do than? Flashed our Flash light
c. Azalea Cove campground	q. Red Fir group campground	12. What did you do then?
d. Big Silver group campground	r. Strawberry Point campground	20 to Campsite Host and talked to them
e. Camino Cove campground	s. Sunset campground/boat launch	
f. Fashoda campground	t. Union Valley bike trail	13. How did the bear react to your response?
g. Gerle Creek campground complex	u. Wench Creek campground	
h.)Ice House campground/	v. Wench Creek group campground	The bear took our bag of trash when
boat launch/day use area	w. West Point campground/boat launch	We left own Site to talk to the Host. 14. How close did you come to the bear (how many feet)?
i. Jones Fork campground	x. Wolf Creek campground	
j. Junction Reservoir boat launch	y. Wolf Creek group campground	_30-50 feet whon we saw it & heard
k. Lone Rock campground	z. Yellowjacket campground/boat launch	15. Was human food present? It in the woods
I. Loon Lake campground/boat ramp	Other	
m. Loon Lake chalet		a. 1 doa 110t iii bear 100iotaire 001ttaire
n. Northshore campground		b. Food in bear resistant container of No food present — It was put a way c. Food odor only f. Unknown
7 Number and description of bea	ars (how many, what color, size, adult or cub, sex?);	c. Food odor only f. Unknown in car after
<i>2</i> , , , , , , , , , , , , , , , , , , ,	ear-seems like anadult	16. Did the bear eat any human food? a. No (b) Yes (what?) NW + Yash by by be yes Charps
8. Did the bear(s) harm anyone	e?	c. Unknown
a. No b. Yes* (describe)		17. Did the bear damage property? a. No b. Yes (list property and estimate costs)
	a way aaw tha haav?	a. No(b. Yes (list property and estimate costs) \(\frac{\pi}{2} \) \(\frac{\pi}{2} \)
9. What were you doing before	e you saw the bear:	40 Day 1 Charles a Carting (autional)
Cleaning up at	ter dinner	18. Details of bear-human interaction (optional):
\mathcal{I}		On our first night (6/14/2018) The bear came
	when you first saw it? he woods down below with the bear or a bear was harmed in the incident,	at night. This hight we had dry, packaged food out. It tore through the screened
please report to the USFS Range	r and California Department of Fish and Wildlife.	canopy and ate ohips, blueberries,
		tinner rolls, tortillas, and a few
		alylyter roll) withings, and a low
		other things.
		A STATE OF THE STA



For office use only:	
Report collected by:	(USFS/camp host)
Date:	



Bear Management Monitoring Crystal Basin Recreation Area



1. Person(s) involved:	
Name: Address: _ City: Zip code: \$ Country:	
2. Describe yourself: a. Visitor b. Camp host c. USFS employee d. Contractor e. Other	3. Visitor activity: a. Camping – developed campground b. Camping – undeveloped campsite/wilderness c. Day use area d. Hiking on maintained trail e. Other
4. Group size:	

a. Airport Flat campground b. Angel Creek day use area c. Azalea Cove campground q. Red Fir group campground d. Big Silver group campground e. Camino Cove campground f. Fashoda campground g. Gerle Creek campground complex h. Ice House campground boat launch/day use area i. Jones Fork campground b. Lone Rock campground c. Northshore RV campground p. Pleasant campground q. Red Fir group campground r. Strawberry Point campground s. Sunset campground/boat launch t. Union Valley bike trail u. Wench Creek campground v. Wench Creek group campground v. West Point campground/boat launch x. Wolf Creek group campground y. Wolf Creek group campground z. Yellowjacket campground/boat launch	12. What did you do then? Went back to had 13. How did the bear react to your response? Ran away 14. How close did you come to the bear (how many feet)? 12 feet 15. Was human food present?
b. Angel Creek day use area c. Azalea Cove campground q. Red Fir group campground d. Big Silver group campground r. Strawberry Point campground e. Camino Cove campground s. Sunset campground/boat launch f. Fashoda campground t. Union Valley bike trail g. Gerle Creek campground complex h. Ice House campground/ wpper boat launch/day use area i. Jones Fork campground j. Junction Reservoir boat launch y. Welf Creek group campground y. Wolf Creek group campground y. Wolf Creek group campground y. Wolf Creek group campground	12. What did you do then? Went have to had 13. How did the bear react to your response? Ran away 14. How close did you come to the bear (how many feet)? 12 feet
d. Big Silver group campground e. Camino Cove campground f. Fashoda campground g. Gerle Creek campground complex h. Ice House campground/ wper boat launch/day use area i. Jones Fork campground g. Strawberry Point campground s. Sunset campground/boat launch t. Union Valley bike trail u. Wench Creek campground v. Wench Creek group campground w. West Point campground x. Wolf Creek campground y. Wolf Creek group campground	13. How did the bear react to your response? Ran away 14. How close did you come to the bear (how many feet)? 12 feet
e. Camino Cove campground f. Fashoda campground g. Gerle Creek campground complex h. Ice House campground/ wpw boat launch/day use area i. Jones Fork campground j. Junction Reservoir boat launch s. Sunset campground/boat launch t. Union Valley bike trail u. Wench Creek campground v. Wench Creek group campground w. West Point campground/boat launch x. Wolf Creek campground y. Wolf Creek group campground	13. How did the bear react to your response? Ran auso 14. How close did you come to the bear (how many feet)? 12 Feet
e. Camino Cove campground f. Fashoda campground g. Gerle Creek campground complex h. Ice House campground/ ware boat launch/day use area i. Jones Fork campground s. Sunset campground/boat launch t. Union Valley bike trail u. Wench Creek campground v. Wench Creek group campground w. West Point campground/boat launch x. Wolf Creek campground y. Wolf Creek group campground	13. How did the bear react to your response? Ran auso 14. How close did you come to the bear (how many feet)? 12 Feet
f. Fashoda campground g. Gerle Creek campground complex h. Ice House campground/ wpw boat launch/day use area i. Jones Fork campground y. Wench Creek group campground w. West Point campground/boat launch x. Wolf Creek campground y. Wolf Creek group campground	14. How close did you come to the bear (how many feet)?
g. Gerle Creek campground complex h. Ice House campground/ boat launch/day use area i. Jones Fork campground j. Junction Reservoir boat launch u. Wench Creek campground v. Wench Creek group campground w. West Point campground/boat launch x. Wolf Creek campground y. Wolf Creek group campground	14. How close did you come to the bear (how many feet)?
boat launch/day use area i. Jones Fork campground j. Junction Reservoir boat launch v. Wench Creek group campground w. West Point campground/boat launch x. Wolf Creek campground y. Wolf Creek group campground	14. How close did you come to the bear (how many feet)?
boat launch/day use area w. West Point campground/boat launch i. Jones Fork campground x. Wolf Creek campground j. Junction Reservoir boat launch y. Wolf Creek group campground	12 Feet
i. Jones Fork campgroundj. Junction Reservoir boat launchx. Wolf Creek campgroundy. Wolf Creek group campground	12 Feet
j. Junction Reservoir boat launch y. Wolf Creek group campground	
	15. Was human food present?
I. Loon Lake campground/boat ramp Other	13. Was Human room present.
m. Loon Lake chalet	(a) Food not in bear resistant container d. Food hung in tree
n. Northshore campground	b. Food in bear resistant container e. No food present
• -	c. Food odor only f. Unknown
7. Number and description of bears (how many, what color, size, adult or cub, sex?):	
	16. Did the bear eat any human food?
1- black - Young boar	a. No b: (Yes) (what?) Sour Crean + classe
8. Did the bear(s) harm anyone?	c. Unknown
a. No b. Yes* (describe)	47 Dilil I an damana manamba?
d. 170 b. 165 (d. 655.165)	17. Did the bear damage property?
9. What were you doing before you saw the bear?	a. No b. Yes (list property and estimate costs) NO
	18. Details of bear-human interaction (optional):
Speping	18. Details of bear-numan interaction (optional).
10. What was the bear doing when you first saw it?	
Exting Sour Gream + Cheese- Eating it off Table	
* If there was a physical encounter with the bear or a bear was harmed in the incident,	
please report to the USFS Ranger and California Department of Fish and Wildlife.	
please report to the osl s ranger and camerina beparament as a second	



For office use only:	
Report collected by:	(USFS/camp host)
Date:	



Bear Management Monitoring Crystal Basin Recreation Area



Name:	
Addres	
City: _	
Zip coc	
Country	
2. Describe yourself:	3. Visitor activity:
al Visitor	a. gamping – developed campground
b. Camp host	b. Camping – undeveloped campsite/wilderness
c. USFS employee	c. Day use area
d. Contractor	d. Hiking on maintained trail
e. Other	e. Other
4. Group size:	
, , , , ,	ered the bear)

6. Location of encounter:	11. How did the bear react to you? when light was put on him - ran - Than Came
a. Airport Flat campground o. Northshore RV campground	- when 11911 was par on pen - ravi - man carre
b. Angel Creek day use area p. Pleasant campground	12. What did you do then?
c. Azalea Cove campground q. Red Fir group campground	
d. Big Silver group campground r. Strawberry Point campground e. Camino Cove campground s. Sunset campground/boat launch	chased him off again
9. 9	40 H Plub by an area of the area of more 2
11.1 46.170 4.11 5.11.11	13. How did the bear react to your response?
g. Gerle Creek campground complex u. Wench Creek campground h.)Ice House campground/ L. Merrich Creek group campground	
boat launch/day use area w. West Point campground/boat launch	
i. Jones Fork campground x. Wolf Creek campground	14. How close did you come to the bear (how many feet)?
i. Junction Reservoir boat launch y. Wolf Creek group campground	· GFT
k. Lone Rock campground z. Yellowjacket campground/boat launch	
I. Loon Lake campground/boat ramp Other	15. Was human food present?
m. Loon Lake chalet	(a) Food not in bear resistant container d. Food hung in tree
n. Northshore campground	b. Food in bear resistant container e. No food present
	c. Food odor only f. Unknown
7. Number and description of bears (how many, what color, size, adult or cub, sex?):	Berouse we Don't have comtawers
/ - Black	Because we Dont have Comtawers 16. Did the bear eat any human food?
	a. No b. (Yes/what?) watermeln Bread Sashque
8. Did the bear(s) harm anyone?	c. Unknown
a. No b. Yes* (describe)	
a. No b. fes (describe)	17. Did the bear damage property?
9. What were you doing before you saw the bear?	a. No b. Yes (list property and estimate costs) Broke Coolins
9. What were you doing before you saw the bear:	18. Details of bear-human interaction (optional):
5/eeping	16. Details of bear-fluidan interaction (optional).
	· · · · · · · · · · · · · · · · · · ·
10. What was the bear doing when you first saw it?	
EAting our Food	
* If there was a physical encounter with the bear or a bear was harmed in the incident,	
please report to the USFS Ranger and California Department of Fish and Wildlife.	



For office use only: Report collected by:	(USFS/camp host)
Date:	



Bear Management Monitoring Crystal Basin Recreation Area



Use a separate form for each individual incident. For example, if the same bear enters two campsites while people are present, a person from each campsite should report the specifics of their encounter. Give completed forms to campground hosts. If your recreation site has no host, forms should be placed in the appropriate receptacle at the site or dropped off at the Crystal Basin Information Station on Ice House Road between Ice House Reservoir and Union Valley Reservoir. Forms also can be dropped off at the Pacific Ranger Station at 7887 Highway 50, Pollock Pines, CA 95726.

1. Person(s) involved:

4.5	
Name: _	
Address:	
City:	
Zip code	
Country:	

2. Describe yourself:

- a Visitor
- b. Camp host
- c. USFS employee
- d. Contractor
- e. Other

3. Visitor activity:

- a Camping developed campground
- b. Camping undeveloped campsite/wilderness
- c. Day use area
- d. Hiking on maintained trail
- e. Other

4. Group size: (number of people who encountered the bear)

5. Time of encounter: Month: 8 Day: 26 Year: 2018 Time: 3:30 mpm

6. Location of encounter:		11. How did the bear react to you?
a. Airport Flat campground o. Northshor	re RV campground	- run alway with the con gog porries
b. Angel Creek day use area p. Pleasant c	campground	40 140 4 151 4 4 4 4 4 4
5.7 mg	roup campground	12. What did you do then?
Car Zuica Co. C Co.	Point campground	went bach to sleep
	mpground/boat launch	
f. Fashoda campground t. Union Valle		13. How did the bear react to your response?
1. 1 43.1344 55.1193	reek campground	13. How did the bear react to your responses
9. 00.10 0.001	reek group campground	VA
11. 100 1 10000 00.1193.	nt campground/boat launch	
Boat lauriers and are		14. How close did you come to the bear (how many feet)?
1. Solies Folk compg. Tal.	ek campground	5 ft on out Side our Ten?
J. Surrettori Nessi. Ca. 2	ek group campground	JTT. DE OUT SIDE OUT TEN
K. Lorie Mock compgioning	ket campground/boat launch	
I. Loon Lake campground/boat ramp Other		15. Was human food present?
m. Loon Lake chalet		a Food not in bear resistant container d. Food hung in tree
n. Northshore campground		b. Food in bear resistant container e. No food present
	2	c. Food odor only f. Unknown
7. Number and description of bears (how man	ny, what color, size, adult or cub, sex!):	
1 Brown large		16. Did the bear eat any human food?
I Drown large		No b. Yes (what?)
o Dilili I /s) have sevens?		c. Unknown
8. Did the bear(s) harm anyone?		
a. No b. Yes* (describe)		17. Did the bear damage property?
		a. No b. Yes (list property and estimate costs)
9. What were you doing before you saw t	the bear?	
a) anning		18. Details of bear-human interaction (optional):
Steeping		1St ray a might and stamped food on Ally book
		- Camp Mish toe stored for on or
10. What was the bear doing when you fi	irst saw it?	and wight we had coolers at camp,
Knowhing over	the cooled	1015
	The state of the s	NO DEAN DOXES - WOULD DE NICE MANNS.
* If there was a physical encounter with the bea	ar or a bear was narmed in the incident,	
please report to the USFS Ranger and Califor	nia Department of Fish and Wilding.	



For office use only:	
Report collected by:	(USFS/camp host)
Date:	



Bear Management Monitoring Crystal Basin Recreation Area



ip code:	lame:	
Describe yourself: 3. Visitor activity: a. Camping – developed campground b. Camping – undeveloped campsite/wilderness c. Day use area d. Hiking on maintained trail e. Other Group size:	Address:	
2. Describe yourself: 2. Camping – developed campground 3. Camping – developed campground 5. Camping – undeveloped campsite/wilderness 6. Contractor 7. Camping – developed campground 8. Camping – undeveloped campsite/wilderness 6. Camping – undeveloped campsite/wilderness 7. Camping – developed campground 8. Camping – undeveloped campsite/wilderness 9. Camping – undeveloped campsite/wilderness 9. Camping – developed campground 9. Camping – undeveloped campground 9. Camping – undeveloped campsite/wilderness 9.	City:(
2. Describe yourself: a. Wisitor b. Camping – developed campground b. Camping – undeveloped campsite/wilderness c. USFS employee d. Contractor e. Other 4. Group size: 3. Visitor activity: a. Camping – developed campground b. Camping – undeveloped campsite/wilderness c. Day use area d. Hiking on maintained trail e. Other	Zip code:(
a. Camping – developed campground b. Camping – undeveloped campsite/wilderness c. USFS employee d. Contractor e. Other 4. Group size: a. Camping – developed campground b. Camping – undeveloped campsite/wilderness c. Day use area d. Hiking on maintained trail e. Other	Country:	
a. Camping – developed campground b. Camp host c. USFS employee d. Contractor a. Camping – developed campground b. Camping – undeveloped campsite/wilderness c. Day use area d. Hiking on maintained trail		
b. Camping – undeveloped campsite/wilderness c. USFS employee d. Contractor e. Other 4. Group size: b. Camping – undeveloped campsite/wilderness c. Day use area d. Hiking on maintained trail e. Other	2. Describe yourself:	3. Visitor activity:
b. Camping – undeveloped campsite/wilderness c. USFS employee d. Contractor d. Hiking on maintained trail e. Other e. Other 4. Group size:	Wisitor	a. Camping – developed campground
d. Hiking on maintained trail e. Other e. Other		
e. Other e. Other	1 -	· · · · · · · · · · · · · · · · · · ·
4. Group size: 2		
· id	. Other	e. Other
· id	2	
	. Group size: 📥	

s. Airport Flat compground b. Angel Crack day use irree Granels Cover empround d. Big Silver group campagnound e. Carnino Cover empround f. Frankock campground	6. Location of encounter:	11. How did the bear react to you?
	a. Airport Flat campground b. Angel Creek day use area c. Bzalea Cove campground d. Big Silver group campground e. Camino Cove campground f. Fashoda campground g. Gerle Creek campground c. Jones Fork campground boat launch/day use area i. Jones Fork campground j. Junction Reservoir boat launch k. Lone Rock campground c. Northshore RV campground c. Bzalea Cove campground g. Red Fir group campground r. Strawberry Point campground s. Sunset campground/boat launch t. Union Valley bike trail u. Wench Creek campground v. Wench Creek group gro	12. What did you do then? 13. How did the bear react to your response? 14. How close did you come to the bear (how many feet)? 15. Was human food present? 16. Did the bear resistant container 17. Did the bear eat any human food? 18. Details of bear-human interaction (optional):



_(USFS/camp host)



Bear Management Monitoring Crystal Basin Recreation Area



Use a separate form for each individual incident. For example, if the same bear enters two campsites while people are present, a person from each campsite should report the specifics of their encounter. Give completed forms to campground hosts. If your recreation site has no host, forms should be placed in the appropriate receptacle at the site or dropped off at the Crystal Basin Information Station on Ice House Road between Ice House Reservoir and Union Valley Reservoir. Forms also can be dropped off at the Pacific Ranger Station at 7887 Highway 50, Pollock Pines, CA 95726.

Person(s) involved:

Name:			
Address:			
City:			
Zip code:			
Country: _	MOR		

2. Describe yourself:

(a. Visitor)

- b. Camp host
- c. USFS employee
- d. Contractor
- e. Other __

3. Visitor activity:

a. Camping – developed campground

- b. Camping undeveloped campsite/wilderness
- c. Day use area
- d. Hiking on maintained trail
- e. Other ____

5. Time of encounter: Month: 8 Day: 24 Year: 18 Time: 3:30 mpm

b. Angel Creek day use areac. Azalea Cove campgroundd. Big Silver group campground	o. Northshore RV campground p. Pleasant campground q. Red Fir group campground r. Strawberry Point campground s. Sunset campground/boat launch	11. How did the bear react to you? DID NOT CARE ABOUT ME 12. What did you do then? YELLED AT HIM, (GET OUT OF HERE)
g. Gerle Creek campground complex	t. Union Valley bike trail u. Wench Creek campground	13. How did the bear react to your response? HE WAIKED AWAY SIOWLY
boat launch/day use area i. Jones Fork campground	v. Wench Creek group campground w. West Point campground/boat launch x. Wolf Creek campground y. Wolf Creek group campground	14. How close did you come to the bear (how many feet)?
k. Lone Rock campground	z. Yellowjacket campground/boat launch Other	3 FT FROM MY TENT, I WAS INSIDE 15. Was human food present? a. Food not in bear resistant container d. Food hung in tree
n. Northshore campground	rs (how many, what color, size, adult or cub, sex?):	b. Food in bear resistant container c. Food odor only Cocked IN f. Unknown BEAR ROX
	300 LBS SEX UNDETERMINED	16. Did the bear eat any human food? a. No b. Yes (what?) c. Unknown
a. No b. Yes* (describe)		17. Did the bear damage property? (a. No) b. Yes (list property and estimate costs)
9. What were you doing before	you saw the bear?	18. Details of bear-human interaction (optional):
10. What was the bear doing w	when you first saw it?	HEDI IT DID NOT SEEM AGRESSIVE
WAIKING THROO	MGH CAMP SITE, ON BEAR BOX	JUST INTERESTED
* If there was a physical encounter was please report to the USFS Ranger	with the bear or a bear was harmed in the incident, and California Department of Fish and Wildlife.	

KEEP ME WILD

(USFS/camp host)



Use a separate form for each individual incident. For example, if the same bear enters two campsites while people are present, a person from each campsite should report the specifics of their encounter. Give completed forms to campground hosts. If your recreation site has no host, forms should be placed in the appropriate receptacle at the site or dropped off at the Crystal Basin Information Station on Ice House Road between Ice House Reservoir and Union Valley Reservoir. Forms also can be dropped off at the Pacific Ranger Station at 7887 Highway 50, Pollock Pines, CA 95726.

1. Person(s) involved: Name: Addres City: __ Zip cod 2. Describe yourself: 3. Visitor activity: Visitor (a) Camping – developed campground b. Camp host b. Camping – undeveloped campsite/wilderness c. USFS employee c. Day use area d. Contractor d. Hiking on maintained trail e. Other e. Other 4. Group size: (number of people who encountered the bear) 5. Time of encounter: Month: 3 Day: 25 Year: 2018 Time: 0615 @/pm

6. Location of encounter:	11. How did the bear react to you?
a. Airport Flat campground b. Angel Creek day use area c. Azalea Cove campground o. Northshore RV campground p. Pleasant campground q. Red Fir group campground	12. What did you do then?
c. Azalea Cove campground q. Red Fir group campground d. Big Silver group campground r. Strawberry Point campground	NOTHING
e. Camino Cove campground s. Sunset campground/boat launch t. Union Valley bike trail u. Wench Creek campground v. Wench Creek group campground	13. How did the bear react to your response? CONTINUED TO RUN TOWARD CAMPLROUND ON 13N26
boat launch/day use area w. West Point campground/boat launch i. Jones Fork campground x. Wolf Creek campground j. Junction Reservoir boat launch y. Wolf Creek group campground	14. How close did you come to the bear (how many feet)?
k. Lone Rock campground z. Yellowjacket campground/boat launch l. Loon Lake campground/boat ramp m. Loon Lake chalet n. Northshore campground	15. Was human food present? a. Food not in bear resistant container d. Food hung in tree b. Food in bear resistant container e. No food present c. Food odor only f. Unknown
7. Number and description of bears (how many, what color, size, adult or cub, sex?): 1 LARGE (LARGE TO CHEST MICH ON MICH FOURS) BROWN OR BLACK	16. Did the bear eat any human food? a. No b. Yes (what?) c. Unknown
8. Did the bear(s) harm anyone? a No b Yes* (describe) NO	
a. 140 b. 163 (december)	17. Did the bear damage property?
9. What were you doing before you saw the bear? I HAD JUST TURNED ON MY CAR STATING IN MY CAR AT WENTWORTH SPRINGS RD/ 13N26	a. No b. Yes (list property and estimate costs) 18. Details of bear-human interaction (optional):
10. What was the bear doing when you first saw it?	
RUNNING AWAY	
* If there was a physical encounter with the bear or a bear was harmed in the incident, please report to the USFS Ranger and California Department of Fish and Wildlife.	



(USFS/camp host)

KEEP ME WILD

BEAR ENCOUNTER FORM

Bear Management Monitoring Crystal Basin Recreation Area



11.//
3. Visitor activity:
3. Visitor activity: (a) Camping – developed campground
b. Camping – undeveloped campsite/wilderness
c. Day use area
d. Hiking on maintained trail
e. Other

6. Location of encounter:	11. How did the bear react to you?
a. Airport Flat campground o. Northshore RV campground	booked at us
b. Angel Creek day use area p. Pleasant campground	
c. Azalea Cove campground q. Red Fir group campground	12. What did you do then?
d. Big Silver group campground r. Strawberry Point campground	oran away with took box contents
e. Camino Cove campground s. Sunset campground/boat launch	// (1000)
f. Fashoda campground t. Union Valley bike trail	13. How did the bear react to your response?
g. Gerle Creek campground complex u. Wench Creek campground	
h. Ice House campground v. Wench Creek group campground	The banged pos ? Jans? yelled . Veighbor threw
boat launch/day use area w. West Point campground/boat launch	rocks at it
i. Jones Fork campground x. Wolf Creek campground	14. How close did you come to the bear (how many feet)?
j. Junction Reservoir boat launch y. Wolf Creek group campground	1907
k. Lone Rock campground z. Yellowjacket campground/boat launch	
I. Loon Lake campground/boat ramp Other	15. Was human food present?
m. Loon Lake chalet	a. Food not in bear resistant container d. Food hung in tree
n. Northshore campground	b. Food in bear resistant container e. No food present
7. Number and description of bears (how many, what color, size, adult or cub, sex?): One large dark brown bear	c. Food odor only f. Unknown burn bothes bear as any human food?
to 2'	a. No b(Yes (What?) Sulam? Corn Chuss
8. Did the bear(s) harm anyone?	c. Unknown Plastic food bin 800
(a. No) b. Yes* (describe)	17 Did the hear damage property?
Ca Ka'u	a. No b. Yes (list property and estimate costs)
9. What were you doing before you saw the bear?	3 300
C . X . V	18. Details of bear-human interaction (optional):
	Thank Crash, got out of tent beingy bear also rapped open pancake
10. What was the bear doing when you first saw it?	126 4 Paus neighbor & I run mix ceved box & bug of outmen
Ripping apart my food bin	40 11
	in bear's direction yelling - Night & first aid Kit.
* If there was a physical encounter with the bear or a bear was harmed in the incident, please report to the USFS Ranger and California Department of Fish and Wildlife.	threw rooks. Bear grabbed what it
please report to the our a natiger and california beparament or rish and wilding.	Allow Lotter Down A.
	could to rin off.



For office use only:	
Report collected by:	(USFS/camp host)
Date:	



3. Visitor activity:
a. Camping – developed campground
b. Camping – undeveloped campsite/wilderness
c. Day use area
d. Hiking on maintained trail e. Other

6. Location of encounter: a. Airport Flat campground b. Angel Creek day use area c. Azalea Cove campground c. Azalea Cove campground o. Northshore RV campground p. Pleasant campground q. Red Fir group campground	11. How did the bear react to you? STARRO AT THE VILLET, STARRO TO APPROPRIED 12. What did you do then?
d. Big Silver group campground r. Strawberry Point campground e. Camino Cove campground s. Sunset campground/boat launch	BAMBED ON POT WITH SPOON
f. Fashoda campground g. Gerle Creek campground complex h. Ice House campground/ t. Union Valley bike trail u. Wench Creek campground v. Wench Creek group campground	13. How did the bear react to your response? SUNULY AFTER FANSAINS FOOD HE LEFT
boat launch/day use area w. West Point campground/boat launch i. Jones Fork campground x. Wolf Creek campground	14. How close did you come to the bear (how many feet)?
j. Junction Reservoir boat launch k. Lone Rock campground l. Loon Lake campground/boat ramp m. Loon Lake chalet y. Wolf Creek group campground z. Yellowjacket campground/boat launch Other Other	15. Was human food present? a. Food not in bear resistant container d. Food hung in tree At the TOW THE POOD TROM THE PENT NEXT TO US WE WENT TO CHECKE
n. Northshore campground	b. Food in bear resistant container e. No food present c. Food odor only f. Unknown
7. Number and description of bears (how many, what color, size, adult or cub, sex?):	LINDPONED FOOD IN LATCHED THE INSIDE TENT.
1 BUACK "HUGE"	16. Did the bear eat any human food? NOTHING HAD BEEN OPENED YET
8. Did the bear(s) harm anyone? a. No b. Yes* (describe)	a. No 6. Yes What?) (HTDS, MARSHMALLOWS, CHIPS WERE IN C. Unknown MAZ N CHELSE WILLOUGH, NICHT WARRES GROCERY BAG, NICHT WARRES GROCERY BAG, NICHT WARRES CHOCKEY BAG, NEXT TO THE
9. What were you doing before you saw the bear?	a. No b. Yes (list property and estimate costs) TENT (CE CHEST 1957) (BITTEN THOUGH)
SERING	18. Details of bear-human interaction (optional):
10. What was the bear doing when you first saw it? EATTH'S TOOD FROM INSTITUTE TENT	MANNY, SECURED CAMP AND ALL
* If there was a physical encounter with the bear or a bear was harmed in the incident, please report to the USFS Ranger and California Department of Fish and Wildlife.	FOOD SELLES, NO FURTHER TOURSHE



For office use only:	
Report collected by:	(USFS/camp host)
Date:	



Bear Management Monitoring Crystal Basin Recreation Area



Use a separate form for each individual incident. For example, if the same bear enters two campsites while people are present, a person from each campsite should report the specifics of their encounter. Give completed forms to campground hosts. If your recreation site has no host, forms should be placed in the appropriate receptacle at the site or dropped off at the Crystal Basin Information Station on Ice House Road between Ice House Reservoir and Union Valley Reservoir. Forms also can be dropped off at the Pacific Ranger Station at 7887 Highway 50, Pollock Pines, CA 95726.

1. Person(s) involved:

Name:	A1:	/)		
Address				
City: 4/				
Zip cod				
Country				

2. Describe yourself:

- a. Visitor
- b. Camp host)
- c. USFS employee
- d. Contractor
- e. Other _

3. Visitor activity:

- a. Camping developed campground
- b. Camping undeveloped campsite/wilderness
- c. Day use area
- d. Hiking on maintained trail
- e. Other _____

4. Group size: 5

(number of people who encountered the bear)

5. Time of encounter: Month: 8 Day: 22 Year: 18 Time: 12:00 and

6. Location of encounter:		11. How did the bear react to you?
a. Airport Flat campground b. Angel Creek day use area c. Azalea Cove campground d. Big Silver group campground e. Camino Cove campground f. Fashoda campground g. Gerle Creek campground complex h. Ice House campground boat launch/day use area i. Jones Fork campground j. Junction Reservoir boat launch k. Lone Rock campground l. Loon Lake campground/boat ramp m. Loon Lake chalet	o. Northshore RV campground p. Pleasant campground q. Red Fir group campground r. Strawberry Point campground s. Sunset campground/boat launch t. Union Valley bike trail u. Wench Creek campground v. Wench Creek group campground w. West Point campground/boat launch x. Wolf Creek campground y. Wolf Creek group campground z. Yellowjacket campground/boat launch Other	12. What did you do then? Hit Pots & Pans Made alot of Noise 13. How did the bear react to your response? Stayed Where he was a stood anhis back feet and headed toward us 14. How close did you come to the bear (how many feet)? About 5-10ft 15. Was human food present?
n. Northshore campground	ars (how many, what color, size, adult or cub, sex?):	 a Food not in bear resistant container d. Food hung in tree b. Food in bear resistant container e. No food present c. Food odor only f. Unknown IN Tent in Tafes
8. Did the bear(s) harm anyono		16. Did the bear eat any human food? a. No (b. Yes (what?) Chips MACA Cheese + Marshmellow & Black Olives - flower. Unknown) 17. Did the bear damage property?
9. What were you doing befor	re you saw the bear?	a. No (b. Yes (list property and estimate costs) Neat Tent of Chest 360.00 18. Details of bear-human interaction (optional):
10. What was the bear doing		
Exting food out of Ic		
* If there was a physical encounter please report to the USFS Range	with the bear or a bear was harmed in the incident, er and California Department of Fish and Wildlife.	



and a second
(USFS/camp host)



Bear Management Monitoring Crystal Basin Recreation Area



Use a separate form for each individual incident. For example, if the same bear enters two campsites while people are present, a person from each campsite should report the specifics of their encounter. Give completed forms to campground hosts. If your recreation site has no host, forms should be placed in the appropriate receptacle at the site or dropped off at the Crystal Basin Information Station on Ice House Road between Ice House Reservoir and Union Valley Reservoir. Forms also can be dropped off at the Pacific Ranger Station at 7887 Highway 50, Pollock Pines, CA 95726.

- 2. Describe yourself:
- a. Visitor
- b. Camp host
- c. USFS employee
- d. Contractor
- e. Other Wistor
- 3. Visitor activity:
- a. Camping developed campground
- b. Camping undeveloped campsite/wilderness
- c. Day use area
- d. Hiking on maintained trail
- e. Other _____

4. Group size: SEVEN

(number of people who encountered the bear)

5. Time of encounter: Month: july Day: _____ Year: 18 Time: 4.00 mypm

6. Location of encounter:	11. How did the bear react to you?
a. Airport Flat campground o. Northshore RV campground	scared ran away
b. Angel Creek day use area c. Azalea Cove campground d. Big Silver group campground r. Strawberry Point campground	12. What did you do then? (lean up the food, And then go in thecom
e. Camino Cove campground f. Fashoda campground g. Gerle Creek campground/ h. Ice House campground/ boat launch/day use area i. Jones Fork campground s. Sunset campground/bike trail u. Wench Creek campground v. Wench Creek group campground w. West Point campground/boat launch x. Wolf Creek campground	13. How did the bear react to your response? Aident COME back 14. How close did you come to the bear (how many feet)?
j. Junction Reservoir boat launch k. Lone Rock campground z. Wolf Creek campground y. Wolf Creek group campground z. Yellowjacket campground/boat launch	<u>1</u> ++
I. Loon Lake campground/boat ramp Other m. Loon Lake chalet n. Northshore campground	15. Was human food present? a. Food not in bear resistant container b. Food in bear resistant container c. Food odor only c. Food odor only d. Food hung in tree e. No food present f. Unknown
7. Number and description of bears (how many, what color, size, adult or cub, sex?): One black bear adult 8. Did the bear(s) harm anyone?	16. Did the bear eat any human food? a. No b. Yes (what?) YES dovitos, bread, peamed butter granola c. Unknown
a. No b. Yes* (describe)	17. Did the bear damage property? a No b. Yes (list property and estimate costs)
Sleeping	18. Details of bear-human interaction (optional): We didn't react with the bear.
10. What was the bear doing when you first saw it? eating peanet butter	
* If there was a physical encounter with the bear or a bear was harmed in the incident, please report to the USFS Ranger and California Department of Fish and Wildlife.	









	office use only:
(USFS/camp host)	ort collected by:
	e:



1. Person(s) involved:

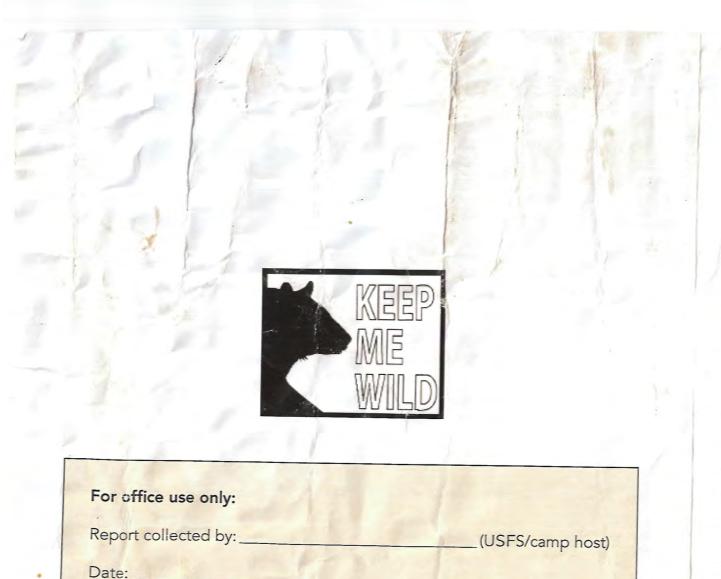
BEAR ENCOUNTER FORM

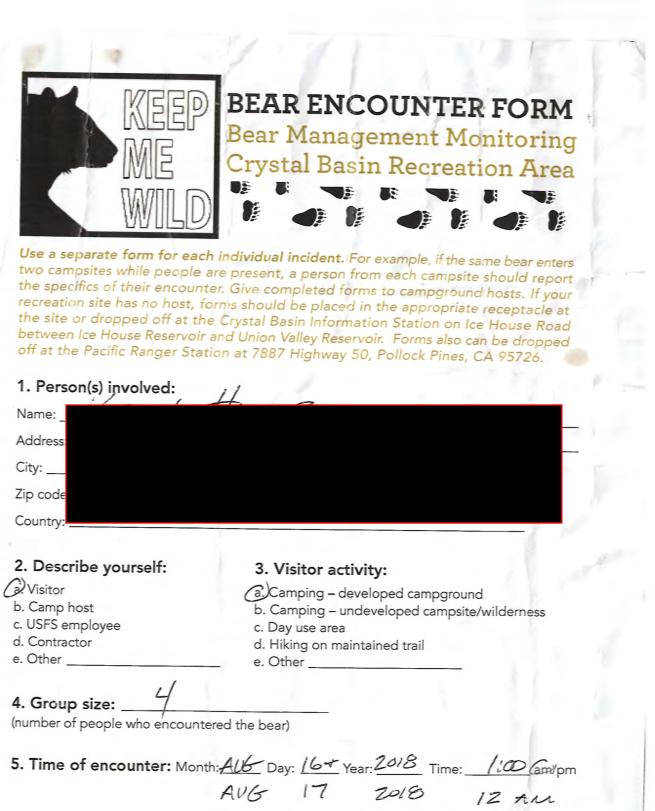
Bear Management Monitoring Crystal Basin Recreation Area



Address	
City: 🗸	
Zip cod	
Country.	
• •	
Describe yourself:	3. Visitor activity:
Visitor	a. Camping – developed campground
o. Camp host	b. Camping – undeveloped campsite/wilderness
: USFS employee I. Contractor	c. Day use area
e. Other	d. Hiking on maintained trail
	e. Other
Group size: 15	
number of people who encounte	ered the bear)
	MA <

6. Location of encounter:		11. How did the bear react to you? Staved down stapped to look at us.
a. Airport Flat campground	o. Northshore RV campground	Havred auron supped to the
b. Angel Creek day use area	p. Pleasant campground	12. What did you do then?
c. Azalea Cove campground	q. Red Fir group campground	ali I Good light + Company of Alim
d. Big Silver group campground	r. Strawberry Point campground	Shinned Flash lights : Screamed at him
e. Camino Cove campground	s. Sunset campground/boat launch	2
f. Fashoda campground	t. Union Valley bike trail	13. How did the bear react to your response?
g. Gerle Creek campground complex	u. Wench Creek campground	Did not appear to be scared - stopped looked
h. Ice House campground/ boat launch/day use area	v. Wench Creek group campground w. West Point campground/boat launch	and eventually walked off - but kept 14. How close did you come to the bear (how many feet)? coming back
i. Jones Fork campground	x. Wolf Creek campground	14. How close did you come to the bear (non many to y
j. Junction Reservoir boat launch	y. Wolf Creek group campground	36 feet
k. Lone Rock campground	z. Yellowjacket campground/boat launch	
I. Loon Lake campground/boat ramp	Other	15. Was human food present?
m. Loon Lake chalet		a. Food not in bear resistant container d. Food hung in tree D. Food in bear resistant container e. No food present
n. Northshore campground		197,000 iii 200,100 iii
	(have many what color size adult or oth sex?):	Food odor only f. Unknown
7. Number and description of be	ears (how many, what color, size, adult or cub, sex?):	, in the second
1 Big Brown a	pprox. 300 lbs	a. No (b) Yes (what?) <u>Came lack at lam broke a window</u> c. Unknown on friends truck Bit into ice chest.
8. Did the bear(s) harm anyon	e?	c. Unknown on friends truck Bit into ice chest.
a No b. Yes* (describe)		a. No 6. Yes (list property and estimate costs) 6. Yes (list property and estimate costs)
9. What were you doing before	re you saw the bear?	
Hanging out by H	re campfire	18. Details of bear-human interaction (optional): friends left at lam for a 5 hour drive
10. What was the bear doing	when you first saw it?	b/c bear kept coming back , they were
rzunning Right	behind us . Through camp	Scared steeping in a tent. Other compers
* If there was a physical encounte please report to the USFS Rang	r with the bear or a bear was harmed in the incident, er and California Department of Fish and Wildlife.	scared skeping in a tent. Other compers not in our group fixed off a warning shot it did not phase the bear.
		's it did not phase the bear.





© SMUD-3577 4/16 Forms Management

6. Location of encounter:	11. How did the bear react to you?	1
a. Airport Flat campground o. Northshore RV campground	Pan	
b. Angel Creek day use area p. Pleasant campground	12. What did you do then?	
c Azalea Cove campground g. Red Fir group campground		
d. Big Silver group campground	MOTHING -	
e. Camino Cove campground s. Sunset campground/boat launch		
f. Fashoda campground t. Union Valley bike trail	13. How did the bear react to your response?	
g. Gene sion		
The rouse camparound		
boat launch/day use area w. West Point campground/boat launch i. Jones Fork campground x. Wolf Creek campground	14. How close did you come to the bear (how many feet)?	A STATE OF THE STA
j. Junction Reservoir boat launch y. Wolf Creek group campground	25-30 FT	
k. Lone Rock campground z. Yellowjacket campground/boat launch		
I. Loon Lake campground/boat ramp Other	15. Was human food present? _ COOLED	
m. Loon Lake chalet	a. Food not in bear resistant container d. Food hung in tree	27/ E ₁
n. Northshore campground	b. Food in bear resistant container e. No food present	
7. Number and description of bears (how many, what color, size, adult or cub, sex?):	c. Food odor only f. Unknown	
7. Number and description of bears (now marry, what color, size, dealers, size, d		
I BEAR EACH NIGHT LIGHT COLOR	16. Did the bear eat any human food?	ere Grande
	c. Unknown	
8. Did the bear(s) harm anyone?	C. CHIKITOWN	
a. No b. Yes* (describe)	17. Did the bear damage property?	
	a. No b. Yes (list property and estimate costs)	
9. What were you doing before you saw the bear?	18. Details of bear-human interaction (optional):	
SLEEDING	18. Details of bear-numan interaction (optional).	
10. What was the bear doing when you first saw it?		
LOOKING AT ME		
* If there was a physical encounter with the bear or a bear was harmed in the incident,		
please report to the USFS Ranger and California Department of Fish and Wildlife.		



Report collected by:	(USFS/camp host)
Date:	

BEAR ENCOUNTER FORM
Bear Management Monitoring
Crystal Basin Recreation Area

1. Person(s) involved: Name:	
Address	
City:	
Zip cod	
Country:	
2. Describe yourself:	3. Visitor activity:
a Visitor(5)	Camping – developed campground
b. Camp host	b. Camping – undeveloped campsite/wilderness
c. USFS employee	c. Day use area
d. Contractor	d. Hiking on maintained trail
e. Other	e. Other
4. Group size: 4 plus	our neighbors
(number of people who encount	ered the bear)
	th: 07 Day: 06 Year: 18 Time: 4 15H am/6m

6. Location of encounter: a. Airport Flat campground o. Northshore RV campground	11. How did the bear react to you? Just stared at up then left
b. Angel Creek day use area p. Pleasant campground	12. What did you do then?
c. Azalea Cove campground q. Red Fir group campground	•
d. Big Silver group campground r. Strawberry Point campground e. Camino Cove campground s. Sunset campground/boat launch	Watched in Fear + excitement + took photos
e. Camino Cove campground s. Sunset campground/boat launch f. Fashoda campground t. Union Valley bike trail	40.11 (1.14)
G)Gerle Creek campground complex u. Wench Creek campground	13. How did the bear react to your response?
h. Ice House campground/ v. Wench Creek group campground	It turned away and walked off
boat launch/day use area w. West Point campground/boat launch	O
i. Jones Fork campground x. Wolf Creek campground	14. How close did you come to the bear (how many feet)?
j. Junction Reservoir boat launch y. Wolf Creek group campground	50'-70' maybe - to close!
k. Lone Rock campground z. Yellowjacket campground/boat launch	JO 10 V (60)
I. Loon Lake campground/boat ramp Other	15. Was human food present?
m. Loon Lake chalet	a. Food not in bear resistant container d. Food hung in tree
n. Northshore campground	(b) Food in bear resistant container (e) No food present – AUPUT AWAY
7. Nowe have and description of hours (how many what color size adult or sub sex?).	c. Food odor only f. Unknown
7. Number and description of bears (how many, what color, size, adult or cub, sex?):	The second secon
1 LG. Brown Bear	16. Did the bear eat any human food?
	(a. No b. Yes (what?)
8. Did the bear(s) harm anyone?	c. Unknown
a. No b. Yes* (describe) NO .	1 <u>7.</u> Did the bear damage property?
	(a. No) b. Yes (list property and estimate costs)
9. What were you doing before you saw the bear?	
Relaxing (JUST SET UP CAMP) - NEIGHBOR CAME	18. Details of bear-human interaction (optional):
OVER AND TOLD (WARNES) US IT WAS COMING OUR WAY 10. What was the bear doing when you first saw it?	It was amazing to see a real wild bear in its habitat
10. What was the bear doing when you first saw it?	
Just walking around (we are in its home)	but scary knowing it could kill us (didn't sleep will
$\ell \ell$	that sight! That bear was buse! It was just
* If there was a physical encounter with the bear or a bear was harmed in the incident,	
please report to the USFS Ranger and California Department of Fish and Wildlife.	that right). That hear was hoge! It was just strolling around & left peacefully. "
To the second of	The state of the s



For office use only:	
Report collected by:	(USFS/camp host)
Date:	



Use a separate form for each individual incident. For example, if the same bear enters two campsites while people are present, a person from each campsite should report the specifics of their encounter. Give completed forms to campground hosts. If your recreation site has no host, forms should be placed in the appropriate receptacle at the site or dropped off at the Crystal Basin Information Station on Ice House Road between Ice House Reservoir and Union Valley Reservoir. Forms also can be dropped off at the Pacific Ranger Station at 7887 Highway 50, Pollock Pines, CA 95726.

1. Person(s) involved: Name: Address City: _ Zip cod 2. Describe yourself: 3. Visitor activity: a. Visitor a. Camping - developed campground b. Camp host b. Camping - undeveloped campsite/wilderness c. USFS employee c. Day use area d. Contractor d. Hiking on maintained trail e. Other 4. Group size: (number of people who encountered the bear)

6. Location of encounter:		11. How did the bear react to you?
a. Airport Flat campground	o. Northshore RV campground	N/K
b. Angel Creek day use area	p. Pleasant campground	
c. Azalea Cove campground	g. Red Fir group campground	12. What did you do then?
d. Big Silver group campground	r. Strawberry Point campground	N/A
e. Camino Cove campground	s. Sunset campground/boat launch	1 1 1 1
f. Fashoda campground	t. Union Valley bike trail	13. How did the bear react to your response?
g. Gerle Creek campground complex	u. Wench Creek campground	Al /A
h. Ice House campground/	v. Wench Creek group campground	/V/H
boat launch/day use area	w. West Point campground/boat launch	
i. Jones Fork campground	x. Wolf Creek campground	14. How close did you come to the bear (how many feet)?
j. Junction Reservoir boat launch	y. Wolf Creek group campground	(2) 20 Et to PAR TOME
k. Lone Rock campground	z. Yellowjacket campground/boat launch	New Zer 10 OUR DETO
I. Loon Lake campground/boat ramp	Other	15. Was human food present?
m. Loon Lake chalet		a. Food not in bear resistant container d. Food hung in tree
n. Northshore campground		b. Food in bear resistant container e. No food present
		c. Food odor only f. Unknown
Number and description of bea	ars (how many, what color, size, adult or cub, sex?):	
1 7		16. Did the bear eat any human food?
		a. No b Yes (what?) Mayo, grapes, and
8. Did the bear(s) harm anyone	?	c. Unknown
A . K		
a. No b. Yes* (describe)		17. Did the bear damage property?
		a. No b. Yes (list property and estimate costs)
What were you doing before	e you saw the bear?	
8 600 101 116		18. Details of bear-human interaction (optional):
7		The book come of ate Lood out
10. What was the bear doing v	when you first saw it?	1 Congression of the state of t
did n't	App it	of our cooler while we slept
march	All V	0
* If there was a physical encounter	with the bear or a bear was harmed in the incident,	
please report to the USFS Ranger	and California Department of Fish and Wildlife.	







(USFS/camp host)

© SMUD-3577 4/16 Forms Management



BEAR ENCOUNTER FORM

Bear Management Monitoring Crystal Basin Recreation Area



1. Person(s) involved:	
Name:	
Addres	
City: 1	
Zip cod	
Country:	
2. Describe yourself:	3. Visitor activity:
(a. Visitor	(a. camping - developed campground Gorle Crack
b. Camp host	b. Camping – undeveloped campsite/wilderness
c. USFS employee	c. Day use area
d. Contractor	d. Hiking on maintained trail
e. Other	e. Other
. 4	
4. Group size: 4	
(number of people who encount	ered the bear)
5. Time of encounter: Mon	th: 7 Day: 6 Year: 8 Time: 4:05 am/pm

6. Location of encounter:		11. How did the bear react to you?
a. Airport Flat campground	o. Northshore RV campground	Continued to move down not afraid
b. Angel Creek day use area	p. Pleasant campground	althorate 2 looshed does were nearby.
c. Azalea Cove campground	q. Red Fir group campground	12. What did you do then?
	r. Strawberry Point campground	Called out to make the bear away.
d. Big Silver group campground	s. Sunset campground/boat launch	- Carried Carried The Cetter Creed,
e. Camino Cove campground	t. Union Valley bike trail	12 LI Liddle have made to very manage?
f. Fashoda campground	u. Wench Creek campground	13. How did the bear react to your response?
g. Gerle Creek campground complex h. Ice House campground/	v. Wench Creek group campground	Stord Its grand before finally moving
	w. West Point campground/boat launch	120 the hill(slow)
boat launch/day use area	x. Wolf Creek campground	14. How close did you come to the bear (how many feet)?
i. Jones Fork campground	y. Wolf Creek group campground	En 75 CL
j. Junction Reservoir boat launch	z. Yellowjacket campground/boat launch	00° TO TI.
k. Lone Rock campground	Other	45 Was human food procent?
I. Loon Lake campground/boat ramp	Other	15. Was human food present? a. Food not in bear resistant container d. Food hung in tree
m. Loon Lake chalet	Y-	
n. Northshore campground		
7 Number and description of be	ars (how many, what color, size, adult or cub, sex?):	c. Food odor only f. Unknown
1 0 1215 2000		
1 Adult deep brown colored (unknown		16. Did the bear eat any human food?
5ex)		(a. No b. Yes (what?)
8. Did the bear(s) harm anyone	e?	c. Unknown
a. No b. Yes* (describe)		17. Did the bear damage property?
		(a. No)b. Yes (list property and estimate costs)
9. What were you doing before	e you saw the bear?	
5. Him a ten	to talking I adott BRDim	18. Details of bear-human interaction (optional):
Jimy one	le juining, radar aug g	
10. What was the bear doing	when you first saw it?	
Walking off +1	he hill toward the campoite	
* If there was a physical encounter with the bear or a bear was harmed in the incident, please report to the USFS Ranger and California Department of Fish and Wildlife.		







(USFS/camp host)



Bear Management Monitoring Crystal Basin Recreation Area



M

Use a separate form for each individual incident. For example, if the same bear enters two campsites while people are present, a person from each campsite should report the specifics of their encounter. Give completed forms to campground hosts. If your recreation site has no host, forms should be placed in the appropriate receptacle at the site or dropped off at the Crystal Basin Information Station on Ice House Road between Ice House Reservoir and Union Valley Reservoir. Forms also can be dropped off at the Pacific Ranger Station at 7887 Highway 50, Pollock Pines, CA 95726.

1. Person(s) involved: Name: Addres City: _ Zip cod Country 2. Describe yourself: 3. Visitor activity: a. Visitor (a. Camping – developed campground b. Camp host b. Camping – undeveloped campsite/wilderness c. USFS employee c. Day use area d. Contractor d. Hiking on maintained trail e. Other e. Other 4. Group size: (number of people who encountered the bear)

6. Location of encounter:		11. How did the bear react to you? (Mon)
	The state of the s	(1) Isalred (W) (Show (a) the thirty of
a. Airport Flat campground	o. Northshore RV campground	2) Saw Cub @ roadside, ran away 12. What did you do then?
b. Angel Creek day use area	p. Pleasant campground	12. What did you do then?
c. Azalea Cove campground	q. Red Fir group campground	
d. Big Silver group campground	r. Strawberry Point campground	cept anny
e. Camino Cove campground	s. Sunset campground/boat launch	
f. Fashoda campground	t. Union Valley bike trail	13. How did the bear react to your response?
g. Gerle Creek campground complex	u. Wench Creek campground	an away
h. Ice House campground/	v. Wench Creek group campground	- (an occord)
boat launch/day use area	w. West Point campground/boat launch	
i. Jones Fork campground	x. Wolf Creek campground	14. How close did you come to the bear (how many feet)?
j. Junction Reservoir boat launch	y. Wolf Creek group campground	mom: 40+ feet cub: 10 tt
k. Lone Rock campground	z. Yellowjacket campground/boat launch	
I. Loon Lake campground/boat ramp	Other Robbs Road	15. Was human food present?
m. Loon Lake chalet		a. Food not in bear resistant container d. Food hung in tree
n. Northshore campground		b. Food in bear resistant container (e. No food present
.,		c. Food odor only f. Unknown
7. Number and description of be	ears (how many, what color, size, adult or cub, sex?): Mom.	
		16. Did the bear eat any human food?
2 adult 1	vion ci) 1 CO D William	
	Lighter parch on	a. No b. Yes (what?) c. Unknown
8. Did the bear(s) harm anyon	e?	C. OTRIOWI
a No b. Yes* (describe)		17. Did the bear damage property?
		a. No b. Yes (list property and estimate costs)
9. What were you doing before	re you saw the bear?	a. Hy S. 165 (list property
		18. Details of bear-human interaction (optional):
all vivol acrows	n from Robbs HVT.	
2		
10. What was the bear doing	when you first saw it?	
mallana us.	the mountain	
* If there was a physical encounter	r with the bear or a bear was harmed in the incident,	
please report to the USFS Range	er and California Department of Fish and Wildlife.	



For office use only:	
Report collected by:	(USFS/camp host)
Date:	



Bear Management Monitoring Crystal Basin Recreation Area



Use a separate form for each individual incident. For example, if the same bear enters two campsites while people are present, a person from each campsite should report the specifics of their encounter. Give completed forms to campground hosts. If your recreation site has no host, forms should be placed in the appropriate receptacle at the site or dropped off at the Crystal Basin Information Station on Ice House Road between Ice House Reservoir and Union Valley Reservoir. Forms also can be dropped off at the Pacific Ranger Station at 7887 Highway 50, Pollock Pines, CA 95726.

1. Person(s) involved:

Name: _			
Address			
City:			
Zip code			
Country:			

2. Describe yourself:

- (a) Visitor
- b. Camp host
- c. USFS employee
- d. Contractor
- e. Other

3. Visitor activity:

- a. Camping developed campground
- b. Camping undeveloped campsite/wilderness
- c. Day use area
- d. Hiking on maintained trail
- e. Other _____

4. Group size: /5
(number of people who encountered the bear)

5. Time of encounter: Month: 7 Day: 9 Year: 18 Time: 12:00 am/pm

6. Location of encounter:	11. How did the bear react to you?
a. Airport Flat campground o. Northshore RV campground b. Angel Creek day use area p. Pleasant campground	12. What did you do then?
c. Azalea Cove campground q. Red Fir group campground r. Strawberry Point campground	Shine fleigh light, Yell, make noise
e. Camino Cove campground s. Sunset campground/boat launch t. Union Valley bike trail	13. How did the bear react to your response?
g. Gerle Creek campground complex u. Wench Creek campground v. Wench Creek group campground	Stopped and hissed at is hewas unp
boat launch/day use area w. West Point campground/boat launch i. Jones Fork campground x. Wolf Creek campground	14. How close did you come to the bear (how many feet)?
j. Junction Reservoir boat launch k. Lone Rock campground y. Wolf Creek group campground z. Yellowjacket campground/boat launch	20-30 feret
I. Loon Lake campground/boat ramp Other m. Loon Lake chalet	15. Was human food present? a. Food not in bear resistant container d. Food hung in tree b. Food in bear resistant container e. No food present
n. Northshore campground	b. Food in bear resistant container e. No food present c. Food odor only f. Unknown
7. Number and description of bears (how many, what color, size, adult or cub, sex?):	16. Did the bear eat any human food?
ONE BEAR, BROWN, DEFINITLY ADULT	a. No b. Yes (what?) (Luges Crallers, Cooleres) c. Unknown
8. Did the bear(s) harm anyone?	
a. No b. Yes* (describe)	a. No b. Yes (list property and estimate costs) ite Chests christ
9. What were you doing before you saw the bear? SITING AROWN CAMP FIRE	40. Dataile of boar human interaction (optional):
	BEAR WAS BALL LATER 15 Deophe with fle
10. What was the bear doing when you first saw it?	Lorg to line on loying to scare view oo
WACKWG THROUGH CAMP	news he would walk a few steps are
* If there was a physical encounter with the bear or a bear was harmed in the incident, please report to the USFS Ranger and California Department of Fish and Wildlife.	Jookat the group and wiss Bear getting braser and worse every
	getting braver and worse every
	Year.



For office use only:	
Report collected by:	(USFS/camp host)
Date:	



Use a separate form for each individual incident. For example, if the same bear enters two campsites while people are present, a person from each campsite should report the specifics of their encounter. Give completed forms to campground hosts. If your recreation site has no host, forms should be placed in the appropriate receptacle at the site or dropped off at the Crystal Basin Information Station on Ice House Road between Ice House Reservoir and Union Valley Reservoir. Forms also can be dropped off at the Pacific Ranger Station at 7887 Highway 50, Pollock Pines, CA 95726.

1. Person(s) involved: Name: Addres City: _ Zip cod 2. Describe yourself: 3. Visitor activity: (a) Visitor (a.) Camping – developed campground b. Camp host b. Camping - undeveloped campsite/wilderness c. USFS employee c. Day use area d. Contractor d. Hiking on maintained trail e. Other (e) Other 5 100 pina 4. Group size: (number of people who encountered the bear) 5. Time of encounter: Month: Day: 10 Year: 2018 Time: 3: 00 am/pm

. Airport Flat campground	o. Northshore RV campground
. Angel Creek day use area	p. Pleasant campground
. Azalea Cove campground	q. Red Fir group campground
I. Big Silver group campground	r. Strawberry Point campground
e. Camino Cove campground	s. Sunset campground/boat launch
. Fashoda campground	t. Union Valley bike trail
g. Gerle Creek campground complex	u. Wench Creek campground
n. Ice House campground/	v. Wench Creek group campground
boat launch/day use area	w. West Point campground/boat launch
. Jones Fork campground	x. Wolf Creek campground
. Junction Reservoir boat launch	y. Wolf Creek group campground
k. Lone Rock campground	z. Yellowjacket campground/boat launch
. Loon Lake campground/boat ramp	Other North Wind
m. Loon Lake chalet	
n. Northshore campground	
7. Number and description of be	ars (how many, what color, size, adult or cub, sex?):
8. Did the bear(s) harm anyon	e?
No b. Yes* (describe)	

* If there was a physical encounter with the bear or a bear was harmed in the incident, please report to the USFS Ranger and California Department of Fish and Wildlife.

10. What was the bear doing when you first saw it?

didn't see us



11. How did the bear react to you?

We were looking at his from R.V

14. How close did you come to the bear (how many feet)?

e. No food present

f. Unknown

13. How did the bear react to your response?

a. Food not in bear resistant container d. Food hung in tree

18. Details of bear-human interaction (optional):

16. Did the bear eat any human food?

17. Did the bear damage property?

(a. No b. Yes (list property and estimate costs)

12. What did you do then?

15. Was human food present?

b. Food in bear resistant container

Food odor only

c. Unknown

a. No b. Yes (what?)



For office use only:	All specific to the second
Report collected by:	(USFS/camp host)
Date:	



Address	
City:	
Zip cod	
Country.	
2. Describe yourself:	3. Visitor activity:
a. Visitor	a. Camping – developed campground
o. Camp host	b. Camping – undeveloped campsite/wilderness
c. USFS employee	c. Day use area
d. Contractor	d. Hiking on maintained trail
e. Other	e. Other
4. Group size:	
number of people who encount	tared the hear)

6. Location of encounter:	*	11. How did the bear react to you?
a. Airport Flat campground	o. Northshore RV campground	ren ency
b. Angel Creek day use area	p. Pleasant campground	
c. Azalea Cove campground	q. Red Fir group campground	12. What did you do then?
d. Big Silver group campground	r. Strawberry Point campground	Clean up and Steep in car
e. Camino Cove campground	s. Sunset campground/boat launch	
f. Fashoda campground	t. Union Valley bike trail	13. How did the bear react to your response?
g. Gerle Creek campground complex	u. Wench Creek campground	Dident Come Back
h. Ice House campground/	v. Wench Creek group campground	1710-18 DOME 170018
boat launch/day use area	w. West Point campground/boat launch	
i. Jones Fork campground	x. Wolf Creek campground	14. How close did you come to the bear (how many feet)?
j. Junction Reservoir boat launch	y. Wolf Creek group campground	5 fact
k. Lone Rock campground	z. Yellowjacket campground/boat launch	
I. Loon Lake campground/boat ramp	Other	15. Was human food present?
m. Loon Lake chalet		a. Food not in bear resistant container d. Food hung in tree
n. Northshore campground		b. Food in bear resistant container e. No food present
7. Number and description of be	ears (how many, what color, size, adult or cub, sex?):	c. Food odor only f. Unknown
one Bear, Black,	med, adult.	a. No b. Yes (what?) Pronut Vatter Brees, Doletas, Chilesan
8. Did the bear(s) harm anyone	e?	c. Unknown granola Bers
a. No b. Yes* (describe)		17. Did the bear damage property?
		a. No b. Yes (list property and estimate costs)
9. What were you doing befor	e you saw the bear?	a. No b. les (list property and estimate costs)
		18. Details of bear-human interaction (optional):
Sleeping		- 1//1
40 11/1	when you first care it?	/ / / / /
10. What was the bear doing		
Esting war	food	
* If there was a physical encounter please report to the USFS Range	with the bear or a bear was harmed in the incident, er and California Department of Fish and Wildlife.	





For office use only:

Report collected by: CHEVELAND COUR AT (USFS/camp host

Date: 4-1-18



BEAR ENCOUNTER FORM

Bear Management Monitoring Crystal Basin Recreation Area



Use a separate form for each individual incident. For example, if the same bear enters two campsites while people are present, a person from each campsite should report the specifics of their encounter. Give completed forms to campground hosts. If your recreation site has no host, forms should be placed in the appropriate receptacle at the site or dropped off at the Crystal Basin Information Station on Ice House Road between Ice House Reservoir and Union Valley Reservoir. Forms also can be dropped off at the Pacific Ranger Station at 7887 Highway 50, Pollock Pines, CA 95726.

1. Person(s) involved:	
Name:	
Addres	
City: _	
Zip cod	
Country.	

2. Describe yourself:

- b. Camp host
- c. USFS employee
- d. Contractor
- e. Other

3. Visitor activity:

a. Camping – developed campground

- b. Camping undeveloped campsite/wilderness
- c. Day use area
- d. Hiking on maintained trail
- e. Other ____

4. Group size: //
(number of people who encountered the bear)

5. Time of encounter: Month: Jue Day: 24 Year: 2018 Time: 10:57 am/pm

6. Location of encounter:		11. How did the bear react to you?
a. Airport Flat campground	o. Northshore RV campground	Got down on all 4's and run tway
b. Angel Creek day use area	p. Pleasant campground	12. What did you do then?
c. Azalea Cove campground	q. Red Fir group campground	
d. Big Silver group campground	r. Strawberry Point campground	we all stood up and turned on lights
e. Camino Cove campground	s. Sunset campground/boat launch	
f. Fashoda campground	t. Union Valley bike trail	13. How did the bear react to your response?
g. Gerle Creek campground complex	u. Wench Creek campground	11 1x 6 0 1 1x a Ha O. H.
h. Ice House campground/	v. Wench Creek group campground	He kept among doon the path
boat launch/day use area	w. West Point campground/boat launch	
i. Jones Fork campground	x. Wolf Creek campground	14. How close did you come to the bear (how many feet)?
j. Junction Reservoir boat launch	y. Wolf Creek group campground	of Fat
k. Lone Rock campground	z. Yellowjacket campground/boat launch	Lo reel
I. Loon Lake campground/boat ramp	Other	15. Was human food present?
m. Loon Lake chalet		a. Food not in bear resistant container d. Food hung in tree
n. Northshore campground		b. Food in bear resistant container e. No food present
n. Northshore campground		c. Food odor only f. Unknown
8. Did the bear(s) harm anyon	ars (how many, what color, size, adult or cub, sex?): Adult Sex M/A e?	16. Did the bear eat any human food? a. No b. Yes (what?) c. Unknown
a. No b. Yes* (describe)		17. Did the bear damage property?
		(a. No) b. Yes (list property and estimate costs)
9. What were you doing before	e you saw the bear?	
_ String around a		18. Details of bear-human interaction (optional):
strug wown c	any the	We heard metal clipking and we turned on a light to see
10. What was the bear doing	when you first saw it?	He Bear as KAN Storm looking in the Jeef No Food or wite
10. What was the bear doing	when you mist survive	the Bear on Markon looking in the Teef. No Food or wite
Standing on 2 less	looking in my Unites Jeep	1 1 1 to a a - Hadra and -law
* If there was a physical encounter	with the bear or a bear was harmed in the incident,	was inside the Jegg. Once we all got up and shown
please report to the USES Range	er and California Department of Fish and Wildlife.	more light on the Bear he got down on All Fours
picase report to the serie in a		
		Additional: his had 3 days out and one of them storted your growling at the Bear. The days never interacted with the Bear.
The state of the s		Allton' like 1.1 2 done out and on of them storked
		requirement the had studys out and one of the Bear, of
		growling at the Bear. The days never interacted with the
A DE		



For office use only:	
Report collected by: Chraven	(USFS/camp host)
Date: 7/9/19	

BEAR ENCOUNTER FORM Crystal Basin Recreation Area

Bear Management Monitoring

 Person(s) involved: 	
Name: _	
Address:	
City:	
Zip code:	
Country:	
2. Describe yourself:	3. Visitor activity:
a. Visitor	a. Camping – developed campground
b. Camp host	 b. Camping – undeveloped campsite/wilderness
c. USFS employee	c. Day use area
d. Contractor	d. Hiking on maintained trail e. Other
e. Other	_ c. Oulci
4. Group size:	

6. Location of encounter:		11. How did the bear react to you?
a. Airport Flat campground	o. Northshore RV campground	aid not core
b. Angel Creek day use area	p. Pleasant campground	
c. Azalea Cove campground	g. Red Fir group campground	12. What did you do then?
d. Big Silver group campground	r. Strawberry Point campground	walted ourse
e. Camino Cove campground	s. Sunset campground/boat launch	8
f. Fashoda campground	t. Union Valley bike trail	13. How did the bear react to your response?
g. Gerle Creek campground complex	u. Wench Creek campground	
h. Ice House campground/	v. Wench Creek group campground	did bot core
boat launch/day use area	w. West Point campground/boat launch	
i. Jones Fork campground	x. Wolf Creek campground	14. How close did you come to the bear (how many feet)?
i. Junction Reservoir boat launch	y. Wolf Creek group campground	70 Ft
k. Lone Rock campground	z. Yellowiacket campground/boat launch	
I. Loon Lake campground/boat ramp	Other Wrights day USC	15. Was human food present?
m. Loon Lake chalet		a. Food not in bear resistant container d. Food hung in tree
n. Northshore campground		b. Food in bear resistant container e. No food present
		c. Food odor only (f. Unknown)
7. Number and description of be	ears (how many, what color, size, adult or cub, sex?):	
Adult Bio	nd tall	16. Did the bear eat any human food?
TICO !		a. No b. Yes (what?)
8. Did the bear(s) harm anyon	e?	c. Unknown
	N	
a. No b. Yes* (describe)	0	17. Did the bear damage property?
	1 - A 2	a. No b. Yes (list property and estimate costs)
9. What were you doing before		
Sho	try the milky way	18. Details of bear-human interaction (optional):
	. 1	
10. What was the bear doing	when you first saw it?	it 1.05 1060
1:53.00	in Day Area	The Mile
- U	with the bear or a bear was harmed in the incident,	
* If there was a physical encounter	er and California Department of Fish and Wildlife.	
piedse report to the our a harige	and a sure and a second	



For office use only:	
Report collected by:	(USFS/camp host)
Date:	

BEAR ENCOUNTER FORM
Bear Management Monitoring
Crystal Basin Recreation Area

Name:	
Address	
City: E	
Zip cod	
Country: V· J 1	
2. Describe yourself:	3. Visitor activity:
a. Visitor	a.Camping – developed campground
b. Camp host	b. Camping – undeveloped campsite/wilderness
c. USFS employee	c. Day use area
d. Contractor	d. Hiking on maintained trail
e. Other	e. Other
4. Group size:	
(number of people who encounted	ered the hear)
number of people who encounte	ered the bear)

. Location of encounter.		
. Airport Flat campground	o. Northshore RV campground	_
. Angel Creek day use area	p. Pleasant campground	
. Azalea Cove campground	q. Red Fir group campground	1
. Big Silver group campground	r. Strawberry Point campground	
. Camino Cove campground	s. Sunset campground/boat launch	-
Fashoda campground	t. Union Valley bike trail	
. Gerle Creek campground complex	u. Wench Creek campground	
. Ice House campground/	Wench Creek group campground	
boat launch/day use area	w. West Point campground/boat launch	
Jones Fork campground	x. Wolf Creek campground	1
Junction Reservoir boat launch	y. Wolf Creek group campground	d A
. Lone Rock campground	z. Yellowjacket campground/boat launch	_
Loon Lake campground/boat ramp	Other	
n. Loon Lake chalet		(a
. Northshore campground		٢
•	Rars (how many, what color, size, adult or cub, sex?): BACK Bear Adult	
<i>'</i>		a
B. Did the bear(s) harm anyon	a <i>:</i>	
. No b. Yes* (describe)		
		(a
P. What were you doing befor	e you saw the bear?	(
Sleeping		
SPEEPINO		
10. What was the bear doing v	when you first saw it?	_
	Socure Personal Metal Box	
()		1
	with the bear or a bear was harmed in the incident, er and California Department of Fish and Wildlife.	

11. How did the bear react to you? NAVED ARMS & Shouted PIDN'T GET
12. What did you do then?
TOOK BIG FREE WOOD Section & throw it
13. How did the bear react to your response?
It Ran Opposite Prechon
14. How close did you come to the bear (how many feet)?
20 7284
 15. Was human food present? a. Food not in bear resistant container b. Food in bear resistant container c. Food odor only d. Food hung in tree e. No food present f. Unknown
a. No (b.) Yes (what?) Small amount of Mayo c. Unknown
17. Did the bear damage property? a. No b. Yes (list property and estimate costs)
18. Details of bear-human interaction (optional): BCAR BEN WON HOT deterned By lond
Yelling. But was FRIGHTEND of FROM
wood Landing Next to it.





For office use only:

Report collected by: MAGGALE + LILA (USFS/camp host)

Date: 13/10



BEAR ENCOUNTER FORM

Bear Management Monitoring Crystal Basin Recreation Area



1. Person(s) involved:	T	
Name:		
Address City:		
Zip code		
Country:		
2. Describe yourself:	3. Visitor activity:	
a. Visitor b. Camp host c. USFS employee d. Contractor e. Other	a. Camping – developed campgrou C. Camping – undeveloped campsi c. Day use area d. Hiking on maintained trail e. Other	
4. Group size: 4 6 9 -	LARGE GROUP ALREADY THEIR CAMPUITE	CLOSE TO
(number of people who encounter	red the bear)	
5. Time of encounter: Month	: 7 Day: 9 Year: 20\8 Time:	1200 and

6. Location of encounter:		11. How did the bear react to you?
a. Airport Flat campground	o. Northshore RV campground	looked At me
b. Angel Creek day use area	p. Pleasant campground	12. What did you do then?
c. Azalea Cove campground	q. Red Fir group campground	
d. Big Silver group campground	r. Strawberry Point campground	Stand inthe water
e. Camino Cove campground	s. Sunset campground/boat launch	
f. Fashoda campground	t. Union Valley bike trail	13. How did the bear react to your response?
g. Gerle Creek campground complex	u. Wench Creek campground	
h. Ice House campground/	v. Wench Creek group campground	Jooked At me
boat launch/day use area	w. West Point campground/boat launch	
i. Jones Fork campground	x. Wolf Creek campground	14. How close did you come to the bear (how many feet)?
j. Junction Reservoir boat launch	y. Wolf Creek group campground	testept
k. Lone Rock campground	z. Yellowjacket campground/boat launch	100.100
I. Loon Lake campground/boat ramp	Other JONES RECKUM RA	15. Was human food present?
m. Loon Lake chalet		a. Food not in bear resistant container d. Food hung in tree
n. Northshore campground		b. Food in bear resistant container e. No food present
		c. Food odor only f. Unknown
7. Number and description of bea	ars (how many, what color, size, adult or cub, sex?):	
1 male Adult		16. Did the bear eat any human food?
. I Time height		a. No b. Yes (what?)
8. Did the bear(s) harm anyone	2	Out I
10 -		c. Unknown - trash
a. No b. Yes* (describe))	17. Did the bear damage property?
		a. No b. Yes (list property and estimate costs)
9. What were you doing before		
walk the cre	ck -	18. Details of bear-human interaction (optional):
		seen & each other
10. What was the bear doing v	when you first saw it?	
Pating		
eating)		



For office use only:

Report collected by: WESTPHAL (USFS/camp host)

Date: 7-1-18



BEAR ENCOUNTER FORM

Bear Management Monitoring Crystal Basin Recreation Area



Use a separate form for each individual incident. For example, if the same bear enters two campsites while people are present, a person from each campsite should report the specifics of their encounter. Give completed forms to campground hosts. If your recreation site has no host, forms should be placed in the appropriate receptacle at the site or dropped off at the Crystal Basin Information Station on Ice House Road between Ice House Reservoir and Union Valley Reservoir. Forms also can be dropped off at the Pacific Ranger Station at 7887 Highway 50, Pollock Pines, CA 95726.

1. Person(s) involved:

Name: _	C1	0.0		
Address:				_
City:	9			
Zip code	÷:			
Country:				

2. Describe yourself:

- a. Visitor
- b. Camp host
- c. USFS employee
- d. Contractor
- e. Other

3. Visitor activity:

- a. Camping developed campground
- b. Camping undeveloped campsite/wilderness
- c. Day use area
- d. Hiking on maintained trail
- e. Other ____

4. Group size: 11 (number of people who encountered the bear)

5. Time of encounter: Month: 6 Day: 21 Year: 2018 Time: 1:30 am/pm

6. Location of encounter:	11. How did the bear react to you?
Airport Flat campground o. Northshore RV campground	Walked off
b. Angel Creek day use area p. Pleasant campground	
c. Azalea Cove campground q. Red Fir group campground	12. What did you do then?
d. Big Silver group campground r. Strawberry Point campground	Told him to schot and made load noises
e. Camino Cove campground s. Sunset campground/boat launch	
f. Fashoda campground t. Union Valley bike trail	13. How did the bear react to your response?
g. Gerle Creek campground complex u. Wench Creek campground	
h. Ice House campground/ v. Wench Creek group campground	He left calmby
boat launch/day use area w. West Point campground/boat launch	
i. Jones Fork campground x. Wolf Creek campground	14. How close did you come to the bear (how many feet)?
j. Junction Reservoir boat launch y. Wolf Creek group campground	10 Feet
k. Lone Rock campground z. Yellowjacket campground/boat launch	10, 4 67.
I. Loon Lake campground/leoat ramp Other	15. Was human food present?
m. Loon Lake chalet	(a.) Food not in bear resistant container d. Food hung in tree
n. Northshore campground	Food in bear resistant container e. No food present
	c. Food odor only
7. Number and description of bears (how many, what color, size, adult or cub, sex?):	
I adjust brown almost as big as	b(W D) 16. Did the bear eat any human food?
T COMO! DIGHT! CO DICHES	a. No (b) Yes (what?) butter and coops
8. Did the bear(s) harm anyone?	c. Unknown
a. No b. Yes* (describe)	17. Did the bear damage property?
	a No b. Yes (list property and estimate costs)
9. What were you doing before you saw the bear?	
Talking around the firepits	18. Details of bear-human interaction (optional):
	It didn't seem aggresive, when it
10. What was the bear doing when you first saw it?	
Stealing beer Com small Ice chest.	got quiet he came to see find left onless
21601110 DEGI LODILI ZUMEX TET CIAZI:	
* If there was a physical encounter with the bear or a bear was harmed in the incident,	
please report to the USFS Ranger and California Department of Fish and Wildlife.	



For office use only:	-27-2
Report collected by: K. HOOTEN	(USFS/camp hos
Date: 01/10/18	->: ,



Bear Management Monitoring Crystal Basin Recreation Area



Use a separate form for each individual incident. For example, if the same bear enters two campsites while people are present, a person from each campsite should report the specifics of their encounter. Give completed forms to campground hosts. If your recreation site has no host, forms should be placed in the appropriate receptacle at the site or dropped off at the Crystal Basin Information Station on Ice House Road between Ice House Reservoir and Union Valley Reservoir. Forms also can be dropped off at the Pacific Ranger Station at 7887 Highway 50, Pollock Pines, CA 95726.

1. Person(s) involved:

Name		
Addr		
City:		
Zip o		
Country.		

2. Describe yourself:

- a. Visitor
- b. Camp host
- c. USFS employee
- d. Contractor
- e. Other

3. Visitor activity:

- a. Camping developed campground
- b. Camping undeveloped campsite/wilderness
- c. Day use area
- e. Other HIKING TRAIL

5. Time of encounter: Month: 01 Day: 13 Year: 2018 Time: 230 am/pm

M

6. Location of encounter:	
a. Airport Flat campground	o. Northshore RV campground
b. Angel Creek day use area	p. Pleasant campground
c. Azalea Cove campground	q. Red Fir group campground
d. Big Silver group campground	r. Strawberry Point campground
e. Camino Cove campground	s. Sunset campground/boat launch
f. Fashoda campground	t. Union Valley bike trail
g. Gerle Creek campground complex	u. Wench Creek campground
h. Ice House campground/	v. Wench Creek group campground
boat launch/day use area	w. West Point campground/boat launch
i. Jones Fork campground	x. Wolf Creek campground
j. Junction Reservoir boat launch	y. Wolf Creek group campground
k. Lone Rock campground	z. Yellowjacket campground/boat launch
I. Loon Lake campground/boat ramp	Other NF36/13N22M - ATENDOF.
m. Loon Lake chalet	
n. Northshore campground	
7. Number and description of bea	ars (how many, what color, size, adult or cub, sex?):
CIT	

9. What were you doing before you saw the bear? 50 YRDS FROM VEHICLE

10. What was the bear doing when you first saw it?

HEARD IT CHARGING BEFORE I SAW IT

^{*} If there was a physical encounter with the bear or a bear was harmed in the incident, please report to the USFS Ranger and California Department of Fish and Wildlife.



a. No b. Yes* (describe)

11.	How	did	the	bear	react	to	vou?
							1

RAN TOWARD	WE	WITHIN	2001	JAROS

12. What did you do then?

HID REHIND ROCKS

13. How did the bear react to your response?

OF DUST A MOMENT, AND THEN RAN OFF IN CLOUD

14. How close did you come to the bear (how many feet)?

~200	JARPS

15. Was human food present?

- a. Food not in bear resistant container d. Food hung in tree
- b. Food in bear resistant container
- e. No food present

c. Food odor only

f. Unknown

16. Did the bear eat any human food?

a. No b. Yes (what?)

c. Unknown

17. Did the bear damage property?

a. No b. Yes (list property and estimate costs)

18. Details of bear-human interaction (optional):

SAME ROUTE WHILE EATING PEEF SERKY. HEAR

BEAR CHARGING FROM BEHIND. TURNED TO SEE WHAT NOISE WAS, ONCE I REALIZED I DUCKED BEHIND, A ROCK WHERE HE COULDN'T SEE ME.
BEAR WAS QUIET, AND THEN RAN
AWAY VERY PAST.



For office use only:	
Report collected by:	(USFS/camp host)
Date:	

© SMUD-3577 4/16 Forms Management



BEAR ENCOUNTER FORM

Bear Management Monitoring Crystal Basin Recreation Area



1. Person(s) involved:	
Name:	
Addres	
City:	
Zip cod	
Country:U.J. ft .	
2. D	0.10.1
2. Describe yourself:	3. Visitor activity:
a. Visitor	a) Camping – developed campground
b. Camp host	b. Camping – undeveloped campsite/wilderness
c. USFS employee	c. Day use area
d. Contractor e. Other	d. Hiking on maintained trail
	e. Other

Location of encounter:		11. How did the bear react to you?
a. Airport Flat campground	o. Northshore RV campground	Just looked at us + then continued cating
b. Angel Creek day use area	p. Pleasant campground	
c. Azalea Cove campground	q. Red Fir group campground	12. What did you do then?
d. Big Silver group campground	r. Strawberry Point campground	Just watched
e. Camino Cove campground	s. Sunset campground/boat launch	
f. Fashoda campground	t. Union Valley bike trail	13. How did the bear react to your response?
Gerle Creek campground complex	u. Wench Creek campground	
h. Ice House campground/	v. Wench Creek group campground	Very passive
boat launch/day use area	w. West Point campground/boat launch	
i. Jones Fork campground	x. Wolf Creek campground	14. How close did you come to the bear (how many feet)?
j. Junction Reservoir boat launch	y. Wolf Creek group campground	Approx 25 feet
k. Lone Rock campground	z. Yellowjacket campground/boat launch	11/11/4 20 7/60
I. Loon Lake campground/boat ramp	Other	15. Was human food present?
m. Loon Lake chalet		(a) Food not in bear resistant container d. Food hung in tree
n. Northshore campground		b. Food in bear resistant container e. No food present
		c. Food odor only f. Unknown
7. Number and description of be	ars (how many, what color, size, adult or cub, sex?):	
1 large lines ave.	brown adult (appeared to be) ??	14 Did the been est any hymen food?
- 1 mge, right gray	proof wall (of partie 11 be)	16. Did the bear eat any human food?
8. Did the bear(s) harm anyone	<u> </u>	a. No (b.)Yes (what?) Chips Crackes Cookes nuts c. Unknown
		C. OTKIOWI
a. No b. Yes* (describe) A, No		17. Did the bear damage property?
		a. No b. Yes (list property and estimate costs) No
9. What were you doing befor	e you saw the bear?	
Walking into our Camp	annul stace	18. Details of bear-human interaction (optional):
		Not mall, and internation
10. What was the bear doing v	when you first saw it?	Not really any interaction
. —	-	# + + + + + + + + + + + + + + + + + + +
Eating the contents of o	. ,	
	with the bear or a bear was harmed in the incident,	
please report to the USFS Range	r and California Department of Fish and Wildlife.	



Report collected by:	(USFS/camp host)
Date:	

BEAR ENCOUNTER FORM
Bear Management Monitoring
Crystal Basin Recreation Area

Use a separate form for each individual incident. For example, if the same bear enters two campsites while people are present, a person from each campsite should report the specifics of their encounter. Give completed forms to campground hosts. If your recreation site has no host, forms should be placed in the appropriate receptacle at the site or dropped off at the Crystal Basin Information Station on Ice House Road between Ice House Reservoir and Union Valley Reservoir. Forms also can be dropped off at the Pacific Ranger Station at 7887 Highway 50, Pollock Pines, CA 95726.

1. Person(s) involved:

2 Visitana di di
3. Visitor activity:
a. Camping – developed campground
b. Camping – undeveloped campsite/wilderness
c. Day use area
d. Hiking on maintained trail
e. Other

5. Time of encounter: Month: _(o Day: _75_ Year: _2012_ Time: _12:45_ amXpm

6. Location of encounter:	
a. Airport Flat campground	o. Northshore RV campground
b. Angel Creek day use area	p. Pleasant campground
c. Azalea Cove campground	q. Red Fir group campground
d. Big Silver group campground	r. Strawberry Point campground
e. Camino Cove campground	s. Sunset campground/boat launch
f. Fashoda campground	t. Union Valley bike trail
g. Gerle Creek campground complex	u. Wench Creek campground
h. Ice House campground/	v. Wench Creek group campground
boat launch/day use area	w. West Point campground/boat launch
i. Jones Fork campground	x. Wolf Creek campground
j. Junction Reservoir boat launch	y. Wolf Creek group campground
k. Lone Rock campground	z. Yellowjacket campground/boat launch
I. Loon Lake campground/boat ramp	Other
m. Loon Lake chalet	
n. Northshore campground	
1 - LAZGE CHOCOLATE &	
(a. No b. Yes* (describe)	
9. What were you doing before	e you saw the bear?
SLEEPING	
10. What was the bear doing v	vhen you first saw it?
SNIFFING MY BBQ	
* If there was a physical encounter	with the bear or a bear was harmed in the incident, and California Department of Fish and Wildlife.

11. How did the bear react to y	ou?	
WHEN I PUT THE FLASH	LIGHT ON HIM F	TE RAN OFF
12. What did you do then?		
WENT DITOR IS SIE	<u> </u>	
13. How did the bear react to y	our response?	
RAN OFF		
14. How close did you come to	-	
•		
15. Was human food present? a. Food not in bear resistant container	d. Food hung in tree	
b. Food in bear resistant container	ū	
c. Food odor only	f. Unknown	
16. Did the bear eat any humar a. No b. Yes (what?) c. Unknown		
17. Did the bear damage property and estimate	•	
18. Details of bear-human inter	action (optional):	





For office use only:	
Report collected by:	(USFS/camp host)
Date:	



(number of people who encountered the bear)

BEAR ENCOUNTER FORM

Bear Management Monitoring Crystal Basin Recreation Area

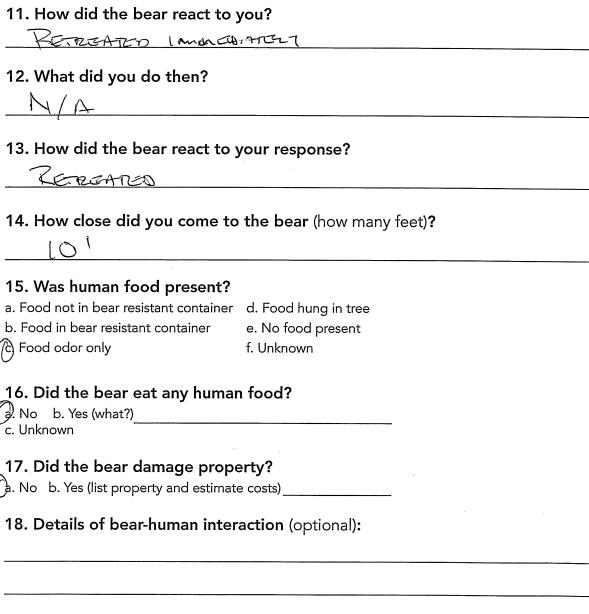


Use a separate form for each individual incident. For example, if the same bear enters two campsites while people are present, a person from each campsite should report the specifics of their encounter. Give completed forms to campground hosts. If your recreation site has no host, forms should be placed in the appropriate receptacle at the site or dropped off at the Crystal Basin Information Station on Ice House Road between Ice House Reservoir and Union Valley Reservoir. Forms also can be dropped off at the Pacific Ranger Station at 7887 Highway 50, Pollock Pines, CA 95726.

1. Person(s) involved:	
Name	
Addre	
City:	
- 7.	
Zip co	
Country:	
· ·	3. Visitor activity:
Country:	(a) Camping – developed campground
Country: 2. Describe yourself: (a) Visitor b. Camp host	<u>-</u>
Country: 2. Describe yourself: (a) Visitor b. Camp host c. USFS employee	 Camping – developed campground Camping – undeveloped campsite/wilderness Day use area
Country: 2. Describe yourself: (a) Visitor b. Camp host	 Camping – developed campground Camping – undeveloped campsite/wilderness

5. Time of encounter: Month: Day: 22 Year: (S) Time: 01:00 And/pm

6. Location of encounter:		11. How did the
a. Airport Flat campground	o. Northshore RV campground	RETRICATI
b. Angel Creek day use area	p. Pleasant campground	and the second
c. Azalea Cove campground	g. Red Fir group campground	12. What did yo
d. Big Silver group campground ((r.Strawberry Point campground	NIA
e. Camino Cove campground	s. Sunset campground/boat launch	
f. Fashoda campground	t. Union Valley bike trail	13. How did the
g. Gerle Creek campground complex	u. Wench Creek campground	
h. Ice House campground/	v. Wench Creek group campground	KERGAT
boat launch/day use area	w. West Point campground/boat launch	
i. Jones Fork campground	x. Wolf Creek campground	14. How close d
j. Junction Reservoir boat launch	y. Wolf Creek group campground	101
k. Lone Rock campground	z. Yellowjacket campground/boat launch	
l. Loon Lake campground/boat ramp	Other	15. Was human
m. Loon Lake chalet		a. Food not in bear
n. Northshore campground		b. Food in bear resis
		Food odor only
· · · · · · · · · · · · · · · · · · ·	ars (how many, what color, size, adult or cub, sex?):	
1- BUARY - 24-3	30" A SMOULDOS	16. Did the bear
		a. No b. Yes (what
8. Did the bear(s) harm anyone	e?	c. Unknown
a.(No b. Yes* (describe)		
a. No b. 165 (deseribe)		17. Did the bear
9. What were you doing before	a you saw the hear?	(💪 No b. Yes (list pr
		40 5 4 61
SLEEDING		18. Details of be
10. What was the bear doing v	vhen you tirst saw it?	
ATTEACKED TO ELLOT	7 COOLER	
* If there was a physical encounter	with the bear or a bear was harmed in the incident,	:
	and California Department of Fish and Wildlife.	







(USFS/camp host)



Bear Management Monitoring Crystal Basin Recreation Area



Use a separate form for each individual incident. For example, if the same bear enters two campsites while people are present, a person from each campsite should report the specifics of their encounter. Give completed forms to campground hosts. If your recreation site has no host, forms should be placed in the appropriate receptacle at the site or dropped off at the Crystal Basin Information Station on Ice House Road between Ice House Reservoir and Union Valley Reservoir. Forms also can be dropped off at the Pacific Ranger Station at 7887 Highway 50, Pollock Pines, CA 95726.

1. Person(s) involved:

Manage			
Name:			
Addres			
City: _			
Zip cod			
Country: _			

2. Describe yourself:

- a. Visitor
- b. Camp host
- c. USFS employee
- d. Contractor
- e. Other

3. Visitor activity:

- (a) Camping developed campground
- b. Camping undeveloped campsite/wilderness
- c. Day use area
- d. Hiking on maintained trail
- e. Other _____

4. Group size:

(number of people who encountered the bear)

5. Time of encounter: Month: 8 Day: 4 Year: 2018 Time: 6.00 am/6m

6. Location of encounter:	
a. Airport Flat campground	o. Northshore RV campground
b. Angel Creek day use area	p. Pleasant campground
c. Azalea Cove campground	q. Red Fir group campground
d. Big Silver group campground	r. Strawberry Point campground
e. Camino Cove campground	s. Sunset campground/boat launch
f. Fashoda campground	t. Union Valley bike trail
g. Gerle Creek campground complex	u. Wench Creek campground
h, Ice House campground/	v. Wench Creek group campground
boat launch/day use area	w. West Point campground/boat launch
i. Jones Fork campground	x. Wolf Creek campground
j. Junction Reservoir boat launch	y. Wolf Creek group campground
k. Lone Rock campground	z. Yellowjacket campground/boat launch
I. Loon Lake campground/boat ramp	Other
m. Loon Lake chalet	
n. Northshore campground	
2 haby Cubs 300 8. Did the bear(s) harm anyone	
a.(No) b. Yes* (describe)	
9. What were you doing before	e you saw the bear?
10. What was the bear doing v	when you first saw it?
Watching	
* If there was a physical encounter please report to the USFS Range	with the bear or a bear was harmed in the incident,

12. What did you do then? Sands porsond for 13. How did the bear react to your response? 14. How close did you come to the bear (how many feet)? ceft 15. Was human food present? (a.) Food not in bear resistant container d. Food hung in tree b. Food in bear resistant container e. No food present c. Food odor only f. Unknown 16. Did the bear eat any human food? a. No b. Yes (what?) bread / Cereal / Morthmallaw/ 17. Did the bear damage property? a. No b. (Yes (list property and estimate costs) by 18. Details of bear-human interaction (optional):

11. How did the bear react to you?

Scored and lost



- "	
Report collected by:	(USFS/camp host
Date:	



Bear Management Monitoring Crystal Basin Recreation Area



Use a separate form for each individual incident. For example, if the same bear enters two campsites while people are present, a person from each campsite should report the specifics of their encounter. Give completed forms to campground hosts. If your recreation site has no host, forms should be placed in the appropriate receptacle at the site or dropped off at the Crystal Basin Information Station on Ice House Road between Ice House Reservoir and Union Valley Reservoir. Forms also can be dropped off at the Pacific Ranger Station at 7887 Highway 50, Pollock Pines, CA 95726.

1. Person(s) involved:	
Name:	
Address	
City:	
Zip code	
Country.	
2. Describe yourself:	3. Visitor activity:
a. Visitor	a. Camping – developed campground
b. Camp host	 b. Camping – undeveloped campsite/wilderness
c. USFS employee	 b. Camping – undeveloped campsite/wilderness c. Day use area
	c. Day use area
c. USFS employee	c. Day use aread. Hiking on maintained trail
c. USFS employee d. Contractor	c. Day use area d. Hiking on maintained trail e. Other

© SMUD-3577 4/16 Forms Management

6. Location of encounter:	
a. Airport Flat campground	o. Northshore RV campground p. Pleasant campground
b. Angel Creek day use area	q. Red Fir group campground
c. Azalea Cove campground	
d. Big Silver group campground	r. Strawberry Point campground
e. Camino Cove campground	s. Sunset campground/boat launch
f. Fashoda campground	t. Union Valley bike trail
g. Gerle Creek campground complex	u. Wench Creek campground
h. Ice House campground/	v. Wench Creek group campground
boat launch/day use area	w. West Point campground/boat launch
i. Jones Fork campground	x. Wolf Creek campground
j. Junction Reservoir boat launch	y. Wolf Creek group campground
k. Lone Rock campground	z. Yellowjacket campground/boat launch
I. Loon Lake campground/boat ramp	Other
m. Loon Lake chalet	
n. Northshore campground	
8. Did the bear(s) harm anyone	
a. No b. Yes* (describe)	
9. What were you doing befor	
	1
10. What was the bear doing v	when you first saw it?
10. What was the bear doing to	to anoss lood locker
	o recoll to a
* If there was a physical encounter	with the bear or a bear was harmed in the incident,







For office use only:	
Report collected by:	(USFS/camp host
Date:	



Bear Management Monitoring Crystal Basin Recreation Area



Use a separate form for each individual incident. For example, if the same bear enters two campsites while people are present, a person from each campsite should report the specifics of their encounter. Give completed forms to campground hosts. If your recreation site has no host, forms should be placed in the appropriate receptacle at the site or dropped off at the Crystal Basin Information Station on Ice House Road between Ice House Reservoir and Union Valley Reservoir. Forms also can be dropped off at the Pacific Ranger Station at 7887 Highway 50, Pollock Pines, CA 95726.

i. Persor	n(s) involve	d:			
Name: _	,	I La har . K	111/2		
Address					
City:					
Zip code					
Country:	1 7				

2. Describe yourself:	3. Visito

- a. Visitor
- b. Camp host
- c. USFS employee
- d. Contractor
- e. Other ___

- 3. Visitor activity:
- a. Camping developed campground
- b. Camping undeveloped campsite/wilderness
- c. Day use area
- d. Hiking on maintained trail
- e. Other

4. Group size: about 5 or 6 (number of people who encountered the bear)

5. Time of encounter: Month: Day: 28 Year: 18 Time: 11 am/pr

6/27

M

6. Location of encounter:		11. How did the bear react to you? 16 world ME HAD EVERY THING STONED
a. Airport Flat campground	o. Northshore RV campground	- White me the
b. Angel Creek day use area	p. Pleasant campground	12. What did you do then?
c. Azalea Cove campground	q. Red Fir group campground	TARKED TO PRUPLE CHASIN BEAR AWAY
d. Big Silver group campground	r. Strawberry Point campground	TIRKED HE FILE
e. Camino Cove campground f. Fashoda campground	s. Sunset campground/boat launch t. Union Valley bike trail	13. How did the bear react to your response?
g. Gerle Creek campground complex		
h. Ice House campground/	v. Wench Creek group campground	THE NEIGH DONS PID THE SUREDMINE
boat launch/day use area i. Jones Fork campground	w. West Point campground/boat launch x. Wolf Creek campground	14. How close did you come to the bear (how many feet)?
j. Junction Reservoir boat launch	y. Wolf Creek group campground	20 FELT FROM MY CAR
k. Lone Rock campground	z. Yellowjacket campground/boat launch	,
I. Loon Lake campground/boat ramp	Other	15. Was human food present?
m. Loon Lake chalet		(a) Food not in bear resistant container d. Food hung in tree
n. Northshore campground		b. Food in bear resistant container e. No food present
		c. Food odor only f. Unknown
Number and description of be	ears (how many, what color, size, adult or cub, sex?):	
Female + cub		16. Did the bear eat any human food?
remale / car		a. No b (Yes (what?) YLS EVERY +HINC
8. Did the bear(s) harm anyon	e?	c. Unknown
a. No b. Yes* (describe)		and the latest the same and the
a. No b. Yes* (describe)		a. No b Yes (list property and estimate costs) 7. Cooler
	was south hoar?	a. No by Yes (list property and estimate costs)
9. What were you doing before		18. Details of bear-human interaction (optional):
SUEPING BUT	noki up	10. Details of Bear-numan interaction (options)
		Humans Shined lights and screamed
10. What was the bear doing	when you first saw it?	
Walker transma	my chap to MET Chapsite From	
+ If there was a physical ancounter	r with the bear or a bear was harmed in the incident, er and California Department of Fish and Wildlife.	





But did not leave. The people put the ice chest inside their truck cab, but the bear did not leave. It was later joined by a second smaller bear. Both bears stayed around and kept eoming back. The people stayed up all night with a fire going in site # 21, which had no food, only tents. The bear (#1) circled the smaller away from the around both much of the much of the line if the site # 24 and will saw the bear (#1) and spoke the people in the site 21+23 in the

For office use only:	
Report collected by:	(USFS/camp host)
Date:	

morning, as they passed up and left as soon as it got light. They said both bears were very aggressive and were not afraid of people.



BEAR ENCOUNTER FORM

Bear Management Monitoring Crystal Basin Recreation Area



3. Visitor activity:
Camping – developed campground
b. Camping – undeveloped campsite/wilderness
c. Day use area d. Hiking on maintained trail
- 0:1
2 site # 23 = 21 = 5
ne bear)

a. Airport Flat campground b. Angel Creek day use area c. Azalea Cove campground d. Big Silver group campground e. Camino Cove campground f. Fashoda campground f. Fashoda campground c. Loon Lake campground o. Northshore RV campground p. Pleasant campground r. Strawberry Point campground r. Strawberry Point campground v. Strawberry Point campground v. Wench Creek campground v. Wench Creek campground v. Wench Creek group campground v. West Point campground v. West Point campground v. West Point campground v. Wolf Creek campground v. Wolf Creek campground v. Wolf Creek group campground v. Wolf Creek campground v. West Point campground v. West Point campground v. West Point campground v. West Point campground/boat launch v. Wolf Creek group campground v. West Point campground/boat launch v. Wolf Creek campground	12. What did you do then? Yelled, Hhrew rocks, made noise, banged pans- 13. How did the bear react to your response? Ile fingly went up the hill, but never left, very far- 14. How close did you come to the bear (how many feet)? 15-20 feet 15. Was human food present? - Yes
m. Loon Lake chalet	a. Food not in bear resistant container d. Food hung in tree I'CE Chest- was
n. Northshore campground	b. Food in bear resistant container e. No food present too brg for bear
7. Number and description of bears (how many, what color, size, adult or cub, sex?):	c. Food odor only f. Unknown box.
2 has a late of the late of th	16. Did the bear eat any human food?
2 bears - I dark brown very large adult 8. Did the bear(s) harm anyone?	a. No b. Yes (what?)
a. No b. Yes* (describe)	17. Did the bear damage property? a. No b. Yes (ist property and estimate costs) ice chest - brand new
9. What were you doing before you saw the bear! Siving in camp	18. Details of bear-human interaction (optional):
9. What were you doing before you saw the bear? Sithing in camp #21, food (ice chest) was in site #23	People (5) were in site #21 and food was in
10. What was the bear doing when you first saw it?	reopie (3) were in site #21 and was in
10. What was the bear doing when you has saw it.	site 23. Ice chest was in the bed of the
Large bear was in the bed of the truck and	truck in #23 as it would not fit in the bear
* If there was a physical encounter with the bear or a bear was harmed in the insident please report to the USFS Ranger and California Department of Fish and Wildlife. Pulled the ice chest out of the back.	box. They heard a noise and saw the bear (#2) in the back of their truck and pulled the
It ripped the lid off and was	rce chest out to the ground, and ripped
It ripped the lid off and was getting into the food.	it open. They yelled and threw rocks and the bear finally went a little ways away ->

6. Location of encounter:

11. How did the bear react to you?

He was not a fraid - continued to get into the user ice chest.



Attachment 3

Bear Encounter Form - Bear Management Monitoring, Crystal Basin Recreation Area - UARP, Eldorado National Forest

2018 Results Summary - Compiled by Ethan Koenigs, SMUD

2018 Results Summary	- Compiled by Ethar	n Koenigs, SMUD									
1. Name	2. Description	3. Visitor Activity	4. Group Size	5. Date/Time of Encounter	6. Location	7. Number / description of bear(s)	8-14 - Description of interaction w/ bear	15. Food Present	16.Consumption by Bear	7. Property Damage	Comments
Tyler H.	Visitor	Camping - developed	11	6/29/2018	Airport Flat	1 adult brown	Bear standing & investigating a vehicle	No	No	No	No food in vehicle; bear ran off when confronted with lights.
Gale A.	Visitor	Camping - Undeveloped	6	6/28/2018	Airport Flat	2 - 1 adult female, 1 cub	Bear eating food at neigbor's camp	Yes - no container	Yes	yes	Bear consumed contents of a cooler - cooler damaged.
Elyse C	Visitor	Camping - undeveloped	11	6/27/2018	Airport Flat	1 large brown adul	bear getting food and beer from ice chest	Yes - no container	Yes	No	Bear had beer and butter; walked off when campers made noise.
Doug R	Visitor	Camping - developed	4	7/9/2019	Airport Flat	1 brown adult	Bear came into camp then came back to eat from cooler	Yes - no container	Yes	Yes	Bear was not detered by many people; broke window on car and got food from cooler; bear repeatedly "hissed" at visitors.
Brandi M	Visitor	Camping -developed	15	7/10/2018	Airport Flat	1 large brown	Bear got into cooler	Yes - no container	Yes	Yes	This report appears to be the same report as Doug R (above). Bear broke friend's window and ate food from their cooler (\$500).
Dawn & Mike B	Visitor	Camping - developed	2	8/25/2018	Azalea Cove	1?	Bear attempting to get into bear-proof container	Yes - in resistant container	No	No	Food was in Ursack tied to table. Bear quickly left when campers yelled.
Noble	Visitor	Camping -developed	3	8/26/2018	Azalea Cove	1 - large adult brow	Bear attempting to get into cooler	Yes - no container	No	No	Bear ran after dog barked
Michael E.	Visitor	Camping - developed	2	6/25/2018	Gerle Creek	1 large brown	bear investigating BBQ	Food odor only	No	No	Bear ran off when light shined on it.
Jeremiah J.	Visitor	Other	1	3/25/2018	Gerle Creek	1 - large, dark	Bear near road	No	No	No	Bear observed from car on Wentworth Springs Road.
Mike and Michelle J	Visitor	Camping - developed	4	7/6/2018	Gerle Creek	1 large brown	Bear walking through camp	Yes - in resistant container	No	INO	Visitor's experience was positive.
Andrea and Mark O	Visitor	Camping - developed	4	7/6/2018	Gerle Creek	1 large brown adul	Bear near camp waiting for food	Yes - in resistant container	no	No	Bear was not detered by yelling.
Rob S.	Visitor	Camping - developed	1	6/28/2018	Gerle Creek	1 large black	Bear trying to get in bear box	Yes - in resistant	Yes	No	Bear ate food from an ice chest.
Kim B.	Visitor	Camping - developed	7	7/9/2018	Gerle Creek	2 - 1 large brown adult, 1 smaller	Bear getting food from ice chest in back of pickup	Yes - no container	Yes	yes	Bears did not leave; unafraid of people; ripped open ice chest; people were frightened and left early.
Mark and Sue W	Visitor	Camping - developed	3	7/8/2018	Gerle Creek	large adult; grey/bro	Bear eating contents of cooler	Yes - no container	Yes	No	Bear not detered; ate contents of cooler - chips, crackers, cookies, nuts.
Siaosi S	Visitor	Camping - developed	5	6/26/2018	Gerle Creek	1	Bear ate food out of cooler	Yes - no container	Yes	No	Bear ate mayonaise, grapes and avocado; visitor did not see it.
Scotty O.	Visitor	Camping - developed	1	8/24/2018	Ice House	1 - brown	Bear investigating camp; tried to get into bear box	Yes - in resistant container	No	7 4 5	Bear ran away when yelled at.
Traci W	Visitor	Camping - developed	5	8/22/2018	Ice House Boat Launch	1 - huge, black	Bear was eating food from inside tent	Yes - no container	Yes	Yes	Bear tore through tent and ripped open food containers/ice chest; tent and cooler damaged.

Jack & Alica P. Host Carriging - devicting of 1 Service Serv												
Taria P. Visitor Cumping - developed 4 8/25/2018 toe House CG 1 fairle brown adult. Boar in cump. Yes - no container Yes yes coordinated and acceptant machine light - the carrie back. Janet C. Visitor Camping - developed 2 8/23/2018 toe House CG 1 targe, dark brown Bear ripped open food bin. Yes - no container Yes yes coordinated and acceptant bear of the carrie back. Janet C. Visitor Camping - developed 2 8/23/2018 toe House CG 1 targe, dark brown Bear ripped open food bin. Yes - no container Yes No destroyed bin; nor of structure of the carrie back. Dela A. Host: Camping - developed 2 8/14/2018 toe House CG 1 targe, dark brown Bear ripped open food bin. Yes - no container Yes. No destroyed bin; nor of structure of the carrie back. Richard S. Visitor Camping - Undeveloped large 7/13/2018 Jones Rechum 1 saluit male bear was eating Unknown Unknown No Machine and the choses better than the bear was eating. Wyest W. Visitor Camping - developed 7 7/18/2018 Northshore 1 saluit black Bear rate food from camp Unknown Was No Bear rate food was carried and acceptant bear was already of them camp. The contrainer Yes No Bear rate food from camp Unknown Was No Bear rate food from camp Vest - no container Yes No Bear rate food from camp Unknown Was No Bear rate food from camp Vest - no container Yes No Bear rate food from camp Vest - no container Yes No Bear rate food from camp Vest - no container Yes No Bear rate food from camp Vest - no container Yes No Bear rate food from camp Vest - no container Yes No Bear rate food from camp Vest - no container Yes No Bear rate food from camp Vest - no container Yes No Bear rate food from camp Vest - no container Yes No Bear rate food from camp Vest - no container Yes No Bear rate food from camp Vest - no container Yes No Bear rate of the treat of the camp of the rate of the camp of the vest of the camp of the rate of the camp of the vest of the camp	Jack & Alice P.	Host	Camping - developed	5	8/22/2018		1 - large, black	Bear eating food from cooler	Yes - no container	Yes	yes	aggressive; stood when confronted and walked
Tran P. Visitor Camping - developed 4 8/2018 to House CG 1 dails travers adult Boar in camp Yes - no container Yes yes colors, ran when campes the colors, camping - developed 3 8/16/2018 to House CG 1 large, can't brown Bear risped open food bin Yes - no container Yes yes colors, ran when campes back. Janet C. Visitor Camping - developed 2 8/20/2018 to House CG 1 large, can't brown Bear risped open food bin Yes - no container Yes Yes Bear additional and accompany the colors, ran when campes back. Della A. Host Camping - developed 2 8/16/2018 to House CG 1 large, can't brown Bear risped open food bin Yes - no container Yes No destroyed bin; nor of structure of the color from company the color from the risped open food bin Yes - no container Yes No destroyed bin; nor of structure of the color from company the risped open food bin Yes - no container Yes No destroyed bin; nor of structure of the color from company the risped open food bin Yes - no container Yes No destroyed bin; nor of structure of the color from company the risped open food from company the risped food from company the risped open food from company the risped food from company the	Kevin H	Visitor	Camping - developed	4	8/16/2018	Ice House CG	1 - light colored	Bear in camp	Yes - no container	No	No	Bear ran off.
Natalla K. Visitor Camping - developed 3 8/14/2018 Ice House CG 1 - black Bear eating food in camp Yes - no container Yes yes colors: rate back. Janel C. Visitor Camping - developed 2 8/23/2018 Ice House CG 1 - black Bear eating food in camp Yes - no container Yes Yes - no container Yes observed birth that came back. Delia A. Host Camping - developed 2 8/14/2018 Ice House CG 1 - young, black Bear eating food from table Yes - no container Yes No cheese lift on table; rate of the floor when controlled in the chose lift on table; rate of the floor when				4			•	·				Bear ate bread, cereal and marshmallows; damaged
Jamet C. Visitor Camping - developed 2 87.39.018 Ica House CG 1 large, dark brown Bear repeat open food bin Yes - no container Yes Yes destroyed bin; ran off with food when confronted. Bear are sour cream and off when confronted. Bear are sour cream and off when confronted in the part of the part o	Natalia K.	Visitor	Camping - developed	3	8/14/2018	Ice House CG	1 - black	Bear eating food in camp	Yes - no container	Yes	yes	bread and sausage; broke coolers; ran when campers shined light -
Della A. Host Camping - developed 2 8/14/2018 loe House CG 1 - young, black Bear eating food from table Yes - no container Yes No cheese left on table: ran off when confronted. Richard S Visitor Camping - Undeveloped large 7/13/2018 Jones Reckum 1 adult male bear was eating Unknown Unknown No May have been treas after. Unclear from report when food was safer. Unclear from report when food was safer. Unknown Yes No at a variety of items and was scared off by campers. Ryder Visitor Camping - developed 7 7/14/2018 northshore 1 adult, black Bear are food from camp Yes - no container Yes No properly stored, was scared and by campers. Bear after food from camp Yes - no container Yes No properly stored, was scared and was scared and by campers. Bear after food from camp Yes - no container Yes No properly stored, was properly stored and was scared and was sca	Janet C.	Visitor	Camping - developed	2	8/23/2018	Ice House CG	1 large, dark browr	n Bear ripped open food bin	Yes - no container	Yes	Yes	Bear ate salami and chips; destroyed bin; ran off with food when confronted.
Wyatt W. Visitor Camping - developed 7 7/14/2018 Northshore 1 adult, black Bear ate food from camp Unknown Yes No ate a vasiety of blanks and vasiety of blanks and vasiety of blanks and vasiety of blanks and a vasiety of blanks and vasiety of b	Della A.	Host	Camping - developed	2	8/14/2018	Ice House CG	1 - young, black	Bear eating food from table	Yes - no container	Yes	No	cheese left on table; ran off when confronted.
Wyalt W. Visitor Camping - developed 7 7/18/2018 Northshore 1 adult, black Bear ate food from camp Unknown Yes No ata e avariety of tems and was scared off by campeng. Ryder Visitor Camping - developed 7 7/14/2018 northshore 1 adult black Bear ate food from camp Yes - no container Yes No properly stored, was scared way by campeng. Unknown Visitor Camping - developed 2 7/19/2018 Northwind 1 Bear investigating garbage Unknown Unknown No Bear observed from RV. Bear charged individual then ran away Yes - no container No No bright 1/13/2018 other 1 Bear charged individual then ran away Saja C Visitor Camping - developed 2 7/19/2018 Robbs Peak Road 2 - mother and cub Viewed while driving down road Alidy T. Visitor Camping - developed 3 8/22/2018 Robbs Peak Road 2 - mother and cub Viewed while driving down road Lisa H Visitor Camping - developed 1 6/28/2018 Wench Creek 1 Adult, dark brown Bear returned later to get Yes - no container Yes No and ran off after wood was thrown toward it was not properly stored, was scared away by campens. Bear ate food from camp Unknown Unknown Unknown No Bear ate food from camp Yes - no container No No Bear and for the food was the food of the	Richard S	Visitor	Camping - Undeveloped	large	7/13/2018	Jones Reckum	1 adult male	bear was eating	Unknown	Unknown	No	-
Ryder Visitor Camping - developed 7 7/14/2018 northshore 1 adult black Bear ate food from camp Yes - no container Yes No properly stored; was scared away by campers. Unknown Visitor Camping - developed 2 7/19/2018 Northwind 1 Bear investigating garbage Unknown Unknown No Bear came up behind with 207 45% like hid behind rock then bear ran away. Mark K Visitor Hiking Cross Country 1 1/13/2018 other 1 Bear charged individual then ran away. Saja C Visitor Camping - developed 2 7/9/2018 Robbs Peak Road Road Strawberry Point	Wyatt W.	Visitor	Camping - developed	7	7/18/2018	Northshore	1 adult, black	Bear ate food from camp	Unknown	Yes	No	ate a variety of items and was scared off by
Mark K Visitor Hiking Cross Country 1 1/13/2018 other 1 Bear charged individual then ran away 7es - no container No No with obehind rock then bear ran off. Saja C Visitor Camping - developed 2 7/9/2018 Robbs Peak Road 2 - mother and cub road no no No Bear ran off. Alidy T. Visitor Camping - developed 3 8/22/2018 Strawberry Point 1 - black Bear investigating camp Food odor only No No noticed people and rental box Pess No and ran off after wood was and ran off after wood was thrown toward it. Stella & Billy F. Visitor Camping - developed 7 8/15/2019 Wolf Creek 1 - brown Bear returned later to get returned and tore through screen tent (\$200 and to sea returned and tore through screen tent (\$200 and to sea returned and tore through screen tent (\$200 and to sea returned and tore through screen tent (\$200 and to sea returned and tore through screen tent (\$200 and to sea returned and tore through screen tent (\$200 and to sea returned and tore through screen tent (\$200 and to sea returned and tore through screen tent (\$200 and to sea returned and tore through screen tent (\$200 and to sea returned and tore through screen tent (\$200 and to sea returned and tore through screen tent (\$200 and to sea returned and tore through screen tent (\$200 and to sea returned to sea returned and tore through screen tent (\$200 and to sea returned to sea returned to sea returned and tore through screen tent (\$200 and to sea returned to sea returned to sea returned to sea returned and tore through screen tent (\$200 and to sea returned t	Ryder	Visitor	Camping - developed	7	7/14/2018	northshore	1 adult black	Bear ate food from camp	Yes - no container	Yes	No	Bear ate food that was not properly stored; was scared away by campers.
Mark K Visitor Hiking Cross Country 1 1/13/2018 other 1 Bear charged individual then ran away Saja C Visitor Camping - developed 2 7/9/2018 Robbs Peak Road 2 - mother and cub road no no no No Bear ran off. Alidy T. Visitor Camping - developed 3 8/22/2018 Strawberry Point 1 - black Bear investigating camp Food odor only No No noticed people and ran off after wood was thrown toward in the ran away Stella & Billy F. Visitor Camping - developed 7 8/15/2019 Wolf Creek 1 - brown Bear returned later to get returned and tore through screen tent (\$200 and re	Unknown	Visitor	Camping - developed	2	7/19/2018	Northwind	1	Bear investigating garbage	Unknown	Unknown	No	Bear observed from RV.
Alidy T. Visitor Camping - developed 3 8/22/2018 Strawberry Point 1 - black Bear investigating camp Food odor only No No Bear retreated when it noticed people. Bear trying to open personal metal box Bear trying to open personal metal box Stella & Billy F. Visitor Camping - developed 7 8/15/2019 Wolf Creek 1 - brown Bear returned later to get food Wrights Lake 1 large adult, blood Bear direction in day use area large and atte a variety of food. Bear and ff. Bear trying to open personal metal box Yes - no container Yes No and ran off after wood was thrown toward it. Bear ate trash that was hung on tree/ next night bear returned and tore food Developed 1	Mark K			1			1	Bear charged individual then	Yes - no container		No	within 200 Yds; hiker hid behind rock then bear ran
Alidy 1. Visitor Camping - developed 3 8/22/2018 Point 1 - black Bear investigating camp Food odor only No No noticed people. Lisa H Visitor Camping - developed 1 6/28/2018 Wench Creek 1 Adult, dark brown metal box Bear trying to open personal metal box Yes - no container Yes No and ran off after wood was thrown toward it. Bear at trash that was hung on tree/ next night bear returned later to get Yes - no container Yes Yes hung on tree/ next night bear returned and tore through screen tentrogy and at a a variety of food. Joseph M. Visitor Camping - developed 2 7/8/2018 Wights Lake 1 large adult - blood Bear digring in day use area Linknown Linknown No No noticed people. Bear at trying to open personal metal box Yes - no container Yes Yes hung on tree/ next night bear returned and tore through screen tentrogy of food. Bear at trash that was hung on tree/ next night bear returned later to get Yes - no container Yes Yes Bear ignored visitors;	Saja C	Visitor	Camping - developed	2	7/9/2018		2 - mother and cub		no	no	No	Bear ran off.
Lisa H Visitor Camping - developed 1 6/28/2018 Wench Creek 1 Adult, dark brown metal box Stella & Billy F. Visitor Camping - developed 7 8/15/2019 Wolf Creek 1 - brown Bear returned later to get Yes - no container Yes No and ran off after wood was thrown toward it. Bear observed near camp/ Bear returned later to get Yes - no container Yes Yes Bear ate trash that was hung on tree/ next night bear returned and tore through screen tent (\$200 and ate a variety of food. Idea M. Visitor Camping - developed 2 7/8/2018 Wrights Lake 1 large adult - blood Bear digging in day use area Unknown Unknown No Bear ignored visitors;	Alidy T.	Visitor	Camping - developed	3	8/22/2018	_	1 - black	Bear investigating camp	Food odor only	No	No	
Stella & Billy F. Visitor Camping - developed 7 8/15/2019 Wolf Creek 1 - brown Bear returned later to get Yes - no container Yes Yes hung on tree/ next night bear returned and tore through screen tent (\$200 and ate a variety of food. Joey M. Visitor Camping - developed 2 7/8/2018 Wrights Lake 1 large adult - blood Bear digging in day use area. Unknown Unknown No. Bear observed near camp/ bear returned later to get Yes - no container Yes Yes hung on tree/ next night bear returned and tore through screen tent (\$200 and ate a variety of food. Joey M. Visitor Camping - developed 2 7/8/2018 Wrights Lake 1 large adult - blood Bear digging in day use area. Unknown Unknown No.	Lisa H	Visitor	Camping - developed	1	6/28/2018	Wench Creek	1 Adult, dark browr		Yes - no container	Yes	No	Bear ate some mayonaise and ran off after wood was thrown toward it.
loev M. Visitor Camping - developed 2 7/8/2018 Wrights Lake 1 large adult - blond Bear digging in day use area Unknown Unknown No.	Stella & Billy F.	Visitor	Camping - developed	7	8/15/2019	Wolf Creek	1 - brown	Bear returned later to get	Yes - no container	Yes	Yes	hung on tree/ next night bear returned and tore through screen tent (\$200)
	Joey M.	Visitor	Camping - developed	2	7/8/2018	Wrights Lake	1 large adult - blond	d Bear digging in day use area	Unknown	Unknown	No	Bear ignored visitors;