Bear-Human Interaction Monitoring Report

Sacramento Municipal Utility District

Hydro License Implementation • June 2018
Upper American River Project
FERC Project No. 2101





i



TABLE OF CONTENTS

.0 INTRODUCTION AND BACKGROUND3
.0 MONITORING PLAN OBJECTIVES3
.0 STUDY AREA AND SAMPLING LOCATIONS4
.0 METHODS5
.0 RESULTS AND DISCUSSION6
.0 UPCOMING SURVEY PLANS8
.0 LITERATURE CITED8
IST OF TABLES able 1. Sites associated with the UARP bear-human interaction monitoring program4
IST OF FIGURES
igure 1. Bear Monitoring Study Area Overview6
IST OF Attachments
ttachment 1 Data Form



Acronyms and Abbreviations

Acronym	Definition
CDFW	California Department of Fish and Wildlife
FERC	Federal Energy Regulatory Commission
GPS	Global Positioning System
SMUD	Sacramento Municipal Utility District
SWRCB	State Water Resources Control Board
UARP	Upper American River Project
USDA	U.S. Department of Agriculture
USFS	U.S. Forest Service
USFWS	U.S. Fish and Wildlife Service



1.0 INTRODUCTION AND BACKGROUND

This Bear-Human Interaction Monitoring Report addresses monitoring set forth in Condition Number 31 of Appendix B (USDA Forest Service section 4(e) conditions of the new license issuance order (Federal Energy Regulatory Commission [FERC] 2014) for the Upper American River Project (UARP; FERC Project 2101), owned and operated by the Sacramento Municipal Utility District (SMUD).

The UARP lies within El Dorado and Sacramento counties, primarily within lands of the Eldorado National Forest. The UARP consists of three major storage reservoirs: Loon Lake, Union Valley, and Ice House (with a combined capacity of approximately 379,000 acre-feet), eight smaller regulating or diversion reservoirs, and eight powerhouses. The UARP also includes recreation facilities containing over 700 campsites, five boat ramps, hiking paths, and bicycle trails at the reservoirs.

In consultation with stakeholders and the resource agencies, SMUD developed a plan to monitor bear-human interactions (SMUD 2015). The monitoring described by this plan will be used to determine if the measures (primarily installation of bear-proof food and trash receptacles and public education) implemented by the resources agencies are successful in decreasing the number of bear incidents in the UARP. Additionally, the monitoring will help inform resource managers where there are still problems that may need to be addressed with additional bear management measures. Results of bear-human interaction monitoring conducted during the recreation season of 2017 are provided in this report.

2.0 MONITORING PLAN OBJECTIVES

The primary objectives and rationale for the bear management monitoring program, as described in Condition No. 31 – Monitoring Program of the USFS' 4(e) conditions, are:

Monitor effectiveness of measures related to bear management using a method acceptable to FS, FWS, and CDFG.

This monitoring will help determine if bear management measures used to keep bear populations away from recreation sites within the UARP are effective. As described in Settlement Agreement Article 1-6.10;

If, over a 5-year period, monitoring indicates that the number of bear/human interaction incidents does not decline or decrease in severity, the licensee shall work with FS, FWS, and CDFG to identify and implement additional measures necessary to reduce such problems.

Additionally, the results of this monitoring may be useful to SMUD and the USFS when planning and prioritizing locations to install bear-proof food lockers.

June 2018 3



3.0 STUDY AREA AND SAMPLING LOCATIONS

As was done in 2017, monitoring was carried out at developed, UARP-related recreation facilities within the Project area (Figure 1 and Table 1). This included both day-use and overnight facilities; hosted and unhosted.

Table 1. Sites associated with the UARP bear-human interaction monitoring program

Facility	Existing Lockers/ Trash	Hosted Site	Monitored	Comment
Northshore RV CG	N	N	Y	Monitoring form box installed
Loon Lake Family CG; Boat Launch RV CG; Equestrian CG; Group CG; and Equestrian Group CG	Y	Y	Y	Host administering multiple LL facilities was responsible for collecting forms
Red Fir CG	N	N	Y	Monitoring form box installed
Pleasant Boat In CG	N	N	N	Monitoring Box not deployed here
Airport Flat CG	Y	N	Y	Monitoring form box installed
Gerle Creek CG	Y	Y	Y	
Sunset Family CG	N	Y	Y	
Fashoda CG	Y	Y	Y	
West Point CG	N	N	Y	Monitoring form box installed
Yellowjacket CG	N	Y	Y	
Wench Family and Group CG	N	Y	Y	
Wolf Creek Family and Group CG	Y	Y	Y	
Azalea Cove CG	N	N	Y	Monitoring form box installed
Big Silver Group CG	N	N	Y	Monitoring form box installed
Camino Cove CG	N	N	Y	Monitoring form box installed
Jones Fork CG	Y	N	Y	Monitoring form box installed
Lone Rock CG	Y	N	Y	Monitoring form box installed
Ice House Family CG	N	Y	Y	
Northwind CG	N	N	Y	Monitoring form



				box installed
Strawberry Point CG	N	N	Y	Monitoring form box installed
Angel Creek	N	N	Y	Monitoring form box installed
Gerle Creek	N	Y	Y	Host supplied with forms
Ice House	N	Y	Y	Host supplied with forms
Fashoda	N	Y	Y	Host supplied with forms
Jones Fork	N	N	Y	Monitoring form box installed at CG
Big Silver	N	N	Y	Monitoring form box installed at CG
Wench Creek	Y	Y	Y	CG Host supplied with forms
Loon Lake – Desolation Wilderness	N	N	Y	Monitoring form box installed at TH

4.0 METHODS

At the close of the 2016 recreation season, USFS staff removed most of the bearmonitoring form boxes that were installed earlier that season in order to protect them from the weather. Prior to the start of the 2017 recreation season (Memorial Day weekend) SMUD and the USFS coordinated the redeployment of the boxes and forms at unhosted sites (See Attachment 1 for sample form). Signs were also provided to the USFS in 2016 for installation at the monitoring sites (see Attachment 2). On May 10, 2017 the USFS hosted a recreation season kickoff meeting with its recreation concessionaire American Land and Leisure (AL&L). At this meeting, SMUD staff discussed the bear monitoring program and asked for the help of AL&L staff at hosted campgrounds to distribute forms and collect information from campers. In addition, California Department of Fish and Wildlife (CDFW) staff attended the meeting and discussed bear awareness and urged USFS and AL&L staff to continue to educate recreationists on bear safety and enforce food storage rules. CDFW also supplied a number of "Keep Me Wild" posters to put up at the campgrounds and SMUD supplied more monitoring forms to AL&L. SMUD also hosted a meeting with the USFS and CDFW on May 18, 2017 to discuss strategies for educating the public. At that meeting the CDFW distributed additional posters and brochures to SMUD and the USFS.

SMUD staff made several follow-up visits to a subset of the locations to check-in with camp hosts to see if more forms were needed and whether bears encounters were being recorded. A sample of unhosted sites was also checked for forms. The sites that

Sacramento Municipal Utility District Upper American River Project FERC Project No. 2101



were checked all had forms but only two completed forms were collected from the boxes. Following the conclusion of the recreation season in early October, SMUD contacted the USFS to ask for assistance in collecting the completed forms from camp hosts and unhosted sites. The completed forms were collected by USFS staff and provided to SMUD. SMUD was not able to interview campground hosts as was recommended in the 2016 report. The results of monitoring are presented below in Section 5.

5.0 RESULTS AND DISCUSSION

SMUD received 43 completed forms from the USFS for the 2017 recreation season (Attachment 3), the results of which are summarized in a table located in Attachment 4. The forms came from 13 different sites. Two of the reported incidents came from sites not associated with the Project (Wrights Lake and Gerle Tract cabins). There were 24 reported incidents from Gerle Creek Campground (some of these were duplicate incidents reported by different people) and the next greatest number from a site was 4 from Northshore Campground. Other sites included Airport Flat (3), Azalea Cove (1), Big Silver (1), Camino Cove (1), Fashoda (1), Wench Creek (1), West Point (1), Wolf Creek (3), and Yellowjacket (3). The earliest reported incident was from 5/18/17 and the last report was from 9/9/2017.

In 2016, eighty percent of the recorded interactions came from Gerle Creek Campground. In 2017, the activity was distributed over a wider area but over half of the reported incidents (56%) were from Gerle. This could be due to increased outreach to campground hosts and the public this year. As more people are aware of the monitoring program, more reports will show up; not necessarily as a result of more bear activity but as a result of more awareness of the need to report incidents that had not been reported in the past. There is an active bear in the vicinity of the Gerle Creek Campground (24 reports) and the types of interactions suggest that the bear is becoming less fearful of humans. This bear is reported to be very large and sometimes does not run off when confronted. This bear has pushed over and ripped open large trash dumpsters; opened a bear food storage locker; and even smashed windows of vehicles to get to food. Some of this damage is substantial, involving damage estimates of up to \$1,500 dollars. A total of 9 reports indicated some type of property damage, with the majority of those coming from the Gerle Creek site.

Twenty reports (38% of the total) indicate that the bear(s) consumed food from a camp (9 reports were uncertain). Of the positive accounts that food was consumed, 6 indicated that the food was in a bear-resistant locker or dumpster and 13 were a result of food stored in a non-resistant container (1 was blank). Of the 40 reports that were at a facility associated with the official monitoring program, 7(17.5%) were from sites lacking food storage lockers (Azalea Campground, Camino Cove Campground, Northshore Campground and West Point Campground), while the majority came from sites with adequate food bear-resistant food storage (82.5%).



Compared to 2016 results, there was an increase in the number of unique sites within the monitoring program (3 in 2016 vs. 13 in 2017) that reported bear interactions and the total number of reports more than doubled (43 vs.18). The fact that the number went up significantly demonstrates that word is getting out about the program; however there is still room for improvement and incidents are likely being under-reported. During one site visit by SMUD staff, a campground host indicated that there were no reports of bears; however, upon talking with campers in the same campground that day it was clear that there had been bears observed. The camper was unaware of the need to report the incident. This is likely not an isolated incident and there are likely more encounters that are not getting reported. At some sites signage was not displayed prominently and could be easily overlooked.

Based on the monitoring results of 2016 and 2017 and observations made by SMUD, the following recommendations are made:

- 1. Signage informing visitors of the bear monitoring program need to be placed in highly visible locations within the campgrounds; ideally at multiple locations.
- 2. SMUD, CDFW and the USFS should meet prior to the beginning of the recreation season to coordinate efforts.
- 3. SMUD should continue to present information on the monitoring program to the concessionaire's campground hosts during an annual meeting.
- 4. SMUD or the USFS should check-in on the campground hosts at least once during the season to replenish forms.
- SMUD and USFS should meet once toward the middle of the recreation season to discuss the need for more forms, cooperation of concessionaire staff, how often boxes are being checked and whether signage is adequate, among other things.
- At the end of the recreation season, SMUD or USFS should interview the
 concessionaire's campground hosts to get feedback on the bear incidents that
 may have occurred and to solicit input on any needed improvements to the
 monitoring.
- 7. Because there appears to be one or more problem bears in the Gerle Creek area, CDFW may want to coordinate with the USFS on a strategy to address the problem. At a minimum, enforcement of food storage regulations should be stepped-up at both Gerle Creek and Airport Flat Campgrounds. It may be useful for the agencies to develop a protocol to deal with "problem" bears.

In terms of bear management, SMUD will provide the results of the monitoring to the USFS and CDFW and any management decisions or actions will be at the discretion of those agencies. SMUD will facilitate any management decisions, as appropriate.



6.0 UPCOMING SURVEY PLANS

In accordance with the monitoring plan (SMUD 2015), monitoring will occur annually during the recreation season (approximately Memorial Day through the end of September). For 2018, SMUD will ensure that each site to be monitored, including hosted sites, has adequate signage to educate the public about bears and to inform visitors of the monitoring program. SMUD will attend the annual kick-off meeting with the recreation concessionaire and the USFS to present the details of the monitoring program and enlist the support and assistance of the camp hosts and USFS recreation staff. For the monitoring to be effective it will be imperative to make sure the visiting public knows about the monitoring program and their need to fill out forms following any incidents. It is equally important that all sites have forms available throughout the year and that all forms are collected and returned to SMUD at the close of the season.

7.0 LITERATURE CITED

8

FERC (Federal Energy Regulatory Commission). 2014. Federal Energy Regulatory Commission Order 148 FERC 62,070 Issuing New License for the Sacramento Municipal Utility District Upper American River Hydroelectric Project No. 2101. Issued July 23, 2014.

SMUD. 2015. Bear-Human Interaction Monitoring Plan. Hydro License Implementation for the Upper American River Project (FERC Project No. 2101).



Attachment 1

Monitoring Form



For office use only:	
Report collected by:	(USFS/camp host)
Date:	



1 Parcon(s) involved:

BEAR ENCOUNTER FORM

Bear Management Monitoring Crystal Basin Recreation Area



r. Ferson(s) involved.		
Name:		
City:	State:	
Zip code:	Phone:	
Country:		
2. Describe yourself:	3. Visitor activity:	
a. Visitor	a. Camping – developed campground	
b. Camp host	 b. Camping – undeveloped campsite/wild 	derness
c. USFS employee	c. Day use area	
d. Contractor	d. Hiking on maintained trail	
e. Other	e. Other	
4. Group size:		
(number of people who enco	untered the bear)	
5. Time of encounter: M	Ionth: Day: Year: Time:	am/pm

or zocation of encounter.	
a. Airport Flat campground b. Angel Creek day use area	o. Northshore RV campground p. Pleasant campground
c. Azalea Cove campground	q. Red Fir group campground
d. Big Silver group campground	r. Strawberry Point campground
e. Camino Cove campground	s. Sunset campground/boat launch
f. Fashoda campground	t. Union Valley bike trail
g. Gerle Creek campground complex	u. Wench Creek campground
h. Ice House campground/	v. Wench Creek group campground
boat launch/day use area	w. West Point campground/boat launch
i. Jones Fork campground	x. Wolf Creek campground
j. Junction Reservoir boat launch	y. Wolf Creek group campground
k. Lone Rock campground	z. Yellowjacket campground/boat launch
I. Loon Lake campground/boat ramp	Other
m. Loon Lake chalet	
n. Northshore campground	
7. Number and description of bea	ars (how many, what color, size, adult or cub, sex?):
8. Did the bear(s) harm anyone	?
a. No b. Yes* (describe)	
9. What were you doing before	e you saw the bear?
10. What was the bear doing v	vhen you first saw it?
	with the bear or a bear was harmed in the incident, r and California Department of Fish and Wildlife.

6 Location of encounter:





Sacramento Municipal Utility District Upper American River Project FERC Project No. 2101



Attachment 2

Bear Monitoring Sign

ATTENTION

In the event that you have an

Encounter with a Bear

at or near this facility, please fill out a Bear-Human Interaction Monitoring Form.

The forms are located in a box near this sign and can be placed back into the box upon completion or dropped off with a Camp Host or USFS personnel.

Your effort will help us better manage our important wildlife resources.

Thank you.





Attachment 3

Completed 2017 Monitoring Forms



eport collected by:	(USFS/camp host)
eport collected by.	(OSI 3/Callip flost)
Pate:	



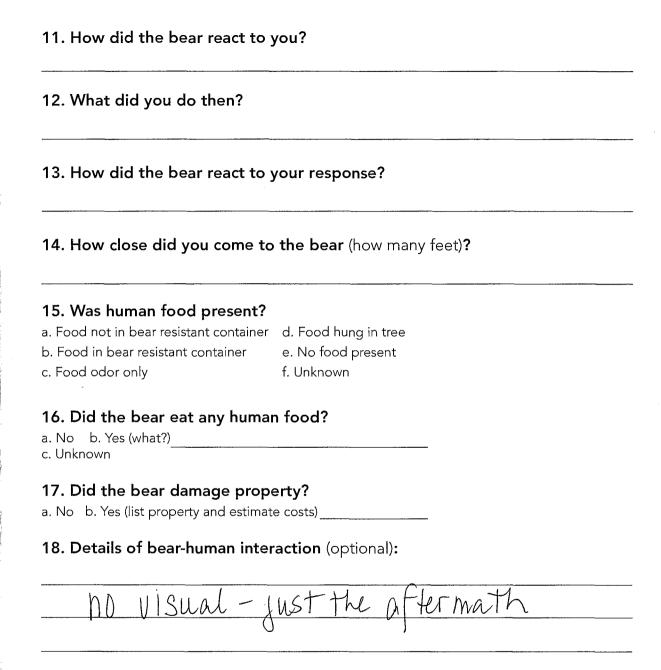
Bear Management Monitoring Crystal Basin Recreation Area



City:		State:	
Zip code:	Phone:		
Country:			_
2. Describe yourself:	3. Visit	or activity:	
a. Visitor		ng – developed campground	Liference
b)Camp host c. USFS employee	c. Day us	ing – undeveloped campsite/wi e area	Iderness
d. Contractor		on maintained trail	
e. Other	e. Other		
4. Group size:			
(number of people who encou	intered the bear)		

6. Location of encounter:	
a. Airport Flat campground	o. Northshore RV campground
b. Angel Creek day use area	p. Pleasant campground
c. Azalea Cove campground	q. Red Fir group campground
d. Big Silver group campground	r. Strawberry Point campground
e. Camino Cove campground	s. Sunset campground/boat launch
f. Fashoda campground	t. Union Valley bike trail
g.)Gerle Creek campground complex	u. Wench Creek campground
h. Ice House campground/	v. Wench Creek group campground
boat launch/day use area	w. West Point campground/boat launch
i. Jones Fork campground	x. Wolf Creek campground
j. Junction Reservoir boat launch	y. Wolf Creek group campground
k. Lone Rock campground	z. Yellowjacket campground/boat launch
I. Loon Lake campground/boat ramp	Other
m. Loon Lake chalet	
n. Northshore campground	
7. Number and description of bea8. Did the bear(s) harm anyone	ars (how many, what color, size, adult or cub, sex?):
a. No b. Yes* (describe)	
a. 140 b. 163 (describe)	
9. What were you doing before	e you saw the bear?
10. What was the bear doing w	when you first saw it?
* If there was a physical encounter of	with the bear or a bear was harmed in the incident

please report to the USFS Ranger and California Department of Fish and Wildlife.







For office use only:	
Report collected by:	(USFS/camp host)
Date:	



Bear Management Monitoring Crystal Basin Recreation Area



Use a separate form for each individual incident. For example, if the same bear enters two campsites while people are present, a person from each campsite should report the specifics of their encounter. Give completed forms to campground hosts. If your recreation site has no host, forms should be placed in the appropriate receptacle at the site or dropped off at the Crystal Basin Information Station on Ice House Road between Ice House Reservoir and Union Valley Reservoir. Forms also can be dropped off at the Pacific Ranger Station at 7887 Highway 50, Pollock Pines, CA 95726.

Name: XXXXXXXXXXXXXXXXXXXXXXXXXXXXXXXXXXXX	XXXXXXXXXXXXXXXXXXXXXXXXXXXXXXXXXXXXXXX
XXXXXXXXXXXXXXX	XXXXXXXXXXXXXXXXXXXXXXXXXXXXXXXXXXXXXXX
Address: XXXXXXXXXXXXXXXXXXXXXXXXXXXXXXXXXXX	XXXXXXXXXXXXXXXXXXXXXXXXXXXXXXXXXXXXXXX
City:XXXXXXXXXXXXXXXXXXXXXXXXXXXXXXXXXXX	XXXXXXXXXXXXXXXXXXXXXXXXXXXXXXXXXXXXXXX
ZID SOCXXXXXXXXXXXXXXXXXXXXXXXXXXXXXXXXXXXX	XXXXXXXXXXXXXXXXXXXXXXXXXXXXXXXXXXXXXXX
ZID COUC.	110116.
XXXXXXXXXXXXXXXXXX	XXXXXXXXXXXXXXXXXXXXXXXXXXXXXXXXXXXXXXX
XXXXXXXXXXXXXXXX	
XXXXXXXXXXXXXXXXX	
XXXXXXXXXXXXXXXXXXXXXXXXXXXXXXXXXXXXXX	
Country XXXXXXXXXXXXXXXXXXXXXXXXXXXXXXXXXXXX	3. Visitor activity:
2. Describe yourself:	XXXXXXXXXXXXXXXXXXXXXXXXXXXXXXXXXXXXXXX
XXXXXXXXXXXXXXXXXXXXXXXXXXXXXXXXXXXXXX	3. Visitor activity: (a) Camping – developed campground
Country XXXXXXXXXXXXXXXXXXXXXXXXXXXXXXXXXXXX	3. Visitor activity: Camping – developed campground b. Camping – undeveloped campsite/wilderness

4. Group size: 4 - all in tents when bear encounter (number of people who encountered the bear)

5. Time of encounter: Month: Aug Day: 8 Year: 2017 Time: 2:00 amypro

TOTAL of 3 dumpsters tupped this week. Nito Chryspell, host

6. Location of encounter:	
a. Airport Flat campground	o. Northshore RV campground
b. Angel Creek day use area	p. Pleasant campground
c. Azalea Cove campground	q. Red Fir group campground
d. Big Silver group campground	r. Strawberry Point campground
e. Camino Cove campground	s. Sunset campground/boat launch
f. Fashoda campground	t. Union Valley bike trail
g.)Gerle Creek campground complex	u. Wench Creek campground
h. Ice House campground/	v. Wench Creek group campground
boat launch/day use area	w. West Point campground/boat launch
i. Jones Fork campground	x. Wolf Creek campground
j. Junction Reservoir boat launch	y. Wolf Creek group campground
k. Lone Rock campground	z. Yellowjacket campground/boat launch
I. Loon Lake campground/boat ramp	Other
m. Loon Lake chalet	
n. Northshore campground	
8. Did the bear(s) harm anyone	- taller than the bear box and 4's.
a No b. Yes* (describe)	
9. What were you doing before Aslacpin tent	e you saw the bear?
10. What was the bear doing v	when you first saw it?
Pawing through the i	co chest
Q .	
	with the bear or a bear was harmed in the incident, r and California Department of Fish and Wildlife.

11. How did the bear react to y	/ou?	
12. What did you do then? Said "Got out of here	n -	
13. How did the bear react to your response? It left		
14. How close did you come to ∼ 20 feet	the bear (how many feet)?	
15. Was human food present?		
a. Food not in bear resistant container	d. Food hung in tree	
Food in bear resistant container	e. No food present	
c. Food odor only	f. Unknown	
16. Did the bear eat any human a. No (b) Yes (what?) Cheese he c. Unknown	erty? e costs) one tooth mark in ice chest. Bear Did not like the yogurt gagart gagart gagart exting (optional):	
17. Did the bear damage property and estimated by Yes (list property and estimated)	e costs) one tooth mark in Bear Did not like the ice chest. Bear Did not like the	
18. Details of bear-human inter	action (optional):	
Please put up signs all	around the campground and on the	
bear boxes instructing to	put all food and ice chests in the	
Dear box. The signs in the can campsile clean.	appround say just to keep the	



(USFS/camp host)



Bear Management Monitoring Crystal Basin Recreation Area



	State:	
Zip code:	Phone:	
Country:		
2. Describe yourself:	3. Visitor activity:	
a. Visitor	a. Camping – developed campground	
camp host	 b. Camping – undeveloped campsite/wilderness 	
. USFS employee	c. Day use area	
d. Contractor e. Other	d. Hiking on maintained trail	
4. Group size:		
number of people who encour	tered the bear)	
	nth: 8 Day: Year: 2017 Time:	
5. Time of encounter: Mo	5 dumpsters typed This week Nita Camp bell,	

6. Location of encounter:	11. How did the bear react to you?
a. Airport Flat campground b. Angel Creek day use area c. Azalea Cove campground c. Azalea Cove campground d. Big Silver group campground e. Camino Cove campground f. Eashoda campground g. Gerle Creek campground o. Northshore RV campground q. Red Fir group campground r. Strawberry Point campground s. Sunset campground/boat I t. Union Valley bike trail u. Wench Creek campground v. Wench Creek group campg	12. What did you do then? blew our horn aunch 13. How did the bear react to your response?
boat launch/day use area w. West Point campground/b i. Jones Fork campground x. Wolf Creek campground i. Junction Reservoir boat launch y. Wolf Creek group campground/b ix. Lone Rock campground z. Yellowjacket campground/b	14. How close did you come to the bear (how many feet)?
I. Loon Lake campground/boat ramp Other M. Loon Lake chalet M. Northshore campground 7. Number and description of bears (how many, what color, size	a. Food not in bear resistant container d. Food hung in tree b. Food in bear resistant container e. No food present c. Food odor only c. Food odor only f. Unknown
8. Did the bear(s) harm anyone? a. No b. Yes* (describe) PMDI MOUS DEQU	16. Did the bear eat any human food? a. No (x) Yes (what?) c. Unknown 17. Did the bear damage property?
9. What were you doing before you saw the bear?	a. No b. Yes (list property and estimate costs) 18. Details of bear-human interaction (optional):
10. What was the bear doing when you first saw it? PUNDS GAME FOM TOPED O * If there was a physical encounter with the bear or a bear was he please report to the USFS Ranger and California Department	narmed in the incident,



For office use only:	
Report collected by:	(USFS/camp host)
Date:	



Bear Management Monitoring Crystal Basin Recreation Area



1. Person(s) involved:	
0 10	XXXXXXXXXXXXXXXXXXXXXXXXXXXXXXXXXXXXXXX
Address: XXXXXXXXXXXXXXXXXXXXXXXXXXXXXXXXXXX	XXXXXXXXXXXXXXXXXXXXXXXXXXXXXXXXXXXXXX
,	XXXXXXXXXXXXXXXXXXXXXXXXXXXXXXXXXXXXXX
Zip code: XXXXXXXXXXXXXXXXXXXXXXXXXXXXXXXXXXXX	XXXXXXXXXXXXXXXXXXXXXXXXXXXXXXXXXXXXXX
Country: XXXXXXXXXXX	10
2. Describe yourself:	3. Visitor activity:
a. Visitor	(a) Camping – developed campground
b. Camp host	b. Camping – undeveloped campsite/wilderness
c. USFS employee	c. Day use area
d. Contractor	d. Hiking on maintained trail
e. Other	e. Other
4. Group size: \(\(\frac{1}{2}\)	e other 3 were slepping kids/baby)
5. Time of encounter: Month	1: 8 Day: 7 Year: 2017 Time: 2:41 (agr/pm

6. Location of encounter:		11. How did the bear react to you?
a. Airport Flat campground	o. Northshore RV campground	looked at nee and my barking dogs and
b. Angel Creek day use area	p. Pleasant campground	(Lept Sniterial) for Chair
c. Azalea Cove campground	q. Red Fir group campground	12. What did you do then?
d. Big Silver group campground	r. Strawberry Point campground	I yelled "Go Bear", tried to make loud noise
e. Camino Cove campground	s. Sunset campground/boat launch	The same of the sa
f. Fashoda campground	t. Union Valley bike trail	13. How did the bear react to your response?
g. Gerle Creek campground complex	u. Wench Creek campground	
h. Ice House campground/	v. Wench Creek group campground	Didn't care and it broke into the bear
boat launch/day use area	w. West Point campground/boat launch	Cabinet Proceeded to eat and still open 14. How close did you come to the bear (how many feet)? Ford bags
i. Jones Fork campground	x. Wolf Creek campground	14. How close did you come to the bear (how many feet)?
j. Junction Reservoir boat launch	y. Wolf Creek group campground	10 feet. When done with bear everywhere
k. Lone Rock campground	z. Yellowjacket campground/boat launch	Calarala Good I alaka wall ad I a
l. Loon Lake campground/boat ramp	Other	Cabinet food, helshe walked toward on trailer
m. Loon Lake chalet		a. Food not in bear resistant container d. Food hung in tree
n. Northshore campground		(b Eard in hear resistant container a No food present HP
8. Did the bear(s) harm anyone a No b. Yes* (describe) 9. What were you doing before Seepro	you saw the bear?	16. Did the bear eat any human food? a. No Exes (what?) chips popcorn tormalized away. 17. Did the bear damage property? (No) b. Yes (list property and estimate costs) 18. Details of bear-human interaction (optional): He really didn't seem to care about my yelling, Thank god the dogs
	vith the bear or a bear was harmed in the incident, and California Department of Fish and Wildlife.	Whe by our trailer.



For office use only:	
Report collected by:	(USFS/camp host)
Date:	



Bear Management Monitoring Crystal Basin Recreation Area



	XXXXXXXXXXXXXXXXXXXXXXXXXXXXXXXXXXXXXX
idrace.	XXXXXXXXXXXXXXXXXXXXXXXXXXXXXXXXXXXXXXX
	XXXXXXXXXXXXXXXXXXXXXXXXXXXXXXXXXXXXXXX
	XXXXXXXXXXXXXXXXXXXXXXXXXXXXXXXXXXXXXXX
XXXXXXXXXXXXXXXXXXXXXXXXXXXXXXXXXXXXXX	XXXXXXXXXXXXXXXXXXXXXXXXXXXXXXXXXXXXXXX
ountry:	
Describe yourself:	3. Visitor activity:
Visitor	Camping – developed campground
Camp host	b. Camping – undeveloped campsite/wilderness
JSFS employee	c. Day use area
Contractor	d. Hiking on maintained trail
Other	e. Other
	The man in camp #1
Group size:	what he saw on both
mber of people who encounte	e. Other The man in camp #8 what he caw on both ered the bear) We were in camp 9 4 is bear to right a
	a bear or night o.
Time of encounter: Mont	th: \(\sure\) Day: \(\frac{234}{25} \) Year: \(\frac{2019}{2019} \) Time: \(\frac{11}{2019} \)
	ers typod This weeks Nuta Com
	O D D D D D

6. Location of encounter:	11. How did the bear react to you?
a. Airport Flat campground o. Northshore RV campground	Ngit D) The manua in his truck - Bear didn't see hem
b. Angel Creek day use area p. Pleasant campground	
c. Azalea Cove campground q. Red Fir group campground	12. What did you do then?
d. Big Silver group campground r. Strawberry Point campground	The non Honked his horn
e. Camino Cove campground s. Sunset campground/boat launch	in marrocket we will
f. Fashoda campground t. Union Valley bike trail	13. How did the bear react to your response?
g.Gerle Creek campground complex u. Wench Creek campground	
h. Ice House campground/ v. Wench Creek group campground	Ran off
boat launch/day use area w. West Point campground/boat launch	
i. Jones Fork campground x. Wolf Creek campground	14. How close did you come to the bear (how many feet)?
j. Junction Reservoir boat launch y. Wolf Creek group campground	·
k. Lone Rock campground z. Yellowjacket campground/boat launch	Walked in front of truck
I. Loon Lake campground/boat ramp Other	15. Was human food present?
m. Loon Lake chalet	(a) Food not in bear resistant container d. Food hung in tree
n. Northshore campground	b. Food in bear resistant container e. No food present
	15. Was human food present? (a) Food not in bear resistant container d. Food hung in tree b. Food in bear resistant container e. No food present c. Food odor only f. Unknown
7. Number and description of bears (how many, what color, size, adult or cub, sex?):	i. officiewit
1 - Block - Adult - large - apple 500-100 H-	14 Did the hear act and housen for do
1-Black-Adult - Large-Orgon 500-600 165	16. Did the bear eat any human food?
8. Did the bear(s) harm anyone?	a_No b. Yes (what?)
4.3	(C) OTHICLE IN THE CONTRACT OF
a. No b. Yes* (describe)	17. Did the bear damage property?
	a. No b. Yes (list property and estimate costs)
9. What were you doing before you saw the bear?	
<u> </u>	18. Details of bear-human interaction (optional):
10. What was the bear doing when you first saw it?	
DGot into comp #8: Ice chest - man should //ashlight-bear ran of	<i>(</i>
1) GOT THE COMP 65 TEE CHEST - MANSAURICE T/4 BE 1911 DEW 1011 SEE	
* If there was a physical encounter with the bear or a bear was harmed in the incident,	
please report to the USFS Ranger and California Department of Fish and Wildlife.	
@ Heard dumpoter being knocked over	
Bear Walked up sound to Camp #8 - Walked in to Site - the man was in truck - horked horn-bear you	
the one is truck - how bed harn- bear you to	
The promotion of the property of the second	



Report collected by:	(USFS/camp host)
Report conected by.	(03) 3/ camp nosty
Date:	



Bear Management Monitoring Crystal Basin Recreation Area



ma: " Addud I Las	XXXXXXXXXXXXXXXXXXXXXXXXXXXXXXXXXXXXXXX
ΧΛΛΛΛΛΛΛΛΛ	XXXXXXXXXXXXXXXXXXXXXXXXXXXXXXXXXXXXXXX
aress: XXXXXXXXXXXX	**************************************
y:	XXXXXXXXXXXXXXXXXXXXXXXXXXXXXXXXXXXXXXX
XXXXXXXXXXX	XXXXXXXXXXXXXXXXXXXXXXXXXXXXXXXXXXXXXXX
XXXXXXXXXXXXXXXXXXXXXXXXXXXXXXXXXXXXXX	XXXXXXXXXXXXXXXXXXXXXXXXXXXXXXXXXXXXXX
untry: XXXXXXXXXX	XXXXXXXXXXXXXXXXXXXXXXXXXXXXXXXXXXXXXXX
Describe vourself:	3. Visitor activity:
	3. Visitor activity:
lisiter	a. Camping – developed campground
Camp host	b. Camping – developed campground b. Camping – undeveloped campsite/wilderness
Camp host USFS employee	b. Camping – developed campground b. Camping – undeveloped campsite/wilderness c. Day use area
Camp host USFS employee Contractor	b. Camping – developed campground b. Camping – undeveloped campsite/wilderness
Describe yourself: Camp host USFS employee Contractor Other	b. Camping – developed campground b. Camping – undeveloped campsite/wilderness c. Day use area d. Hiking on maintained trail
isiter Camp host SFS employee Contractor	b. Camping – developed campground b. Camping – undeveloped campsite/wilderness c. Day use area d. Hiking on maintained trail

6. Location of encounter:	
a. Airport Flat campground	o. Northshore RV campground
b. Angel Creek day use area	p. Pleasant campground
c. Azalea Cove campground	q. Red Fir group campground
d. Big Silver group campground	r. Strawberry Point campground
e. Camino Cove campground	s. Sunset campground/boat launch
f. Fashoda campground	t. Union Valley bike trail
g Gerle Creek campground complex	u. Wench Creek campground
h. Ice House campground/	v. Wench Creek group campground
boat launch/day use area	w. West Point campground/boat launch
i. Jones Fork campground	x. Wolf Creek campground
j. Junction Reservoir boat launch	y. Wolf Creek group campground
k. Lone Rock campground	z. Yellowjacket campground/boat launch
I. Loon Lake campground/boat ramp	Other
m. Loon Lake chalet	
n. Northshore campground	
7. Number and description of bea	ars (how many, what color, size, adult or cub, sex?):
8. Did the bear(s) harm anyone	?
(uose.i.bo)	
9. What were you doing before	you saw the bear?
1	
SUCHING	
10. What was the bear doing w	hen you first saw it?
•	
DID NOT SEE THE BEAR	
, -	with the bear or a bear was harmed in the incident, and California Department of Fish and Wildlife.

11. How did the bear react to you? THE BEAR GOT UP ONTO THE SIDES OF THE VEHICLES TO INVESTIGATE
THE WTERIOR CONTENTS, TOSSED THE TRASH. 12. What did you do then? CONTINUEN SLEEPING 13. How did the bear react to your response? (GNORED) THE TRACER/TENTS AND LEFT THE CAMPLEOUS 14. How close did you come to the bear (how many feet)? SO FEET FROM NEARST TENT 15. Was human food present? a. Food not in bear resistant container d. Food hung in tree b. Food in bear resistant container e. No food present c. Food odor only f. Unknown 16. Did the bear eat any human food? a. No 6. Yes (what?) TRASH CONTENTS c. Unknown 17. Did the bear damage property? (No b. Yes (list property and estimate costs) 18. Details of bear-human interaction (optional): THE BEAR VISITED THE CAMPSITE AT NIGHT WHITE WE SLEPT. NO DIRECT INTERACTION TOOK PLACE, ONLY EVIDENCE OF THE BEAR CONTROL WAS LATER DETERMINED





(USFS/camp host)



Bear Management Monitoring Crystal Basin Recreation Area



Use a separate form for each individual incident. For example, if the same bear enters two campsites while people are present, a person from each campsite should report the specifics of their encounter. Give completed forms to campground hosts. If your recreation site has no host, forms should be placed in the appropriate receptacle at the site or dropped off at the Crystal Basin Information Station on Ice House Road between Ice House Reservoir and Union Valley Reservoir. Forms also can be dropped off at the Pacific Ranger Station at 7887 Highway 50, Pollock Pines, CA 95726.

XXXXXXXXXXXXXXXXXXXXXXXXXXXXXXXXXXXXXX
XXXXXXXXXXXXXXXXXXXXXXXXXXXXXXXXXXXXXX
XXXXXXXXXXXXXXXXXXXXXXXXXXXXXXXXXXXXXXX
3. Visitor activity:
a. Camping – developed campground b. Camping – undeveloped campsite/wilderness
 c. Day use area d. Hiking on maintained trail
e. Other
red the bear)

TOTAL of 3 dumpsiers typped over. Week of 7/18-7/21 Nita Lamphell, not

6. Location of encounter:	11. How did the bear react to you?
a. Airport Flat campground b. Angel Creek day use area c. Azalea Cove campground d. Big Silver group campground e. Camino Cove campground f. Fashoda campground g. Gerle Creek campground c. Wench Creek campground c. Campground c. Campground c. Camino Cove campground c. C	12. What did you do then? SHALO FRANCE FRANCE ARE HORN 13. How did the bear react to your response? LOW HUMY 14. How close did you come to the bear (how many feet)?
 I. Loon Lake campground/boat ramp Other m. Loon Lake chalet n. Northshore campground 7. Number and description of bears (how many, what color, size, adult or cub, sex?): A Color Color	15. Was human food present? a. Food not in bear resistant container b. Food in bear resistant container c. Food odor only 16. Did the bear eat any human food?
8. Did the bear(s) harm anyone? a. No b. Yes* (describe) 9. What were you doing before you saw the bear? Sileping	a. No b. Yes (what?) c. Unknown 17. Did the bear damage property? a. No b. Yes (list property and estimate costs) 18. Details of bear-human interaction (optional):
* If there was a physical encounter with the bear or a bear was harmed in the incident, please report to the USFS Ranger and California Department of Fish and Wildlife.	



Report collected by:	(USFS/camp host
report conected by.	(OSI S/Camp nost
Date:	



1. Person(s) involved:

BEAR ENCOUNTER FORM

Bear Management Monitoring Crystal Basin Recreation Area



XXXXXXXXXXXXXX	XXXXXXXXXXXXXXXXXXXXXXXXXXXXXXXXXXXXXX
	XXXXXXXXXXXXXXXXXXXXXXXXXXXXXXXXXXXXXXX
2. Describe yourself:	3. Visitor activity:
a. Visitor	a. Camping - developed campground
o. Camp host	b. Camping – undeveloped campsite/wilderness
. USFS employee	c. Day use area
d. Contractor	d. Hiking on maintained trail
e. Other	e. Other
4. Group size: 3	

6. Location of encounter:		11. How did the bear react to you?
a. Airport Flat campground	o. Northshore RV campground	Nothing
b. Angel Creek day use area	p. Pleasant campground	
c. Azalea Cove campground	q. Red Fir group campground	12. What did you do then?
d. Big Silver group campground	r. Strawberry Point campground	Nothing
e. Camino Cove campground	s. Sunset campground/boat launch	
f. Fashoda campground	t. Union Valley bike trail	13. How did the bear react to your response?
g. Gerle Creek campground complex	u. Wench Creek campground	Do H
h. Ice House campground/	v. Wench Creek group campground	Nothing
boat launch/day use area	w. West Point campground/boat launch	
i. Jones Fork campground	x. Wolf Creek campground	14. How close did you come to the bear (how many feet)?
j. Junction Reservoir boat launch	y. Wolf Creek group campground	3-30 ft MANAGENT
k. Lone Rock campground	z. Yellowjacket campground/boat launch	TA MAROON
I. Loon Lake campground/boat ramp	Other	15. Was human food present?
m. Loon Lake chalet		a. Food not in bear resistant container d. Food hung in tree
n. Northshore campground		b. Food in bear resistant container
		c. Food odor only: f. Unknown
/. Number and description of be	ears (how many, what color, size, adult or cub, sex?):	
I Than bear	R (unk) or	16. Did the bear eat any human food?
11.2		(a. No b. Yes (what?)
8. Did the bear(s) harm anyon	e?	c. Unknown
a. No b. Yes* (describe)		
4.190.100 (0.000.100)		17. Did the bear damage property?
9. What were you doing befo	re you saw the hear?	a. No b. Yes (list property and estimate costs)
C \ Ad 10 1 a a l	to you saw the boar.	18. Details of bear-human interaction (optional):
Sicopive		
10. What was the bear doing	heard	We were steeping & heared P
10. What was the bear doing	when you first saw it?	falling Feled to get in to
Knocking or	VER DOTS & DOWNS	tarried there to do in to
* If there was a physical encounter	with the bear or a bear was harmed in the incident,	(w/ho food) whoucestully.
	er and California Department of Fish and Wildlife.	- The sail
prosecupant to the control land		Telameras steeping in a care
		him burns in to the ca
		today and a second



	(1)5557
Report collected by:	(USFS/camp host)
Date:	
7ate	



Bear Management Monitoring Crystal Basin Recreation Area



1. Person(s) involved:	
Name:	
Address:	
City:	State:
Zip code:	Phone:
Country:	
2. Describe yourself:	3. Visitor activity:
a. Visitor b. Camp host c. USFS employee d. Contractor e. Other	Camping – developed campground b. Camping – undeveloped campsite/wilderness c. Day use area d. Hiking on maintained trail e. Other Ridumy
4. Group size:	

6. Location of encounter:	
a. Airport Flat campground	o. Northshore RV campground
b. Angel Creek day use area	p. Pleasant campground
c. Azalea Cove campground	q. Red Fir group campground
d. Big Silver group campground	r. Strawberry Point campground
e. Camino Cove campground	s. Sunset campground/boat launch
f. Fashoda campground	t. Union Valley bike trail
g. Gerle Creek campground complex	u. Wench Creek campground
h. Ice House campground/	v. Wench Creek group campground
boat launch/day use area	w. West Point campground/boat launch
i. Jones Fork campground	x. Wolf Creek campground
j. Junction Reservoir boat launch	y. Wolf Creek group campground
k. Lone Rock campground (z. Yellowjacket campground/boat launch
l. Loon Lake campground/boat ramp	Other
m. Loon Lake chalet	
n. Northshore campground	
7. Number and description of bea 	ars (how many, what color, size, adult or cub, sex?):
8. Did the bear(s) harm anyone	?
a. No b. Yes* (describe)	
-	
9. What were you doing before	
NONE Sighted	
10. What was the bear doing w	
* If there was a physical encounter v	with the bear or a bear was harmed in the incident,

11. How did the bear react to y	ou?
12. What did you do then?	
13. How did the bear react to y	our response?
14. How close did you come to	the bear (how many feet)?
15. Was human food present? a. Food not in bear resistant container b. Food in bear resistant container c. Food odor only	d. Food hung in tree e. No food present f. Unknown
16. Did the bear eat any humar a. No b. Yes (what?) c. Unknown	n food?
17. Did the bear damage prope a. No b. Yes (list property and estimate	_
18. Details of bear-human inter	action (optional):
garlage canal	Yellow Jacket dump Station ed/trash on drive way
was overturne	ed/trash on drive way



^{*} If there was a physical encounter with the bear or a bear was harmed in the incident please report to the USFS Ranger and California Department of Fish and Wildlife.



For office use only:	
Report collected by:	(USFS/camp host)
Date:	



Bear Management Monitoring Crystal Basin Recreation Area



Vame: XXXXXXXXXXXXXXX	XXXXXXXXXXXXXXXXXXXXXXXXXXXXXXXXXXXXXXX
XXXXXXXXXXXXXXX	XXXXXXXXXXXXXXXXXXXXXXXXXXXXXXXXXXXXXXX
XXXXXXXXXXXXXXXXXXXXXXXXXXXXXXXXXXXXXXX	XXXXXXXXXXXXXXXXXXXXXXXXXXXXXXXXXXXXXXX
City: XXXXXXXXXXXX	XXXXXXXXXXXXXXXXXXXXXXXXXXXXXXXXXXXXXXX
Zip codeXXXXXXXXXXXXXXXX	XXXXXXXXXXXXXXXXXXXXXXXXXXXXXXXXXXXXXXX
XXXXXXXXXXXXXXXX	XXXXXXXXXXXXXXXXXXXXXXXXXXXXXXXXXXXXXXX
Country:XXXXXXXXXXXXXXXXXXXXXXXXXXXXXXXXXXXX	XXXXXXXXXXXXXXXXXXXXXXXXXXXXXXXXXXXXXXX
2. Describe yourself:	3. Visitor activity:
a. Visitor	Visitor activity: a. Camping – developed campground b. Camping – undeveloped campsite/wilderness
a. Visitor b. Camp host	a. Camping - developed campground
a. Visitor b. Camp host c. USFS employee	a. Camping – developed campground b. Camping – undeveloped campsite/wilderness
2. Describe yourself: a. Visitor b. Camp host c. USFS employee d. Contractor e. Other	a. Camping – developed campground b. Camping – undeveloped campsite/wilderness c. Day use area
a. Visitor b. Camp host c. USFS employee d. Contractor	a. Camping – developed campground b. Camping – undeveloped campsite/wilderness c. Day use area d. Hiking on maintained trail
a. Visitor b. Camp host c. USFS employee d. Contractor	a. Camping – developed campground b. Camping – undeveloped campsite/wilderness c. Day use area d. Hiking on maintained trail

6. Location of encounter:		11. How did the bear react to you?
6. Location of encounter: a. Airport Flat campground b. Angel Creek day use area c. Azalea Cove campground d. Big Silver group campground e. Camino Cove campground f. Fashoda campground g. Gerle Creek campground complex h. Ice House campground/ boat launch/day use area	o. Northshore RV campground p. Pleasant campground q. Red Fir group campground r. Strawberry Point campground s. Sunset campground/boat launch t. Union Valley bike trail u. Wench Creek campground v. Wench Creek group campground w. West Point campground/boat launch	11. How did the bear react to you? The bear ran, It stop to see what I was 12. What did you do then? Mode some noise to encourge the bear to go. 13. How did the bear react to your response? The bear ran
i. Jones Fork campground	x. Wolf Creek campground	14. How close did you come to the bear (how many feet)?
j. Junction Reservoir boat launch k. Lone Rock campground l. Loon Lake campground/boat ramp m. Loon Lake chalet n. Northshore campground	y. Wolf Creek group campground z. Yellowjacket campground/boat launch Other	15. Was human food present? a. Food not in bear resistant container d. Food hung in tree b. Food in bear resistant container e. No food present
7. Number and description of beau	ars (how many, what color, size, adult or cub, sex?):	c. Food odor only f. Unknown
8. Did the bear(s) harm anyone	or, adult,	a. No (c. Yes (what?) Butter & Bread c. Unknown
a. No b. Yes* (describe)		17 Did the hear demand accounts?
9. What were you doing before		17. Did the bear damage property? a. No b. Yes (list property and estimate costs) 18. Details of bear-human interaction (optional):
10. What was the bear doing was a phrough fine * If there was a physical encounter to the state of the state		
	r and California Department of Fish and Wildlife.	



For office use only:	// ICEC/
Report collected by:	(USFS/camp host
Date:	



Bear Management Monitoring Crystal Basin Recreation Area

1. Person(s) involved:	XXXXXXXXXXXXXXXXXXXXXXXXXXXXXXXXXXXXXXX		
7 5 6 6 6	XXXXXXXXXXXXXXXXX		
Address XXXXXXXXXXXXXXXXXXXXXXXXXXXXXXXXXXX	XXXXXXXXXXXXXXXXXXXXXXXXXXXXXXXXXXXXXX		
	XXXXXXXXXXXXXXXXXXXXXXXXXXXXXXXXXXXXXX		
Zip cod XXXXXXXXXXXXXXXXXXXXXXXXXXXXXXXXXXX			
Country:	XXXXXXXXXXXXXXXXXXXXXXXXXXXXXXXXXXXXXXX		
XXXXXXXXXXXXX	XXXXXXXXXXXXXXXXXXXXXXXXXXXXXXXXXXXXXXX		
2. Describe yourself:	3. Visitor activity:		
a Visitor	Camping – developed campground		
b. Camp host	 b. Camping – undeveloped campsite/wilderness 		
c. USFS employee	c. Day use area		
d. Contractor	d. Hiking on maintained trail		
e. Other	e. Other		
4. Group size:			
(number of people who encounted	ered the bear)		
5. Time of encounter: Mont	h:		

6. Location of encounter:		11. How did the bear react to you?
a. Airport Flat campground	o. Northshore RV campground	wandered off when light was shown on him
b. Angel Creek day use area	p. Pleasant campground	
c. Azalea Cove campground	q. Red Fir group campground	12. What did you do then?
d Big Silver group campground	r. Strawberry Point campground	got out of tent and put cooler in cor
e. Camino Cove campground	s. Sunset campground/boat launch	
f. Fashoda campground	t. Union Valley bike trail	13. How did the bear react to your response?
g. Gerle Creek campground complex	u. Wench Creek campground	
h. Ice House campground/	v. Wench Creek group campground	The bear had left The site
boat launch/day use area	w. West Point campground/boat launch	
i. Jones Fork campground	x. Wolf Creek campground	14. How close did you come to the bear (how many feet)?
j. Junction Reservoir boat launch	y. Wolf Creek group campground	50-60 ft
k. Lone Rock campground	z. Yellowjacket campground/boat launch	
I. Loon Lake campground/boat ramp	Other	15. Was human food present?
m. Loon Lake chalet		(a.) Food not in bear resistant container d. Food hung in tree
n. Northshore campground		b. Food in bear resistant container e. No food present
		c. Food odor only f. Unknown
7. Number and description of be	ars (how many, what color, size, adult or cub, sex?):	
I large adolf black	c bear	16. Did the bear eat any human food?
		a. No b Yes (what?) Cheese and Oyearn
8. Did the bear(s) harm anyone	e?	c. Unknown
a. (No) b. Yes* (describe)		$_{j}$
a. (NO) b. Tes (describe)		17. Did the bear damage property?
0 \\/\beta	the heav?	a. No b. Yes (list property and estimate costs)
9. What were you doing before	e you saw the bear?	
Sleeping		18. Details of bear-human interaction (optional):
10. What was the bear doing v	when you first saw it?	
going into my C	asler	
	with the bear or a bear was harmed in the incident,	
please report to the USFS Range	r and California Department of Fish and Wildlife.	
9 .		
₩ ₽		responsibility to the contract of the contract



For office use only:	
Report collected by:	(USFS/camp host)
Date:	



Bear Management Monitoring Crystal Basin Recreation Area



Name: XXXXXXXXXXXXXXXXXXXXXXXXXXXXXXXXXXXX	XXXXXXXXXXXXXXXXXXXXXXXXXXXXXXXXXXXXXX
XXXXXXXXXXXXXXXXXXXXXXXXXXXXXXXXXXXXXXX	XXXXXXXXXXXXXXXXXXXXXXXXXXXXXXXXXXXXXX
Address: 22 6 Coppe	XXXXXXXXXXXXXXXXXXXXXXXXXXXXXXXXXXXXXX
	XXXXXXXXXXXXXXXXXXXXXXXXXXXXXXXXXXXXXXX
Zip code	XXXXXXXXXXXXXXXXXXXXXXXXXXXXXXXXXXXXXX
Country	XXXXXXXXXXXXXXXXXXXXXXXXXXXXXXXXXXXXXXX
***************************************	**************************************
Describe yourself:	3. Visitor activity:
a. Visitor	Visitor activity: a. Camping – developed campground b. Camping – undeveloped campsite/wilderness
a. Visitor b. Camp host	a. Camping – developed campground
a. Visitor b. Camp host c. USFS employee	a. Camping – developed campground b. Camping – undeveloped campsite/wilderness
2. Describe yourself: a. Visitor b. Camp host c. USFS employee d. Contractor e. Other	a. Camping – developed campground b. Camping – undeveloped campsite/wilderness c. Day use area
a. Visitor b. Camp host c. USFS employee d. Contractor	a. Camping – developed campground b. Camping – undeveloped campsite/wilderness c. Day use area d. Hiking on maintained trail
a. Visitor b. Camp host c. USFS employee d. Contractor	a. Camping – developed campground b. Camping – undeveloped campsite/wilderness c. Day use area d. Hiking on maintained trail

6. Location of encounter:		11. How did the bear react to you?
a. Airport Flat campground	o. Northshore RV campground	it van off whom we made some 110140
b. Angel Creek day use area	p. Pleasant campground	
c. Azalea Cove campground	q. Red Fir group campground	12. What did you do then?
d. Big Silver group campground	r. Strawberry Point campground	potton mady noise
e. Camino Cove campground	s. Sunset campground/boat launch	
f. Fashoda campground	t. Union Valley bike trail	13. How did the bear react to your response?
g. Gerle Creek campground complex	u. Wench Creek campground	10. How and the bear react to your response.
h. Ice House campground/	v. Wench Creek group campground	Tan
boat launch/day use area	w. West Point campground/boat launch	
i. Jones Fork campground	x. Wolf Creek campground	14. How close did you come to the bear (how many feet)?
j. Junction Reservoir boat launch	y. Wolf Creek group campground	8 beart, just under the sud off our tout trailer.
k. Lone Rock campground	z. Yellowjacket campground/boat launch	to be for the second of the feet the
I. Loon Lake campground/boat ramp	Other	15. Was human food present?
m. Loon Lake chalet		a. Food not in bear resistant container d. Food hung in tree
n. Northshore campground		b. Food in bear resistant container e. No food present
		c. Food odor only f. Unknown
7. Number and description of be	ars (how many, what color, size, adult or cub, sex?):	
1 Doar, Large to	own	16. Did the bear eat any human food?
		a. No b. Yes (what?) UO
8. Did the bear(s) harm anyone	e?	c. Unknown
a. No b. Yes* (describe)		
u. No b. les (describe)		17. Did the bear damage property?
9. What were you doing befor	re you saw the bear?	a. No b. Yes (list property and estimate costs)
Glasping		18. Details of bear-human interaction (optional):
	.ham first sav. 142	
10. What was the bear doing		
Looking for book	usas the Food Box	
	with the bear or a bear was harmed in the incident,	
please report to the USFS Range	r and California Department of Fish and Wildlife.	





(USFS/camp host)



Bear Management Monitoring Crystal Basin Recreation Area



1. Person XXXXXX				
Name: XXXXXXXX	XXXX	XXX	XX	XXXXXXXXXXXXXXXXXXXXXXXXXXXXXXXXXXXXXXX
XXXXXXX	XXXX	XXX	XXX	XXXXXXXXXXXXXXXXXXXXXXXXXXXXXXXXXXXXXXX
Addre XXXXXXX	XXXX	XXX	XXX	xxxxxxxxxxxxxxxxx
City: XXXXXXXXXX	XXXX	XXX	XXX	XXXXXXXXXXXXXXXXXXXXXXXXXXXXXXXXXXXXXXX
XXXXXXXX	XXXX	XXX	XXX	XXXXXXXXXXXXXXXXXXXXXXXXXXXXXXXXXXXXXXX
XXXXXXX	XXXX	XXX	XXX	XXXXXXXXXXXXXXXXXXXXXXXXXXXXXXXXXXXXXXX
Country:XXXXXXX	XXXX	XXX	XXX	XXXXXXXXXXXXXXXXXXXXXXXXXXXXXXXXXXXXXX
2. Describe your	self:			3. Visitor activity:
a. Visitor				a. Camping – developed campground
b. Camp host				b. Camping – undeveloped campsite/wilderness
c. USFS employee				c. Day use area
d. Contractor				d. Hiking on maintained trail
e. Other			_	e. Other
4. Group size: _	(£	3	IN TENT
(number of people w				
find tipe of beoble w	mo enc	Juliu	ereu	the bear)
/				7 - 17 17 - 7:30 0
b. Time of encou	inter:	Mont	h:	Day: 12 Year: 17 Time: 3 2 am/pn
Total	of	4	a	windsters tipped over
00	this	d	20	Day: 13 Year: 17 Time: 3:30 mypn Limpsters + pped over 2 Nile Campheel - Aust
	1	1		.,,,,,,,,,,,,,,,,,,,,,,,,,,,,,,,,,,,,,,

5. Location of encounter:	11 How did the bear react to you?
Airport Flat campground Angel Creek day use area Azalea Cove campground Azalea Cove campgro	12. What did you do then? 12. What did you do then? HELD MY GROUND UNTIL I WAS SURE IT LEFT AND THEN GOT MY COOLER. 13. How did the bear react to your response? NON THRENTENING 14. How close did you come to the bear (how many feet)? 75 - 100 Feet 15. Was human food present? a. Food not in bear resistant container d. Food hung in tree b. Food in bear resistant container e. No food present c. Food odor only f. Unknown 16. Did the bear eat any human food? (a. No b. Yes (what?) C. Unknown A LONG ALONG ALO
D. What were you doing before you saw the bear? SERPING 10. What was the bear doing when you first saw it? TRYING TO GET INTO ONE OF MY COOLERS TO THAN TO HAVE THAN TO GET INTO ONE OF MY COOLERS TO THAN THE PARTY THAN TO GET THAN TO GET THAN TO THE PROPERTY OF THE CLOSED AND THIS REACCUSED.	17. Did the bear damage property? a. No (b) Yes (list property and estimate costs) Cooler 40 18. Details of bear-human interaction (optional):



office use only:	
oort collected by:(USFS/car	mp host)
e:	
e:	



Bear Management Monitoring Crystal Basin Recreation Area

ty: XXXXXXXXXXXXXXXXXXXXXXXXXXXXXXXXXXXX	XXXXXXXXXXXXXXXXXXXXXXXXXXXXXXXXXXXXXX
	XXXXXXXXXXXXXXXXXXXXXXXXXXXXXXXXXXXXXXX
2. Describe yourself:	3. Visitor activity:
a. Visitor b. Camp host c. USFS employee d. Contractor e. Other	 a. Camping – developed campground b. Camping – undeveloped campsite/wilderness c. Day use area d. Hiking on maintained trail e. Other
1. Group size:	ared the hear)

6. Location of encounter:		11. How did the bear react to you?
a. Airport Flat campground	o. Northshore RV campground	17 LOUT MY MANNER
b. Angel Creek day use area	p. Pleasant campground	
c. Azalea Cove campground	q. Red Fir group campground	12. What did you do then?
d. Big Silver group campground	r. Strawberry Point campground	LICHTOND DEST FIRSHLIGHT
e. Camino Cove campground	s. Sunset campground/boat launch	
f. Fashoda campground	t. Union Valley bike trail	13. How did the bear react to your response?
g. Gerle Creek campground complex	u. Wench Creek campground	
h. Ice House campground/	v. Wench Creek group campground	USEN FOGHORATIO SCARE ALONY
boat launch/day use area	w. West Point campground/boat launch	
i. Jones Fork campground	x. Wolf Creek campground	14. How close did you come to the bear (how many feet)?
j. Junction Reservoir boat launch	y. Wolf Creek group campground	100 24
k. Lone Rock campground	z. Yellowjacket campground/boat launch	
I. Loon Lake campground/boat ramp	Other	15. Was human food present?
m. Loon Lake chalet		a. Food not in bear resistant container d. Food hung in tree
n. Northshore campground		b. Food in bear resistant container e. No food present
7 Number and description of be	ars (how many, what color, size, adult or cub, sex?):	c. Food odor only f. Unknown
	그리고 [14일 전 경기 기계 기계 전쟁 기계에서 기계	
ONE BLACK MEDIC	NY .	16. Did the bear eat any human food?
The state of the s		a. No b. Yes (what?)
8. Did the bear(s) harm anyone	e?	c. Unknown
a. No b. Yes* (describe)		47 0:14 1 4 4
		17. Did the bear damage property?
9. What were you doing before	e you saw the bear?	a. No b. Yes (list property and estimate costs)
Sirabuy Ma Siau Ina	ilak	18. Details of bear-human interaction (optional):
10. What was the bear doing v	when you first saw it?	
MANGER AWKY BLA		
MARCHER HERT HUN	CKING WINGTHE	
	with the bear or a bear was harmed in the incident,	
please report to the USFS Range	r and California Department of Fish and Wildlife.	



Report collected by:	(USFS/camp host)
Date:	



Bear Management Monitoring Crystal Basin Recreation Area

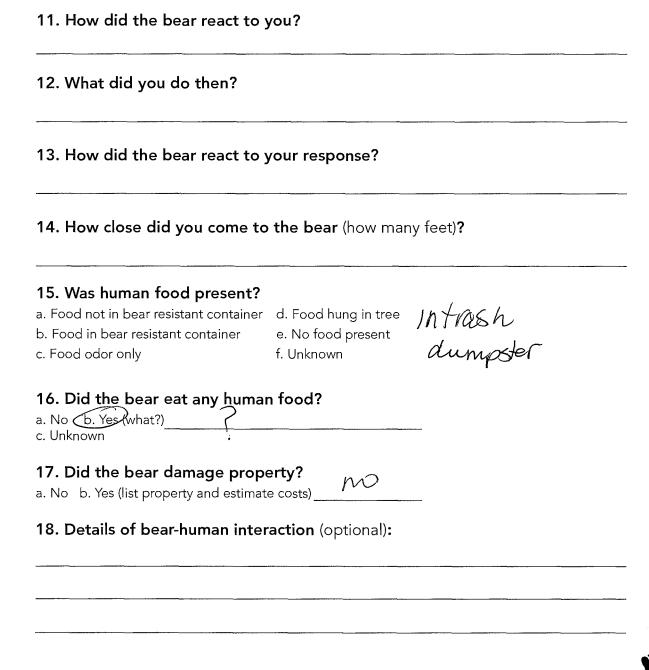


Use a separate form for each individual incident. For example, if the same bear enters two campsites while people are present, a person from each campsite should report the specifics of their encounter. Give completed forms to campground hosts. If your recreation site has no host, forms should be placed in the appropriate receptacle at the site or dropped off at the Crystal Basin Information Station on Ice House Road between Ice House Reservoir and Union Valley Reservoir. Forms also can be dropped off at the Pacific Ranger Station at 7887 Highway 50, Pollock Pines, CA 95726.

City:	State:
Zip code:	Phone:
Country:	
2. Describe yourself:	3. Visitor activity:
a. Visitor	a. Camping – developed campground
Camp host	b. Camping – undeveloped campsite/wilderness
c. USFS employee d. Contractor	 c. Day use area d. Hiking on maintained trail
e. Other	e. Other
a com in Myisi	ials-only sounds
number of people who encount	
5. Time of encounter: Mon	oth: 7 Day: 4 Year: 2017 Time: am/
	5 90

TOTAL of 4 dumpsters tipped

6. Location of encounter:			
a. Airport Flat campground	o. Northshore RV campground		
b. Angel Creek day use area	p. Pleasant campground		
c. Azalea Cove campground	q. Red Fir group campground		
d. Big Silver group campground	r. Strawberry Point campground		
e. Camino Cove campground	s. Sunset campground/boat launch		
f. Fashoda campground	t. Union Valley bike trail		
gGerle Creek campground complex	u. Wench Creek campground		
h. Ice House campground/	v. Wench Creek group campground		
boat launch/day use area	w. West Point campground/boat launch		
i. Jones Fork campground	x. Wolf Creek campground		
j. Junction Reservoir boat launch	y. Wolf Creek group campground		
k. Lone Rock campground	z. Yellowjacket campground/boat launch		
l. Loon Lake campground/boat ramp	Other		
m. Loon Lake chalet			
n. Northshore campground			
7. Number and description of bears (how many, what color, size, adult or cub, sex?): 8. Did the bear(s) harm anyone? a. No b. Yes* (describe)			
9. What were you doing before	9. What were you doing before you saw the bear?		
10. What was the bear doing v	when you first saw it?		
If there was a physical encounter with the bear or a bear was harmed in the incident, please report to the USFS Ranger and California Department of Fish and Wildlife.			







(USFS/camp host)



Bear Management Monitoring Crystal Basin Recreation Area



XXXXXXXXXXXXXXXXX	XXXXXXXXXXXXXXXXXXXXXXXXXXXXXXXXXXXXXX
	XXXXXXXXXXXXXXXXXXXXXXXXXXXXXXXXXXXXXX
VVVVVVVVVVVVVVVV	XXXXXXXXXXXXXXXXXXXXXXXXXXXXXXXXXXXXXX
intn/	XXXXXXXXXXXXXXXXX
Describe yourself:	3. Visitor activity:
isitor	a. Samping - developed campground
Camp host	 Camping – undeveloped campsite/wilderness
SFS employee	c. Day use area
Contractor	d. Hiking on maintained trail
v.l.	e. Other
Other	
Group size:3	

6. Location of encounter:		11. How did the bear react to you?
a. Airport Flat campground	o. Northshore RV campground	Weigher chased beer off. Did not really react
b. Angel Creek day use area	p. Pleasant campground	
c. Azalea Cove campground	q. Red Fir group campground	12. What did you do then?
d. Big Silver group campground	, r. Strawberry Point campground	Went back to Sleep
e. Camino Cove campground	s. Sunset campground/boat launch	
f. Fashoda campground	t. Union Valley bike trail	13. How did the bear react to your response?
(g). Gerle Creek campground complex	u. Wench Creek campground	
h. Ice House campground/	v. Wench Creek group campground	left and went to go tip over dimpskis
boat launch/day use area	w. West Point campground/boat launch	
i. Jones Fork campground	x. Wolf Creek campground	14. How close did you come to the bear (how many feet)?
j. Junction Reservoir boat launch	y. Wolf Creek group campground	100
k. Lone Rock campground	z. Yellowjacket campground/boat launch	
I. Loon Lake campground/boat ramp	Other	15. Was human food present?
m. Loon Lake chalet		a Food not in bear resistant container d. Food hung in tree
n. Northshore campground		b. Food in bear resistant container e. No food present - in base in container container e. No food present - in base in container container e. No food present - in base in container container e. No food present - in base in container container container e. No food present - in base in container
7. Number and description of bea	ars (how many, what color, size, adult or cub, sex?):	c. Food odor only f. Unknown
1 Lurge		16. Did the bear eat any human food?
	_	a. No byes (what?) Brand roll
8. Did the bear(s) harm anyone	e?	c. Unknown
(a. Nb b. Yes* (describe)		17 Did the been demonstrated
		17. Did the bear damage property? a. No b. Yes (fist property and estimate costs) driver Side Car window
9. What were you doing before	e you saw the bear?	a. No. b. restlist property and estimate costs) Wilver Side (27 Winds)
Speping		18. Details of bear-human interaction (optional):
10. What was the bear doing v	vhen you first saw it?	
Smashing my cor w	indon	
<i>'</i>	with the bear or a bear was harmed in the incident,	
, ,	r and California Department of Fish and Wildlife.	
	·	





Report collected by:	(USFS/camp host)
Report conected by.	(USI 3/Camp Host)
Date:	



Bear Management Monitoring Crystal Basin Recreation Area



1. Person(s) involved:xxxx	XXXXXXXXXXXXXXXXXXXXXXXXXXXXXXXXXXXXXXX
NameXXXXXXXXXXXXXXXXXXXXXXXXXXXXXXXXXXXX	1
XXXXXXXXXXXXXXXXXXXXXXXXXXXXXXXXXXXXXXX	XXXXXXXXXXXXXXXXXXXXXXXXXXXXXXXXXXXXXXX
AddressXXXXXXXXXXXXXXXXXXXXXXXXXXXXXXXXXX	XXXXXXXXXXXXXXXXXXXXXXXXXXXXXXXXXXXXXXX
City: XXXXXXXXXXXXXXXX	XXXXXXXXXXXXXXXXXXXXXXXXXXXXXXXXXXXXXX
Zip code: XXXXXXXXXXXXXXXXXXXXXXXXXXXXXXXXXXXX	CXXXXXXXXXXXXXXXXXXXXXXXXXXXXXXXXXXXXX
XXXXXXXXXXXXXXXXXXXXXXXXXXXXXXXXXXXXXX	XXXXXXXXXXXXXXXXXXXXXXXXXXXXXXXXXXXXXXX
2. Describe yourself:	3. Visitor activity:
a. Visitor	a. Camping – developed campground
b. Camp host	b. Camping - undeveloped campsite/wilderness
c. USFS employee	c. Day use area
d. Contractor	d. Hiking on maintained trail
e. Other	e. Other
4. Group size:	
(number of people who encounte	red the bear)
5. Time of encounter: Month	Day: 24: Year: 2017 Time: 10 am/mm

6. Location of encounter:		11. How did the bear react to you?
a. Airport Flat campground	o. Northshore RV campground	At Rich he just lasted and new pools to
b. Angel Creek day use area	p. Pleasant campground	
c. Azalea Cove campground	q. Red Fir group campground	12. What did you do then?
d. Big Silver group campground	r. Strawberry Point campground	Grabbed pots a pone, boursed from and ran it he
e. Camino Cove campground	s. Sunset campground/boat launch	to came all
f. Fashoda campground	t. Union Valley bike trail	13. How did the bear react to your response?
G) Gerle Creek campground complex	u. Wench Creek campground	
h. Ice House campground/	v. Wench Creek group campground	te com awarda
boat launch/day use area	w. West Point campground/boat launch	
i. Jones Fork campground	x. Wolf Creek campground	14. How close did you come to the bear (how many feet)?
j. Junction Reservoir boat launch	y. Wolf Creek group campground	60 Cd. (side 7 adas is trash can loca
k. Lone Rock campground	z. Yellowjacket campground/boat launch	1 1 1 1 1 1 1 1 1 1 1 1 1 1 1 1 1 1 1
I. Loon Lake campground/boat ramp	Other	15. Was human food present?
m. Loon Lake chalet		a. Food not in bear resistant container d. Food hung in tree
n. Northshore campground		(b) Food in bear resistant containere. No food present
7 Number and description of be	ears (how many, what color, size, adult or cub, sex?):	c. Food odor only f. Unknown
Lark Brown +	g (twice the size of Sould so)	16. Did the bear eat any human food?
		a. No b. Yes (what?)
8. Did the bear(s) harm anyor	ne?	c. Unknown
(a.)No b. Yes* (describe)		17. Did the bear damage property?
"Vigital"		à No b. Yes (list property and estimate costs)
9. What were you doing befo	re you saw the bear?	Zas NO D. Tes (list property and estimate costs)
Sitting by fire		18. Details of bear-human interaction (optional):
Q /		Big 17 He than come book in 10 min later
10. What was the bear doing	when you first saw it?	
He troops ever lorge 1	(syd)) track ear and was eating trask.	in a after earling trosh that we
		from BBR ungernord.
	r with the bear or a bear was harmed in the incident,	to the second se
please report to the USFS Rang	er and California Department of Fish and Wildlife.	
		<u>!</u>





For office use only:	
Report collected by:	(USFS/camp host)
Date:	



Bear Management Monitoring Crystal Basin Recreation Area



dress: XXXXXXXXXXXXXXXXXXXXXXXXXXXXXXXXXXX	XXXXXXXXXXXXXXXXXXXXXXXXXXXXXXXXXXXXXXX
KKKKKKKKKKKKKKKKKKKKKKKKKKKKKKKKKKKKKK	XXXXXXXXXXXXXXXXXXXXXXXXXXXXXXXXXXXXXXX
	XXXXXXXXXXXXXXXXXXXXXXXXXXXXXXXXXXXXXXX
untry:	XXXXXXXXXXXXXXXXXXXXXXXXXXXXXXXXXXXXXXX
XXXXXXXXXXXXXXXXXXXXXXXXXXXXXXXXXXXXXXX	XXXXXXXXXXXXXXXXXXXXXXXXXXXXXXXXXXXXXXX
Describe yourself:	3. Visitor activity:
isitor	(a. Camping – developed campground
Camp host	b. Camping – undeveloped campsite/wilderness
SFS employee	CDay use area
Contractor	d. Hiking on maintained trail
Other	_ Sther _ Shiry
	2
Group size:	

6. Location of encounter:		11. How did the bear react to you?
a. Airport Flat campground	o. Northshore RV campground	Scorles
b. Angel Creek day use area	p. Pleasant campground	
c. Azalea Cove campground	q. Red Fir group campground	12. What did you do then?
d. Big Silver group campground	r. Strawberry Point campground	tuened on vehicle Alasan Flashed lights
e. Camino Cove campground	s. Sunset campground/boat launch	Lockwas and Device to Miles I will have ident
f. Fashoda campground	t. Union Valley bike trail	13. How did the bear react to your response?
g. Gerle Creek campground complex	u. Wench Creek campground	
h. Ice House campground/	v. Wench Creek group campground	Man
boat launch/day use area	w. West Point campground/boat launch	
i. Jones Fork campground	x. Wolf Creek campground	14. How close did you come to the bear (how many feet)?
j. Junction Reservoir boat launch	y. Wolf Creek group campground	15-20 Dest
k. Lone Rock campground	z. Yellowjacket campground/boat launch	D-50 -551
I. Loon Lake campground/boat ramp	Other	15. Was human food present?
m. Loon Lake chalet		a. Food not in bear resistant container d. Food hung in tree
n. Northshore campground		(b. Food in bear resistant container e. No food present
		c. Food odor only f. Unknown
7. Number and description of be	ars (how many, what color, size, adult or cub, sex?):	the desirent of the second of
12 11 all a	edicasiones (a) twans made	14 Did the hear est and home of 5 and 2
THE DIACK WAY	400 mars (2 300 000 10)	16. Did the bear eat any human food?
8. Did the bear(s) harm anyone	2	a)No b. Yes (what?)
~	••	C. OHKHOWI
a. No b. Yes* (describe)		17. Did the bear damage property?
Harrison and the state of the state of		a. No (b. Yes (list property and estimate costs) Luches our dung son
What were you doing before	e you saw the bear?	
reagtest parity		18. Details of bear-human interaction (optional):
2		
10. What was the bear doing v	when you first saw it?	
storaust unisper	s grown sec	
	with the bear or a bear was harmed in the incident,	
	r and California Department of Fish and Wildlife.	
		and the same of th
_		



Report collected by:	(USFS/camp host
Report collected by.	(OSF 3/ Camp nost
Date:	



Bear Management Monitoring Crystal Basin Recreation Area



Name: XXXXXXXXXXXXXXXXXXXXXXXXXXXXXXXXXXXX	XXXXXXXXXXXXXXXXXXXXXXXXXXXXXXXXXXXXXX
Addre XXXXXXXXXXXXXX	XXXXXXXXXXXXXXXXXXXXXXXXXXXXXXXXXXXXXXX
City: XXXXXXXXXXXXXXXXXXXXXXXXXXXXXXXXXXXX	XXXXXXXXXXXXXXXXXXXXXXXXXXXXXXXXXXXXXXX
XXXXXXXXXXXXXX	XXXXXXXXXXXXXXXXXXXXXXXXXXXXXXXXXXXXXX
XXXXXXXXXXXXXXXXXXXXXXXXXXXXXXXXXXXXXXX	XXXXXXXXXXXXXXXXXXXXXXXXXXXXXXXXXXXXXXX
Countr XXXXXXXXXXXXX	XXXXXXXXXXXXXXXXXXXXXX
2. Describe yourself:	3. Visitor activity:
Visitor	(a) Camping – developed campground
o. Camp host	b. Camping – undeveloped campsite/wilderness
c. USFS employee	c. Day use area
d. Contractor	d. Hiking on maintained trail
e. Other	e. Other
c. Other	
4. Group size:	

6. Location of encounter:		11. How did the bear react to you?	
a. Airport Flat campground	o. Northshore RV campground	IT TAON	
o. Angel Creek day use area	p. Pleasant campground		
c. Azalea Cove campground	q. Red Fir group campground	12. What did you do then?	
d. Big Silver group campground	r. Strawberry Point campground	WATCH	
e. Camino Cove campground	s. Sunset campground/boat launch		
. Fashoda campground	t. Union Valley bike trail	13. How did the bear react to your response?	
Gerle Creek campground complex	u. Wench Creek campground		
n. Ice House campground/	v. Wench Creek group campground	IT BAN	_
boat launch/day use area	w. West Point campground/boat launch		
. Jones Fork campground	x. Wolf Creek campground	14. How close did you come to the bear (how many feet)?	
. Junction Reservoir boat launch	y. Wolf Creek group campground	40	
k. Lone Rock campground	z. Yellowjacket campground/boat launch		-
. Loon Lake campground/boat ramp	Other	15. Was human food present?	
m. Loon Lake chalet		a. Food not in bear resistant container d. Food hung in tree	
n. Northshore campground		b. Food in bear resistant container e. No food present	
		(c.)Food odor only f. Unknown	
/. Number and description of bea	ars (how many, what color, size, adult or cub, sex?):		
ı		16. Did the bear eat any human food?	
		(a) No b. Yes (what?)	
3. Did the bear(s) harm anyone	?	c. Unknown	
a. No b. Yes* (describe)			
		17. Did the bear damage property?	
9. What were you doing before	a vou saw the hear?	(a)No b. Yes (list property and estimate costs)	
- 10			
7.1.1.1.1.1.1.1.1.1.1.1.1.1.1.1.1.1.1.1	BEER BY THE CAMPFIRE	18. Details of bear-human interaction (optional):	
10. What was the bear doing v	•		
GOING TH	HROUGH ANOTHER CAMPS ICECHEST		_
If there was a physical encounter	with the bear or a bear was harmed in the incident,		_
	and California Department of Fish and Wildlife.		•
	•		





Report collected by:	(USFS/camp host
Date:	



Bear Management Monitoring Crystal Basin Recreation Area



ity: XXXXXXXXXXXXXXXXXXXXXXXXXXXXXXXXXXXX	XXXXXXXXXXXXXXXXXXXXXXXXXXXXXXXXXXXXXXX
ΛΛΛΛΛΛΛΛΛΛΛΛΛΛΛΛΛΛΛ	VVVVVVVVVVVVVVVVVVVVVVVV
P COCKYXXXXXXXXXXXXXXXXXXXXXXXXXXXXXXXXXXX	**************************************
	XXXXXXXXXXXXXXXXX
	XXXXXXXXXXXXXXXXX
. Describe yourself:	3. Visitor activity:
)Visitor (a Camping – developed campground
	b. Camping – undeveloped campsite/wilderness
USFS employee	c. Day use area
Contractor	d. Hiking on maintained trail
Other	e. Other

6. Location of encounter:		11. How did the bear react to you?
a. Airport Flat campground b. Angel Creek day use area c. Azalea Cove campground d. Big Silver group campground e. Camino Cove campground f. Fashoda campground g. Gerle Creek campground complex h. Ice House campground/ boat launch/day use area i. Jones Fork campground j. Junction Reservoir boat launch k. Lone Rock campground l. Loon Lake campground l. Loon Lake chalet n. Northshore campground 7. Number and description of beautiful control of the contro	o. Northshore RV campground p. Pleasant campground q. Red Fir group campground r. Strawberry Point campground s. Sunset campground/boat launch t. Union Valley bike trail u. Wench Creek campground v. Wench Creek group campground w. West Point campground/boat launch x. Wolf Creek campground y. Wolf Creek group campground z. Yellowjacket campground/boat launch Other	12. What did you do then? NA 13. How did the bear react to your response? NA 14. How close did you come to the bear (how many feet)? NA 15. Was human food present? a. Food not in bear resistant container d. Food hung in tree b. Food in bear resistant container e. No food present c. Food odor only 16. Did the bear eat any human food? a. No b. Yes (what?)
8. Did the bear(s) harm anyone	9?	(c) Unknown
* If there was a physical encounter		17. Did the bear damage property? (a) No b. Yes (list property and estimate costs) 18. Details of bear-human interaction (optional): (A) No b. Yes (list property and estimate costs) (b) No b. Yes (list property and estimate costs) (c) No b. Yes (list property and estimate costs)





Report collected by:	(USFS/camp host)
Date:	



Bear Management Monitoring Crystal Basin Recreation Area

1. Person(s) involved: XXXX	XXXXXXXXXXXXXXXXXXXXXXXXXXXXXXXXXXXXXX
NameXXXXXXXXXXXXXXX	XXXXXXXXXXXXXXXXXXXXXXXXXXXXXXXXXXXXXXX
Address: XXXXXXXXXXXXXXXXXXXXXXXXXXXXXXXXXXX	XXXXXXXXXXXXXXXXXXXXXXXXXXXXXXXXXXXXXXX
XXXXXXXXXXXXXXXXXXXXXXXXXXXXXXXXXXXXXXX	XXXXXXXXXXXXXXXXXXXXXXXXXXXXXXXXXXXXXXX
	XXXXXXXXXXXXXXXXXXXXXXXXXXXXXXXXXXXXXXX
Zip coxXXXXXXXXXXXXXXXXXXXXXXXXXXXXXXXXXXXX	XXXXXXXXXXXXXXXXXXXXXXXXXXXXXXXXXXXXXXX
XXXXXXXXXXXXXXXX	XXXXXXXXXXXXXXXXXXXXXXXXXXXXXXXXXXXXXXX
Country	**************************************
2. Describe yourself:	3. Visitor activity:
a) Visitor	a. Camping – developed campground
b. Camp host	b. Camping – undeveloped campsite/wilderness
c. USFS employee	c. Day use area
d. Contractor	d. Hiking on maintained trail
e. Other	e. Other
4. Group size:	
(number of people who encounte	red the bear)
5. Time of encounter: Month	11 10 17 7:11-7

6. Location of encounter:	
a. Airport Flat campground	o. Northshore RV campground
b. Angel Creek day use area	p. Pleasant campground
c. Azalea Cove campground	q. Red Fir group campground
d. Big Silver group campground	r. Strawberry Point campground
e. Camino Cove campground	s. Sunset campground/boat launch
f. Fashoda campground	t. Union Valley bike trail
g. Gerle Creek campground complex	u. Wench Creek campground
h. Ice House campground/	v. Wench Creek group campground
boat launch/day use area	w. West Point campground/boat launch
i. Jones Fork campground	x. Wolf Creek campground
j. Junction Reservoir boat launch	y. Wolf Creek group campground
k. Lone Rock campground	z. Yellowjacket campground/boat launch
I. Loon Lake campground/boat ramp	Other
m. Loon Lake chalet	Y-1/10 -
n. Northshore campground	
7. Number and description of bea	ARS (how many, what color, size, adult or cub, sex?): A DULT.
8. Did the bear(s) harm anyone	?
a. No b. Yes* (describe)	
9. What were you doing before	e you saw the bear?
Slee przy	
10. What was the bear doing v	when you first saw it?
Enthing	

11. How did the bear react to you?
- ran nury
12. What did you do then?
nothing
13. How did the bear react to your response?
fan away
14. How close did you come to the bear (how many feet)?
15. Was human food present?
a. Food not in bear resistant container d. Food hung in tree
b. Food in bear resistant container (e. No food present
c. Food odor only f. Unknown
16. Did the bear eat any human food? a No b. Yes (what?) c. Unknown
17. Did the bear damage property? a. No b. Yes (list property and estimate costs)
18. Details of bear-human interaction (optional):
HEARD LUTS OF NOISE, LOOKED OUTSIDE & SAN
1 - 70 0 1 1 1 1 1 1 1 1 1 1 1 1 1 1 1 1 1



^{*} If there was a physical encounter with the bear or a bear was harmed in the incident, please report to the USFS Ranger and California Department of Fish and Wildlife.



Report collected by:	(USFS/camp host)
noport concetted by.	(031 37 cam 5 11035)
Date:	



Bear Management Monitoring Crystal Basin Recreation Area




	CXXXXXXXXXXXXXXXXXXXXXXXXXXXXXXXXXXXXX
XXXXXXXXXXXXXXXXXXXXXXXXXXXXXXXXXXXXXX	XXXXXXXXXXXXXXXXXXXXXXXXXXXXXXXXXXXXXXX
XXXXXXXXXXXXXXXXXXXXXXXXXXXXXXXXXXXXXXX	XXXXXXXXXXXXXXXXXXXXXXXXXXXXXXXXXXXXXX
ip coxxxxxxxxxxxx	XXXXXXXXXXXXXXXXXXXXXXXXXXXXXXXXXXXXXXX
CountXXXXXXXXXXXXXXXXXXXXXXXXXXXXXXXXXXXX	XXXXXXXXXXXXXXXXXXXXXXXXXXXXXXXXXXXXXXX
2. Describe yourself:	3. Visitor activity:
Visitor	Camping – developed campground
. Camp host	b. Camping – undeveloped campsite/wilderness
. USFS employee	c. Day use area
d. Contractor	d. Hiking on maintained trail
e. Other	e. Other

6. Location of encounter:	
a. Airport Flat campground	o. Northshore RV campground
b. Angel Creek day use area	p. Pleasant campground
c. Azalea Cove campground	q. Red Fir group campground
d. Big Silver group campground	r. Strawberry Point campground
e. Camino Cove campground	s. Sunset campground/boat launch
f. Fashoda campground	t. Union Valley bike trail
GGerle Creek campground complex	u. Wench Creek campground
h. Ice House campground/	v. Wench Creek group campground
boat launch/day use area	w. West Point campground/boat launch
i. Jones Fork campground	x. Wolf Creek campground
j. Junction Reservoir boat launch	y. Wolf Creek group campground
k. Lone Rock campground	z. Yellowjacket campground/boat launch
l. Loon Lake campground/boat ramp	Other
m. Loon Lake chalet	
n. Northshore campground	
	(how many, what color, size, adult or cub, sex?):
Sadult running	1 maybe 2 a) 12:32 pm
Gadult running	
8. Did the bear(s) harm anyone	?
a.No b. Yes* (describe)	
What were you doing before	you saw the bear?
(1st) walking to tent-ran b	schinding (2nd/sleeping intent
	3000

* If there was a physical encounter with the bear or a bear was harmed in the incident, please report to the USFS Ranger and California Department of Fish and Wildlife.

Breaking into car

10) What was the bear doing when you first saw it?



How did the bear react to you and ran off after banging pots \$ poins

d. Food hung in tree

e. No food present

f. Unknown

(2nd) ran away after hittiled banging pols.

in car -> wildows cracked

12 What did you do then?

Kept running

15. Was human food present? (a)Food not in bear resistant container

16. Did the bear eat any human food?

17. Didethe bear damage property? a. No (b. Yes) (list property and estimate costs)

making mise 3 windows damage

18. Details of bear-human interaction (optional):

1st encounter-bear was running past

b. Food in bear resistant container

c. Food odor only

a. No b. Yes (what?) c. Unknown

13. How did the bear react to your response?

6-8 fect ran behind me

14. How close did you come to the bear (how many feet)?



JSFS/camp host)



Bear Management Monitoring Crystal Basin Recreation Area



. Person(s) involved; XXX	XXXXXXXXXXXXXXXXXXXXXXXXXXXXXXXXXXXXXXX
lame: XXXXXXXXXXXXXXX	XXXXXXXXXXXXXXXXXXXXXXXXXXXXXXXXXXXXXXX
XXXXXXXXXXXXXXXX	XXXXXXXXXXXXXXXXXXXXXXXXXXXXXXXXXXXXXXX
XXXXXXXXXXXXXX	XXXXXXXXXXXXXXXXXXXXXXXXXXXXXXXXXXXXXXX
· · · · · · · · · · · · · · · · · · ·	
D COCXXXXXXXXXXXXXXXXXXXXXXXXXXXXXXXXXXX	XXXXXXXXXXXXXXXXXXXXXXXXXXXXXXXXXXXXXXX
XXXXXXXXXXXXXX	XXXXXXXXXXXXXXXXXXXXXXXXXXXXXXXXXXXXXXX
ountry	XXXXXXXXXXXXXXXXXXXXXXXXXXXXXXXXXXXXXXX
. Describe yourself:	3. Visitor activity:
Visitor	a, Camping – developed campground
Camp host	b. Camping – undeveloped campsite/wilderness
USFS employee	c. Day use area
Contractor	d. Hiking on maintained trail
Other	e. Other
. Group size:	
umber of people who encounted	
	h: _6_ Day: 10_ Year: 20[7Time: 7:00 am/pr
. Time of effcounter. Mont	in Day. 1 real Infle am/pr

6. Location of encounter:		11. How did the bear react to you?
a. Airport Flat campground	o. Northshore RV campground	I said "Hello" of it meand tred down to the crock
b. Angel Creek day use area	p. Pleasant campground	ful the others, de
Azalea Cove campground	q. Red Fir group campground	12. What did you do then?
d. Big Silver group campground	r. Strawberry Point campground	Just watched
e. Camino Cove campground	s. Sunset campground/boat launch	Jost court new
f. Fashoda campground #39	t. Union Valley bike trail	13. How did the bear react to your response?
g. Gerle Creek campground complex	u. Wench Creek campground	
. Ice House campground/	v. Wench Creek group campground	It looked at me tot the led away
boat launch/day use area	w. West Point campground/boat launch	
i. Jones Fork campground	x. Wolf Creek campground	14. How close did you come to the bear (how many feet)?
. Junction Reservoir boat launch	y. Wolf Creek group campground	about 30 feet
k. Lone Rock campground	z. Yellowjacket campground/boat launch	about 30 ree!
. Loon Lake campground/boat ramp	Other	15. Was human food present?
m. Loon Lake chalet		a. Food not in bear resistant container d. Food hung in tree
n. Northshore campground		b. Food in bear resistant container 6. No food present
		c. Food odor only f. Unknown
Number and description of bea	ars (how many, what color, size, adult or cub, sex?):	c. rood oddr only
1. 1,000 u. 2 2-5-3	fr@sloulder; adult; sex unknown	16. Did the bear eat any human food?
1000	113	a. No b. Yes (what?)
8. Did the bear(s) harm anyone	e?	c. Unknown
a. No b. Yes* (describe)		
a. No b. fes" (describe)		17. Did the bear damage property?
0 \M/b = 4 = 1 = 1 = 1 = 1 = 1 = 1		a. No b. Yes (list property and estimate costs)
9. What were you doing before		
reading + druk	ing coffee	18. Details of bear-human interaction (optional):
		The bear was in a neighboring site where the campers
10. What was the bear doing v	when you first saw it?	
meandering from	another campsite	were yelling. I turned around to see the bear calu
* If there was a physical encounter	with the bear or a bear was harmed in the incident,	turned walked down the bank, govoss the cre
	r and California Department of Fish and Wildlife.	torated walked down the bank, govoss the cre
1	o entre carretara a altantinos de artigina de la carretara de	the they cide autof cite
		to tup The a



Depart collegeed by	(1)555/
Report collected by:	(USFS/camp host)
Date:	



Bear Management Monitoring Crystal Basin Recreation Area



City:	State:
Zip code:	Phone:
Country: EL Dorado	
2 Describe consult	2 Material and the
2. Describe yourself:	3. Visitor activity:
a.Visitor	a. Camping – developed campground
b. Camp host	b. Camping – undeveloped campsite/wilderness
c. USFS employee d. Contractor	 c. Day use area d. Hiking on maintained trail
e. Other	e. Other
4. Group size: 30	

6. Location of encounter:				
a. Airport Flat campground	o. Northshore RV campground			
b. Angel Creek day use area	p. Pleasant campground			
c. Azalea Cove campground	q. Red Fir group campground			
d. Big Silver group campground	r. Strawberry Point campground			
e. Camino Cove campground	s. Sunset campground/boat launch			
f. Fashoda campground	t. Union Valley bike trail			
g. Gerle Creek campground complex	u. Wench Creek campground			
h. Ice House campground/	v. Wench Creek group campground			
boat launch/day use area	w. West Point campground/boat launch			
i. Jones Fork campground	x. Wolf Creek campground			
j. Junction Reservoir boat launch	y. Wolf Creek group campground			
k. Lone Rock campground	z. Yellowjacket campground/boat launch			
I. Loon Lake campground/boat ramp	Other			
m. Loon Lake chalet				
n. Northshore campground				
	ars (how many, what color, size, adult or cub, sex?): Rest பかんむのセツ			
,				
8. Did the bear(s) harm anyone	· :			
a(No)b. Yes* (describe)				
9. What were you doing before you saw the bear?				
CAMPFIRE, NOISE of Dumpster Theo				
	DVER			
10. What was the bear doing when you first saw it?				
wandersing through camparounds				
-	with the bear or a bear was harmed in the incident,			
	and California Department of Fish and Wildlife.			
production and series manager	22			
:				

11. How did the bear react to you?
12. What did you do then? igword him, went Back to CAmpfine
13. How did the bear react to your response?
HAKWON UNKADWA
14. How close did you come to the bear (how many feet)?
 15. Was human food present? a. Food not in bear resistant container b. Food in bear resistant container c. Food odor only d. Food hung in tree e. No food present f. Unknown
16. Did the bear eat any human food? a. No b. Yes (what?) C. Unknown
17. Did the bear damage property? a. No byes (list property and estimate costs) over turn Dump stere
18. Details of bear-human interaction (optional):
ONE person Actually SAW the bear and
as far as we know bear was not
as far as we know bear was not aggressive Towards people, but we stayed wear camp fire and did not make any effort To interaction with pavingal or chase him
mot make any effort To interact
with pavingal or chase him
Andy!



0 11	416564
Report collected by:	(USFS/camp host)
Date:	



Bear Management Monitoring Crystal Basin Recreation Area



Use a separate form for each individual incident. For example, if the same bear enters two campsites while people are present, a person from each campsite should report the specifics of their encounter. Give completed forms to campground hosts. If your recreation site has no host, forms should be placed in the appropriate receptacle at the site or dropped off at the Crystal Basin Information Station on Ice House Road between Ice House Reservoir and Union Valley Reservoir. Forms also can be dropped off at the Pacific Ranger Station at 7887 Highway 50, Pollock Pines, CA 95726.

. Person(s) involved:	
ame:	XXXXXXXXXXXXXXXXXXXXXXXXXXXXXXXXXXXXXX
ddrawydd ddrawyd ddrawydd ddrawydd ddrawydd ddrawydd ddrawydd ddrawydd ddrawydd ddrawydd ddrawyd ddrawyd ddrawydd ddrawyd ddrawyd ddrawydd ddrawyd ddrawyd ddrawyd ddrawyd ddrawyd ddraw	********
ity: XXXXXXXXXXXXXXXXXXXXXXXXXXXXXXXXXXXX	XXXXXXXXXXXXXXXXXXXXXXXXXXXXXXXXXXXXXXX
XXXXXXXXXXXXXXXXXXXXXXXXXXXXXXXXXXXXXXX	XXXXXXXXXXXXXXXXXXXXXXXXXXXXXXXXXXXXXXX
p code: Multi-	no. 7 19-130-95 1X
p code XXXXXXXXXXXXXXXXX	XXXXXXXXXXXXXXXXXXXXXXXXXXXXXXXXXXXXXX
p code XXXXXXXXXXXXXXXXX	XXXXXXXXXXXXXXXXXXXXXXXXXXXXXXXXXXXXXX
p code XXXXXXXXXXXXXXXXX	XXXXXXXXXXXXXXXXXXXXXXXXXXXXXXXXXXXXXX
p code: XXXXXXXXXXXXXXXXXXXXXXXXXXXXXXXXXXXX	XXXXXXXXXXXXXXXXXXXXXXXXXXXXXXXXXXXXXX
ountryXXXXXXXXXXXXXXXXXXXXXXXXXXXXXXXXXXXX	3. Visitor activity:
Describe yourself:	3. Visitor activity: a. Camping – developed campground
Describe yourself: Visitor Camp host - Gerle Creek	3. Visitor activity:
Describe yourself: Visitor Camp host - Gerle Creek USFS employee	3. Visitor activity: a. Camping – developed campground b. Camping – undeveloped campsite/wilderness c. Day use area
p code XXXXXXXXXXXXXXXXXXXXXXXXXXXXXXXXXXXX	3. Visitor activity: a. Camping – developed campground b. Camping – undeveloped campsite/wilderness

5. Time of encounter: Month: 5 Day: 18 Year 2017 Time: 5:00 am pm

6. Location of encounter:		į	11. How did the bear react to you?
a. Airport Flat campground	o. Northshore RV campground		ran back into trees
b. Angel Creek day use area	p. Pleasant campground		
c. Azalea Cove campground	q. Red Fir group campground		12. What did you do then?
d. Big Silver group campground	r. Strawberry Point campground		Slowed down-Kept driving
e. Camino Cove campground	s. Sunset campground/boat launch		
f. Fashoda campground	t. Union Valley bike trail		13. How did the bear react to your response?
g. Gerle Creek campground complex	u. Wench Creek campground		
h. Ice House campground/	v. Wench Creek group campground		
boat launch/day use area	w. West Point campground/boat launch		14 Have along did you come to the book (bour many foot)?
i. Jones Fork campground j. Junction Reservoir boat launch	x. Wolf Creek campground y. Wolf Creek group campground		14. How close did you come to the bear (how many feet)?
k. Lone Rock campground	z. Yellowjacket campground/boat launch		50 yards
I. Loon Lake campground/boat ramp	Other Ice House Rd - 2miles	:	·
m. Loon Lake chalet	votore entrance to		15. Was human food present?
n. Northshore campground	before entrance to Loon Lake		a. Food not in bear resistant container d. Food hung in tree
The termination of the terminati			b. Food in bear resistant container (e) No food present c. Food odor only f. Unknown
7. Number and description of bea	ars (how many, what color, size, adult or cub, sex?):		c. Food odor only
One-FYTRA LARGE	- dark brown - adult		16. Did the bear eat any human food?
			(á.)No b. Yes (what?)
8. Did the bear(s) harm anyone	e?		c. Unknown
a. No b. Yes* (describe)			
			17. Did the bear damage property?
9. What were you doing before	e you saw the bear?	i	(a.)No b. Yes (list property and estimate costs)
driving	•	Se man	18. Details of bear-human interaction (optional):
10. What was the bear doing v	vhen you first saw it?		
crossing the roo	rd		
	with the bear or a bear was harmed in the incident,		
	r and California Department of Fish and Wildlife.	1	
	•		_





Report collected by:	(USFS/camp host
Date:	



Bear Management Monitoring Crystal Basin Recreation Area



	XXXXXXXXXXXXXXXXXXXXXXXXXXXXXXXXXXXXXX
ty: XXXXXXXXXXXXX	XXXXXXXXXXXXXXXXXXXXXXXXXXXXXXXXXXXXXXX
	XXXXXXXXXXXXXXXXXXXXXXXXXXXXXXXXXXXXXX
ountry:	XXXXXXXXXXXXXXXXXXXXXXXXXXXXXXXXXXXXXXX
. Describe yourself:	3. Visitor activity:
Visitor	(a) Camping – developed campground
. Camp host	b. Camping – undeveloped campsite/wilderness
USFS employee	c. Day use area
. Contractor	d. Hiking on maintained trail
Other	e. Other
7	
. Group size:	
. Group size:	

6. Location of encounter:		11. How did the bear react to you?
a. Airport Flat campground	o. Northshore RV campground	van off when we made noise from Inside our
b. Angel Creek day use area	p. Pleasant campground	Popup trailer
c. Azalea Cove campground	q. Red Fir group campground	12. What did you do then?
d. Big Silver group campground	r. Strawberry Point campground	Count outside to see area/campsite
e. Camino Cove campground	s. Sunset campground/boat launch	
f. Fashoda campground	t. Union Valley bike trail	13. How did the bear react to your response?
g. Gerle Creek campground complex	Wench Creek campground Site 60	·
h. Ice House campground/	v. Wench Creek group campground	was gone.
boat launch/day use area	w. West Point campground/boat launch	
i. Jones Fork campground	x. Wolf Creek campground	14. How close did you come to the bear (how many feet)?
j. Junction Reservoir boat launch	y. Wolf Creek group campground	cooler the bear broke into was under our camper.
k. Lone Rock campground	z. Yellowjacket campground/boat launch	and the our profes into payer order our campor.
I. Loon Lake campground/boat ramp	Other	15. Was human food present?
m. Loon Lake chalet		a)Food not in bear resistant container d. Food hung in tree
n. Northshore campground		b. Food in bear resistant container e. No food present
		c. Food odor only f. Unknown
7. Number and description of be	ears (how many, what color, size, adult or cub, sex?):	
Didn't see the bear	<i></i>	16. Dig the bear eat any human food?
8. Did the bear(s) harm anyon		a. No (b.)Yes (what?) MUFANS (blueberry) c. Unknown Cinnamin RONS
a.]No b. Yes* (describe)		
		17. Did the bear damage property?
9. What were you doing before	e you saw the bear?	(a) No b. Yes (list property and estimate costs)
Sleeping - heard	VI Strong	18. Details of bear-human interaction (optional):
Siconia viewa	TOWN CLEAN	None
10. What was the bear doing	when you first saw it?	NONE
we didn't see the	bear. Just paw prints on our	
* If there was a physical encounter please report to the USFS Range	with the bear or a bear was harmed in the incident, er and California Department of Fish and Wildlife.	
Coder Where	it state muffing comman rolls	
- my Mine	on cooler were already broken so was ow fault for leaving the ser out of one might, we put it in oxisis.	
1 05. Ci 42.	an more mark conforded Proken 20	
	was ow tault for leaving the	
	el out deliment la outition als	
	Track.	



For office use only:	
Report collected by:	(USFS/camp host)
Date:	



(number of people who encountered the bear)

BEAR ENCOUNTER FORM

Bear Management Monitoring Crystal Basin Recreation Area



1. Person(s) involved:	A Would	1
Name:ame\$	& Most Engal	rea
Address:		7/21
City:	State:	الو ا
Zip code:	Phone:	1
Country:		
Country: 2. Describe yourself:	3. Visitor activity:	
	3. Visitor activity: a. Camping – developed campground	
2. Describe yourself: a. Visitor b. Camp host	3. Visitor activity: a. Camping – developed campground b. Camping – undeveloped campsite/wilderness	> "
2. Describe yourself: a. Visitor b. Camp host c. USFS employee	3. Visitor activity: a. Camping – developed campground b. Camping – undeveloped campsite/wilderness c. Day use area	> "
2. Describe yourself: a. Visitor b. Camp host	3. Visitor activity: a. Camping – developed campground b. Camping – undeveloped campsite/wilderness	

6. Location of encounter:					
a. Airport Flat campground	o. Northshore RV campground				
b. Angel Creek day use area	p. Pleasant campground				
c. Azalea Cove campground	q. Red Fir group campground				
d. Big Silver group campground	r. Strawberry Point campground				
e. Camino Cove campground	s. Sunset campground/boat launch				
f. Fashoda campground	t. Union Valley bike trail				
g. Gerle Creek campground complex	u. Wench Creek campground				
h. Ice House campground/	v. Wench Creek group campground				
boat launch/day use area	w. West Point campground/boat launch				
i. Jones Fork campground	x. Wolf Creek campground				
j. Junction Reservoir boat launch	y. Wolf Creek group campground				
k. Lone Rock campground	z. Yellowjacket campground/boat launch				
I. Loon Lake campground/boat ramp	Other				
m. Loon Lake chalet					
n. Northshore campground					
7. Number and description of bea8. Did the bear(s) harm anyone	ars (how many, what color, size, adult or cub, sex?):				
a. No b. Yes* (describe)					
9. What were you doing before you saw the bear?					
10. What was the bear doing when you first saw it?					
	with the bear or a bear was harmed in the incident, and California Department of Fish and Wildlife.				







(11050)
(USFS/camp host)



Bear Management Monitoring Crystal Basin Recreation Area



1. Person(s) involved: Name: XXXXXXXXXXXXXXXXXXXXXXXXXXXXXXXXXXXX	XXXXXXXXXXXXXXXXXXXXXXXXXXXXXXXXXXXXXX
Address: XXXXXXXXXXXXXXX	XXXXXXXXXXXXXXXXXXXXXXXXXXXXXXXXXXXXXX
City: XXXXXXXXXXX	XXXXXXXXXXXXXXXXXXXXXXXXXXXXXXXXXXXXXX
Zip code:	XXXXXXXXXXXXXXXXXXXXXXXXXXXXXXXXXXXXXX
Country: XXXXXXXXXXXXXXXXXXXXXXXXXXXXXXXXXXXX	
out of the second of the secon	
2. Describe yourself:	3. Visitor activity:
a Visitor	a. Camping – developed campground
b. Camp host	b. Camping – undeveloped campsite/wilderness
c. USFS employee d. Contractor	c. Day use area
e. Other	d. Hiking on maintained trail e. Other <u>66Ne week TRACT</u>
c. Other	_ C. Other
4. Group size:	red the bear)

6. Location of encounter:		11. How did the bear react to you?
a. Airport Flat campground	o. Northshore RV campground	
b. Angel Creek day use area	p. Pleasant campground	
c. Azalea Cove campground	q. Red Fir group campground	12. What did you do then?
d. Big Silver group campground	r. Strawberry Point campground	
e. Camino Cove campground	s. Sunset campground/boat launch	
f. Fashoda campground	t. Union Valley bike trail	13. How did the bear react to your response?
g. Gerle Creek campground complex	u. Wench Creek campground	13. How did the bear react to your response:
h. Ice House campground/	v. Wench Creek group campground	
boat launch/day use area	w. West Point campground/boat launch	
i. Jones Fork campground	x. Wolf Creek campground	14. How close did you come to the bear (how many feet)?
j. Junction Reservoir boat launch	y. Wolf Creek group campground	
k. Lone Rock campground	z. Yellowjacket campground/boat launch	
I. Loon Lake campground/boat ramp	Other	15. Was human food present?
m. Loon Lake chalet		(a) Food not in bear resistant container d. Food hung in tree
n. Northshore campground		b. Food in bear resistant container e. No food present
		(a) Food not in bear resistant container b. Food in bear resistant container c. Food odor only clove food present c. Food odor only
7. Number and description of be	ears (how many, what color, size, adult or cub, sex?):	Clove
7		
		16. Did the bear eat any human food?
8. Did the bear(s) harm anyon	e?	a. No byes (what?) c. Unknown
		C. C.I.M. I
a. No b. fes" (describe)		17. Did the bear damage property?
0.14/1		a. No b. Yes (list property and estimate costs) Broke we my Touck
9. What were you doing before	e you saw the bear?	
		18. Details of bear-human interaction (optional):
Maria de la Carta de		
10. What was the bear doing	when you first saw it?	
		{
4.00		
	with the bear or a bear was harmed in the incident,	Entertainment of the second se
please report to the USFS Range	er and California Department of Fish and Wildlife.	



Clove BOX



For office use only:	
Report collected by: Pegg Westphal Date: 6-19-17 MON. Rec 53	(USFS/camp host)
ACRPORT FLAT CG	



Bear Management Monitoring Crystal Basin Recreation Area



Am

1. Person(s) involved:	
Name:	
Address:	28'0
City:	State:
Zip code: Phone:	
Country:	
2. Describe yourself:	3. Visitor activity:
a. Visitor b. Camp host c. USFS employee	 a. Camping – developed campground b. Camping – undeveloped campsite/wilderness c. Day use area
d. Contractor	d. Hiking on maintained trail
e. Other	e. Other
4. Group size: 15 / 6	moins 1-la
(number of people who encountered th	le bear)
5. Time of encounter: Month:	atheis Vear: Time: Arn am/pm

This was eight	next duor up to last	
6. Location of encounter:	+My) site NIAL SWEE . OU	11. How did the bear react to you?
a. Airport Flat campground	o. Northshore RV campground	Saared anah Good and lett
b. Angel Creek day use area	p. Pleasant campground	
c. Azalea Cove campground	q. Red Fir group campground	12. What did you do then?
d. Big Silver group campground	r. Strawberry Point campground	Started auct Harrisont back to box
e. Camino Cove campground	s. Sunset campground/boat launch	Miga that to the following the first
f. Fashoda campground	t. Union Valley bike trail	13. How did the bear react to your response?
g. Gerle Creek campground complex	u. Wench Creek campground	
h. Ice House campground/	v. Wench Creek group campground	Nover came back I think
boat launch/day use area	w. West Point campground/boat launch	
i. Jones Fork campground	x. Wolf Creek campground	14. How close did you come to the bear (how many feet)?
j. Junction Reservoir boat launch	y. Wolf Creek group campground	1) top t
k. Lone Rock campground	z. Yellowjacket campground/boat launch	12101
l. Loon Lake campground/boat ramp	Other Gerle Cr. Usinsel dien	15. Was human food present? Food tube w/Lid5
m. Loon Lake chalet	5. OF AFCG	a. Food not in bear resistant container d. Food hung in tree
n. Northshore campground		b. Food in bear resistant container e. No food present
		c. Food odor only f. Unknown
Number and description of bea	ars (how many, what color, size, adult or cub, sex?):	i. Children
2 Boan Drack	BROWN	16. Did the bear eat any human food? and right muffing CC
V Com		a. No b. Yes (what?) All Dry food crackers Smore stuff
8. Did the bear(s) harm anyone	?	- United States
a. No b. Yes* (describe)		Bowlchroken salad from
a. No b. les (describe)	V U	17. Did the bear damage property?
O What ware you doing hafe re		a. No b. Yes (list property and estimate costs)
9. What were you doing before	you saw the bear?	
Slepingwo	oke up to pec	18. Details of bear-human interaction (optional):
40 144	, V	My Daughter had to see so told her to get out of see
10. What was the bear doing w	/hen you first saw it?	Maria Arma Land Tag Culation have Starting
eating our D	sy tood in tubs	near Cardook In a suburban. She went and
* If there was a physical encounter v	with the bear or a bear was harmed in the incident,	The plan glab tub of chicken saled and pan area
	and California Department of Fish and Wildlife.	



For office use only:		0.0
Report collected by:	+	(USFS/camp host)
Date:		
(4)		



1. Person(s) involved:

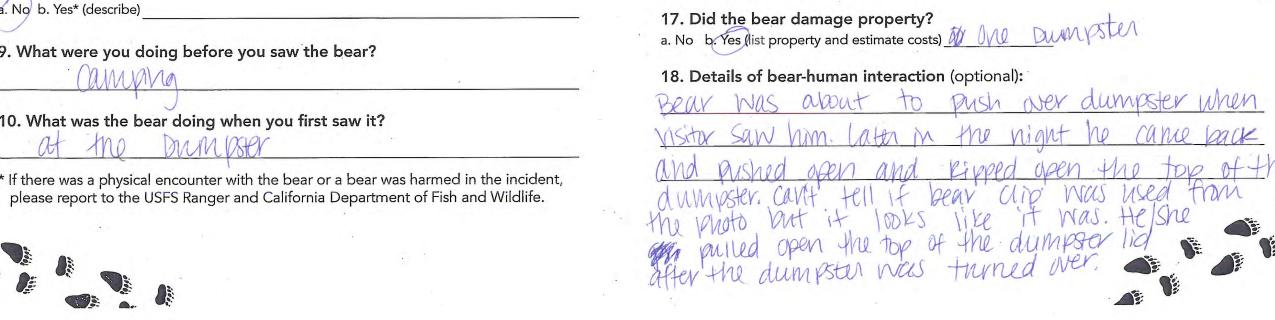
BEAR ENCOUNTER FORM

Bear Management Monitoring Crystal Basin Recreation Area



Address:	CON BELLING
City:	State:
Zip code:	Phone:
Country:	
2. Describe yourself:	3. Visitor activity:
a. Visitor	a. Camping – developed campground
b. Camp host	b. Camping – undeveloped campsite/wilderness
č. USFS employee	c. Day use area
d. Contractor	d. Hiking on maintained trail
e. Other	e. Other
4. Group size:	
(number of people who encount	
	a a 2017 10.
5. Time of encounter: Mon	th: Day: Year: Time: an

6. Location of encounter:		11. How did the bear react to you?
a. Airport Flat campground b. Angel Creek day use area c. Azalea Cove campground d. Big Silver group campground e. Camino Cove campground f. Fashoda campground g. Gerle Creek campground complex h. Ice House campground/ boat launch/day use area i. Jones Fork campground j. Junction Reservoir boat launch k. Lone Rock campground l. Loon Lake campground/boat ramp	o. Northshore RV campground p. Pleasant campground q. Red Fir group campground r. Strawberry Point campground s. Sunset campground/boat launch t. Union Valley bike trail u. Wench Creek campground v. Wench Creek group campground w. West Point campground/boat launch x. Wolf Creek campground y. Wolf Creek group campground z. Yellowjacket campground/boat launch Other	12. What did you do then? 13. How did the bear react to your response? 14. How close did you come to the bear (how many feet)? 15. Was human food present?
m. Loon Lake chalet		a. Food not in bear resistant container d. Food hung in tree
n. Northshore campground		b. Food in bear resistant container e. No food present c. Food odor only f. Unknown
7. Number and description of be	ars (how many, what color, size, adult or cub, sex?):	a. Tood oder only
. ONL adult,	1erg large	16. Did the bear eat any human food?
8. Did the bear(s) harm anyone	9?	a. No b. Yes (what?) But pyona Aug.
a. No b. Yes* (describe)		47 Did the hear days as a great 2
		a. No b. Yes (list property and estimate costs)
9. What were you doing befor	e you saw the bear?	
Campra		18. Details of bear-human interaction (optional):
10. What was the bear doing was	우리를 하게 하는 이 사람이 모든 살을 하는 것이라면 하는데 그리고 있다.	pear was about to push over a visitor saw him. Later in the night h
* If there was a physical encounter	with the bear or a bear was harmed in the incident, r and California Department of Fish and Wildlife.	and pushed open and Ripped open dumpster. Carl tell it bear air was
	and the second s	and and open the tree of the dimpose





For office use only:	
Report collected by:	(USFS/camp host)
Date:	



Bear Management Monitoring Crystal Basin Recreation Area



Use a separate form for each individual incident. For example, if the same bear enters two campsites while people are present, a person from each campsite should report the specifics of their encounter. Give completed forms to campground hosts. If your recreation site has no host, forms should be placed in the appropriate receptacle at the site or dropped off at the Crystal Basin Information Station on Ice House Road between Ice House Reservoir and Union Valley Reservoir. Forms also can be dropped off at the Pacific Ranger Station at 7887 Highway 50, Pollock Pines, CA 95726.

Name:	XXXXXXXXXXXXXXXXXXXXXXXXXXXXXXXXXXXXXXX	
Addre	XXXXXXXXXXXXXXXXXXXXXXXXXXXXXXXXXXXXXXX	
	XXXXXXXXXXXXXXXXXXXXXXXXXXXXXXXXXXXXXXX	
	XXXXXXXXXXXXXXXXXXXXXXXXXXXXXXXXXXXXXXX	_
Zip co	XXXXXXXXXXXXXXXXXXXXXXXXXXXXXXXXXXXXXX	
	XXXXXXXXXXXXXXXXXXXXXXXXXXXXXXXXXXXXXXX	_

2. Describe yourself:

1. Person(s) involved:

- a. Visitor
- b. Camp host
- c. USFS employee
- d. Contractor
- e. Other _____

3. Visitor activity:

- a. Camping developed campground
- b. Camping undeveloped campsite/wilderness
- c. Day use area
- d. Hiking on maintained trail
- e. Other ____

4. Group size:

(number of people who encountered the bear)

5. Time of encounter: Month: Day: Year: 2017 Time: 150 ampm

6. Location of encounter:	
a. Airport Flat campground	o. Northshore RV campground
b. Angel Creek day use area	p. Pleasant campground
c. Azalea Cove campground	q. Red Fir group campground
d. Big Silver group campground	r. Strawberry Point campground
e. Camino Cove campground	s. Sunset campground/boat launch
f. Fashoda campground	t. Union Valley bike trail
g. Gerle Creek campground complex	u. Wench Creek campground
h. Ice House campground/	v. Wench Creek group campground
boat launch/day use area	w. West Point campground/boat launch
i. Jones Fork campground	x. Wolf Creek campground
j. Junction Reservoir boat launch	y. Wolf Creek group campground
k. Lone Rock campground	z. Yellowjacket campground/boat launch
I. Loon Lake campground/boat ramp	Other
m. Loon Lake chalet	
n. Northshore campground	
1 bear, 400 pound	st adult (age), or who agended and all the color, size, adult or cub, sex?):
8. Did the bear(s) harm anyone	??
a. No b. Yes* (describe)	
9. What were you doing before	e you saw the bear?
Sleeping	
10. What was the bear doing v	when you first saw it?
biting water contain	ner
	with the bear or a bear was harmed in the incident, and California Department of Fish and Wildlife.

11. How did the bear react to you? H TAN AFTER WE DANGED OUR POS AND PAN	S
12. What did you do then? Lept panging 1945 7 pans	
13. How did the bear react to your response? I Went to wher campsite	
14. How close did you come to the bear (how many feet)?	podies
15. Was human food present?	
a. Food not in bear resistant container d. Food hung in tree (*b) Food in bear resistant container e. No food present	
c. Food odor only f. Unknown	
a. No b. Yes (what?) c. Unknown 17. Did the bear damage property? a. No b. Yes (list property and estimate costs)	
18. Details of bear-human interaction (optional): The Dear First but out worker only a Next Knowled Over an empty motor a	ontainer,
many holes in it. Then jumped onto several also a print of its budy and hands.	Car#A F scratches
also a print of its body and hands.	



(USFS/camp host)



Bear Management Monitoring Crystal Basin Recreation Area



1. Person(s) involved: (/	
XXXXXXXXXXXXXXX	XXXXXXXXXXXXXXXXXXXXXXXXXXXXXXXXXXXXXXX
Name: XXXXXXXXXXXXXXXXXXXXXXXXXXXXXXXXXXXX	XXXXXXXXXXXXXXXXXXXXXXXXXXXXXXXXXXXXXX
Addres XXXXXXXXXXXXXXXXXXXXXXXXXXXXXXXXXXXX	XXXXXXXXXXXXXXXXXXXXXXXXXXXXXXXXXXXXXXX
XXXXXXXXXXXXXXX	XXXXXXXXXXXXXXXXXXXXXXXXXXXXXXXXXXXXXXX
City: XXXXXXXXXXXXXX	XXXXXXXXXXXXXXXXXXXXXXXXXXXXXXXXXXXXXXX
	*NOVEX XXXXXXXXXXXXXXXXXXXXXXXXXXXXXXXXXXX
CountrXXXXXXXXXXXXXXXXXXXXXXXXXXXXXXXXXXXX	xxxxxxxxxxxxxxxxxxxxxxxxxxxxxxxxxxxxxxx
	XXXXXXXXXXXXXXXXXXXXXXXXXXXXXXXXXXXXXXX
2. Describe yourself:	3. Visitor activity:
a. Visitor	a. Camping – developed campground
b. Camp host	b. Camping – undeveloped campsite/wilderness
c. USFS employee	c. Day use area
d. Contractor	d. Hiking on maintained trail
e. Other	e. Other
4	
4. Group size:	
(number of people who encounted	ered the bear)
	and an anti-mo
5. Time of encounter: Mont	h: Day: Year: Time: am/pn

6. Location of encounter:		11. How did the bear react to you?
a. Airport Flat campground	o. Northshore RV campground	got scared and headed into the woods by
b. Angel Creek day use area	p. Pleasant campground	
c. Azalea Cove campground	q. Red Fir group campground	12. What did you do then?
d. Big Silver group campground	r. Strawberry Point campground	drove away.
e. Camino Cove campground	s. Sunset campground/boat launch	
f. Fashoda campground	t. Union Valley bike trail	13. How did the bear react to your response?
g. Gerle Creek campground complex	u. Wench Creek campground	13. 110 W did tile bedi 1edet to year 1espenser
h. Ice House campground/	v. Wench Creek group campground	
boat launch/day use area	w. West Point campground/boat launch	
i. Jones Fork campground	x. Wolf Creek campground	14. How close did you come to the bear (how many feet)?
j. Junction Reservoir boat launch	y. Wolf Creek group campground	50-100ft
k. Lone Rock campground	z. Yellowjacket campground/boat launch	
I. Loon Lake campground/boat ramp	Other Wrights Lake between Twin Lake	15. Was human food present?
m. Loon Lake chalet	and cabin,	a. Food not in bear resistant container d. Food hung in tree
n. Northshore campground	owners road.	b. Food in bear resistant container e. No food present
7 Number and description of he	ars (how many, what color, size, adult or cub, sex?):	c. Food odor only
1 hear plande	brown, medium, possibly juvenile to	16. Did the bear eat any human food?
	adult >	a. No b. Yes (what?) mas + likely not
8. Did the bear(s) harm anyone	2	c.) Unknown
a No b. Yes* (describe)		17. Did the bear damage property?
9. What were you doing befor	e you saw the bear?	a. No b. Yes (list property and estimate costs)
		18. Details of bear-human interaction (optional):
hugging a tree		rei z stano et z stan mantan inter a stanon (op stanon)
10. What was the bear doing v		
driving f.	rom Trailhead	
	with the bear or a bear was harmed in the incident,	
please report to the USES Range	r and California Department of Fish and Wildlife.	







For office use only:	=5.
Report collected by:	(USFS/camp host)
Date:	



Bear Management Monitoring Crystal Basin Recreation Area

1. Person(s) involved: Name:	
Address:	
D 1 1	n A
City:	State:
Zip code: Phone	
Country:	
2. Describe yourself: a. Visitor b. Camp host	3. Visitor activity:a. Camping – developed campgroundb. Camping – undeveloped campsite/wilderness
c. USFS employee	c. Day use area
d. Contractor	d. Hiking on maintained trail
e. Other	e. Other
4. Group size:	ne bear)
5. Time of encounter: Month:	Day: Year: Time: am/em

a. Airport Flat campground	o. Northshore RV campground
b. Angel Creek day use area	p. Pleasant campground
c. Azalea Cove campground	q. Red Fir group campground
d. Big Silver group campground	r. Strawberry Point campground
e. Camino Cove campground	s. Sunset campground/boat launch
f. Fashoda campground	t. Union Valley bike trail
g. Gerle Creek campground complex	u. Wench Creek campground
h. Ice House campground/	v. Wench Creek group campground
boat launch/day use area	w. West Point campground/boat launch
i. Jones Fork campground	x. Wolf Creek campground
j. Junction Reservoir boat launch	y. Wolf Creek group campground
k. Lone Rock campground	z. Yellowjacket campground/boat launch
l. Loon Lake campground/boat ramp	Other
m Loon Lake chalet	1 1 0 0 0
n. Northshore campground	ist beyond. Innaditally before
	ars (how many, what color, size, adult or cub, sex?):
Lark me	el-Sized
8. Did the bear(s) harm anyone	
a. No b. Yes* (describe)	O
	a very cary the beau?
What were you doing before	e you saw the bear:

^{*} If there was a physical encounter with the bear or a bear was harmed in the incident, please report to the USFS Ranger and California Department of Fish and Wildlife.



11. How did the bear react to you?		
12. What did you do then?		
13. How did the bear react to	your response?	
14. How close did you come t	o the bear (how many feet)?	
15. Was human food present?	- See below.	
a. Food not in bear resistant containe		
o. Food in bear resistant container	e. No food present	
c. Food odor only	f. Unknown	
16. Did the bear eat any huma a. No b Yes (what?) c. Unknown 17. Did the bear damage prop a. No b. Yes (list property and estima	co - carried of a large sale is, almost letter cannel Salmon perty? Outment, chorolate, beausche	
18. Details of bear-human inte	eraction (optional):	
bags in preparation	I our food in coolers and zippered in for putting it all away in the corrections our todaler to bed better we	



TOST S/Callib HOST	eport collected by:
_(USFS/camp host	
	Date:
	Pate:



Bear Management Monitoring Crystal Basin Recreation Area



1. Person(s) involved:	
Name: XXXXXXXXXXXXXXXXXXXXXXXXXXXXXXXXXXXX	XXXXXXXXXXXXXXXXXXXXXXXXXXXXXXXXXXXXXX
XXXXXXXXXXXXXXXXXXXXXXXXXXXXXXXXXXXXXX	KXXXXXXXXXXXXXXXXXXXXXXXXXXXXXXXXXXXXX
Addres x XXXXXXXXXXX	XXXXXXXXXXXXXXXXXXXXXXXXXXXXXXXXXXXXXX
	XXXXXXXXXXXXXXXXXXXXXXXXXXXXXXXXXXXXXX
ZIP COOR.	CXXXXXXXXXXXXXXXXXXXXXXXXXXXXXXXXXXXXX
Countr XXXXXXXXXXXX	XXXXXXXXXXXXXXXXXXXXXXXXXXXXXXXXXX
2. Describe yourself:	3. Visitor activity:
Visitor	
o. Camp host	b. Camping – undeveloped campsite/wilderness
c. USFS employee	c. Day use area
d. Contractor	d. Hiking on maintained trail
e. Other	e. Other
4. Group size:	
(number of people who encount	
	th: <u>08</u> Day: <u>16</u> Year: <u>17</u> Time: <u>9: 45</u> am/pm

6. Location of encounter:		11. How did the bear react to you?
a. Airport Flat campground	o. Northshore RV campground	stayed by the table, seemingly unconcerned.
b. Angel Creek day use area	p. Pleasant campground	
c. Azalea Cove campground	q. Red Fir group campground	12. What did you do then?
d. Big Silver group campground	r. Strawberry Point campground	1) of a still low - though flow list in
e. Camino Cove campground	s. Sunset campground/boat launch	Yelled at the bran, shined flashlight in its EUFB. 13. How did the bear react to your response?
f. Fashoda campground	t. Union Valley bike trail	12 How did the hoor was to your reasons?
g. Gerle Creek campground complex	u. Wench Creek campground	
h. Ice House campground/	v. Wench Creek group campground	Loo hed lack - parsed awkile - 30 seconds? The 14. How close did you come to the bear (how many feet)? Seconds the ar
boat launch/day use area	w. West Point campground/boat launch	looked back - pauled awkile - 30 seconds? The
i. Jones Fork campground	x. Wolf Creek campground	14. How close did you come to the bear (how many feet)?
. Junction Reservoir boat launch	y. Wolf Creek group campground	(1) Colid
k. Lone Rock campground	(z.)Yellowjacket campground/boat launch	(+-) 50 feet
. Loon Lake campground/boat ramp	Other	15. Was human food present?
m. Loon Lake chalet		
n. Northshore campground		(a) Food not in bear resistant container d. Food hung in tree non decing (b) Food in bear resistant container e. No food present (c) Food not in bear resistant container e. No food present
7. Number and description of be	ars (how many, what color, size, adult or cub, sex?):	c. Food odor only f. Unknown
One Josowa	adult, full grown - 400 + 165. ?	16. Did the bear eat any human food?
, , , ,	,	a. No (b. Yes) (what?) powdered Crease
8. Did the bear(s) harm anyone	e?	c. Unknown
a(No) b. Yes* (describe)		
		17. Did the bear damage property?
9. What were you doing befor	e you saw the bear?	(a. No) b. Yes (list property and estimate costs)
Alexping		18. Details of bear-human interaction (optional):
/ 10. What was the bear doing v	when you first saw it?	
disturbing artice	Res on the camp table.	
	with the bear or a bear was harmed in the incident, r and California Department of Fish and Wildlife.	







For office use only:	747
Report collected by:	(USFS/camp host)
Date:	



Bear Management Monitoring Crystal Basin Recreation Area



1. Person(s) involved:	
Name: Filled out	for visitor met @ West =
Address: NO Bear	Encounter forms on site
City:	State:
Zip code: Phone	e:
Country:	
2. Describe yourself:	3. Visitor activity:
Visitor	(a) Camping – developed campground
o. Camp host	b. Camping – undeveloped campsite/wilderness
. USFS employee	c. Day use area
d. Contractor	d. Hiking on maintained trail
e. Other	e. Other
4. Group size:	
number of people who encountered	the bear)

5. Time of encounter: Month: <u></u>	9 Day: 10 Year: 17 Time: 3:00 am/pm
보이다. 그렇게 얼마나 하는 아이를 하는 것이 없는 것이 없다면 하게 되었다면 하는 것이 없다면 하다면 하다면 하다면 하다면 하다면 하다면 하다면 하다면 하다면 하	

5. Location of encounter:	11. How did the bear react to you?
. Airport Flat campground o. Northshore RV campground	Took food of left. Seemed Scared.
o. Angel Creek day use area p. Pleasant campground	
. Azalea Cove campground q. Red Fir group campground	12. What did you do then?
I. Big Silver group campground r. Strawberry Point campground	checked cooler for damage of missing food.
e. Camino Cove campground s. Sunset campground/boat launch	Critician Cook (or forming of 1900)
. Fashoda campground t. Union Valley bike trail	13. How did the bear react to your response?
g. Gerle Creek campground complex u. Wench Creek campground	
. Ice House campground/	Left the campsite
boat launch/day use area w. West Point campground/boat launch	
. Jones Fork campground x. Wolf Creek campground	14. How close did you come to the bear (how many feet)?
. Junction Reservoir boat launch y. Wolf Creek group campground	~ 20'
z. Lone Rock campground z. Yellowjacket campground/boat launch	
. Loon Lake campground/boat ramp Other	15. Was human food present?
n. Loon Lake chalet	(a.) Food not in bear resistant container d. Food hung in tree
n. Northshore campground	b. Food in bear resistant container e. No food present
7 Niveshan and description of learning the second standard and the second stan	c. Food odor only f. Unknown
7. Number and description of bears (how many, what color, size, adult or cub, sex?):	
Bear, ~3 tall	16. Did the bear eat any human food?
	a. No b. Yes (what?) Liver of Cookies
B. Did the bear(s) harm anyone?	c. Unknown
. No b. Yes* (describe)	
	17. Did the bear damage property?
7. What were you doing before you saw the bear?	a. No b. Yes (list property and estimate costs)
	18. Details of bear-human interaction (optional):
Sleeping	Bear returned the next night but
10. What was the bear doing when you first saw it?	
taking fook out of cooler	did not find any food in our camp. We
If there was a physical encounter with the bear or a bear was harmed in the incident,	had put it all in bear locker this time.
please report to the USFS Ranger and California Department of Fish and Wildlife.	





For office use only:		÷
Report collected by:	; 	(USFS/camp host)
Date:		**



Bear Management Monitoring Crystal Basin Recreation Area



1. Person(s) involved:	
Name: Filled out	for visitor who was
Address: Qumping	next to the camper
City: W Bear en co	unter. Reparted to Chystal
Zip code: Pl	hone:
Country:	
2. Describe yourself:	3. Visitor activity:
a. Visitor	a. Camping – developed campground
b. Camp host	 b. Camping – undeveloped campsite/wilderness
č. USFS employee	c. Day use area
d. Contractor	d. Hiking on maintained trail
e. Other	e. Other
T .	
4. Group size:	
(number of people who encounter	red the bear)
	d 11 17- 100
5. Time of encounter: Month	n: Day: Year: Time: am/pm

. Location of encounter:	11. How did the bear react to you?
Airport Flat campground o. Northshore RV campground	Visitor did nothing to saw save of the bear
. Angel Creek day use area p. Pleasant campground	12. What did you do then? The let it get what it would
Azalea Cove campground q. Red Fir group campground	12. What did you do then?
. Big Silver group campground r. Strawberry Point campground	l'ave
. Camino Cove campground s. Sunset campground/boat launch	
Fashoda campground t. Union Valley bike trail	13. How did the bear react to your response?
. Gerle Creek campground complex u. Wench Creek campground	10. How and the bear react to your response.
. Ice House campground/ v. Wench Creek group campground	
boat launch/day use area w. West Point campground/boat launch	
Jones Fork campground x. Wolf Creek campground	14. How close did you come to the bear (how many feet)?
Junction Reservoir boat launch Wolf Creek group campground Site # 1000	light to trailer-Tew feet
Lone Rock campground z. Yellowjacket campground/boat launch	Propres 18 towerton 10 to
Loon Lake campground/boat ramp Other	15. Was human food present?
n. Loon Lake chalet	a. Food not in bear resistant container d. Food hung in tree
. Northshore campground	b. Food in bear resistant container e. No food present
No make an anal description of because (bour people what color size adult as only cov?).	c. Food odor only f. Unknown
. Number and description of bears (how many, what color, size, adult or cub, sex?):	
one Assumed Admit	16. Did the bear eat any human food?
	a. No b. Yes (what?) Jes Beans (canned)
B. Did the bear(s) harm anyone?	c. Unknown
. No b. Yes* (describe)	
	17. Did the bear damage property?
. What were you doing before you saw the bear?	a. No b. Yes (list property and estimate costs)
Sleeping	18. Details of bear-human interaction (optional):
	Bear tore open a can of uniperied beans and
0. What was the bear doing when you first saw it?	
Going under trailer to get long of food and or	then scooled under the teardrop trailer to
trach.	get to bag of food/hash the camper left.
If there was a physical encounter with the bear or a bear was harmed in the incident, please report to the USFS Ranger and California Department of Fish and Wildlife.	Bear Scat WiBean can label was found in
process report to the out of harrigon and camerina population of their and triumos	
	campgrounds the next morning.



For office use only:	
Report collected by:	(USFS/camp host)
Date:	



Bear Management Monitoring Crystal Basin Recreation Area



ldressXXXXXXXXXXXXXXXXXXXXXXXXXXXXXXXXXXX	XXXXXXXXXXXXXXXXXXXXXXXXXXXXXXXXXXXXXX
ty: XXXXXXXXXXXXXXXXXXXXXXXXXXXXXXXXXXXX	XXXXXXXXXXXXXXXXXXXXXXXXXXXXXXXXXXXXXX
code XXXXXXXXXXXXXX	Phone: V V V V V V V V V V V V V V V V V V V
	XXXXXXXXXXXXXXXXXXXXXXXXXXXXXXXXXXXXXXX
artify.	<u> </u>
Describe yourself:	3. Visitor activity:
Visitor	(a. Camping – developed campground
/isitor	(a. Camping – developed campground b. Camping – undeveloped campsite/wilderness
/isitor Camp host JSFS employee	b. Camping – undeveloped campsite/wilderness
/isitor Camp host	b. Camping – undeveloped campsite/wildernessc. Day use area
Visitor Camp host JSFS employee Contractor	b. Camping – undeveloped campsite/wildernessc. Day use aread. Hiking on maintained trail

6. Location of encounter:		11. How did the bear react to you:
a. Airport Flat campground	o. Northshore RV campground	
b. Angel Creek day use area	p. Pleasant campground	
c. Azalea Cove campground	q. Red Fir group campground	12. What did you do then?
d. Big Silver group campground	r. Strawberry Point campground	Woke up
e. Camino Cove campground	s. Sunset campground/boat launch	worke ap
f. Fashoda campground	t. Union Valley bike trail	13. How did the bear react to your response?
g. Gerle Creek campground complex	u. Wench Creek campground	
h. Ice House campground/	v. Wench Creek group campground	walked away
boat launch/day use area	w. West Point campground/boat launch	σ
i. Jones Fork campground	x. Wolf Creek campground	14. How close did you come to the bear (how many feet)?
j. Junction Reservoir boat launch	y. Wolf Creek group campground	touched the sleeper (tent)
k. Lone Rock campground	z.)Yellowjacket campground/boat launch	Touched the Sleeper (,
I. Loon Lake campground/boat ramp	Other	15. Was human food present?
m. Loon Lake chalet		a. Food not in bear resistant container d. Food hung in tree
n. Northshore campground		(b.) Food in bear resistant container e. No food present
	y Company of the control of the cont	c. Food odor only f. Unknown
7. Number and description of be	ars (how many, what color, size, adult or cub, sex?):	To to
		16. Did the bear eat any human food?
		a No b. Yes (what?)
8. Did the bear(s) harm anyone	e?	c. Unknown
a. No b. Yes* (describe)		17. Did the bear damage property?
Solve San Clark Comment	30 T 3 1 0 A Z 0 A 0 0 A 0	a. No b. Yes (list property and estimate costs)
9. What were you doing befor	e you saw the bear?	
We were Sleepin	oj	18. Details of bear-human interaction (optional):
	S	
10. What was the bear doing	when you first saw it?	
bumped the sle	ener /tent	
	with the bear or a bear was harmed in the incident,	
please report to the USFS Range	er and California Department of Fish and Wildlife.	
		9





Report collected by:	(USFS/camp host)
Date:	



Bear Management Monitoring Crystal Basin Recreation Area

Name: XXXXXXXXXXXXXXXXXXXXXXXXXXXXXXXXXXXX	XXXXXXXXXXXXXXXXXXXXXXXXXXXXXXXXXXXXXX		
City: XXXXXXXXXXXXXXXXXXXXXXXXXXXXXXXXXXXX			
2. Describe yourself:	3. Visitor activity:		
a. Visitor b. Camp host c. USFS employee d. Contractor e. Other	a. Camping – developed campground t. b. Camping – undeveloped campsite/wilderness loyee c. Day use area d. Hiking on maintained trail		
4. Group size: Solo (number of people who encountered to 5. Time of encounter: Month:	he bear) V		

q. Red Fir group campground
r. Strawberry Point campground
s. Sunset campground/boat launch
t. Union Valley bike trail
u. Wench Creek campground
v. Wench Creek group campground
w. West Point campground/boat launch
x. Wolf Creek campground
y. Wolf Creek group campground
z. Yellowjacket campground/boat launch
Other
ears (how many, what color, size, adult or cub, sex?):
3 Cu65
(B. C.
3 Cu65
3 Cu65

please report to the USFS Ranger and California Department of Fish and Wildlife.

o. Northshore RV campground

6. Location of encounter:

a. Airport Flat campground







For office use only:	
Report collected by:	(USFS/camp host)
Date:	
a a	



Bear Management Monitoring Crystal Basin Recreation Area



Name: XXXXXXXXXXXXXXXXXXXXXXXXXXXXXXXXXXXX	XXXXXXXXXXXXXXXXXXXXXXXXXXXXXXXXXXXXXXX
City: XXXXXXXXXXXXXXXXXXXXXXXXXXXXXXXXXXXX	XXXXXXXXXXXXXXXXXXXXXXXXXXXXXXXXXXXXXX
	XXXXXXXXXXXXXXXXXXXXXXXXXXXXXXXXXXXXXXX
2. Describe yourself:	3. Visitor activity:
a. Visitor	a. Camping – developed campground
b. Camp host	b. Camping – undeveloped campsite/wilderness
c. USFS employee	c. Day use area
d. Contractor	d. Hiking on maintained trail
e. Other	e. Other
4. Group size:	* NO. 1 (1) (1) (1) (1) (1) (1)
(number of people who encounted	ered the bear)
5. Time of encounter: Mont	h: 8 Day: 4 Year: 2017 Time: 12:30 am/p

. Location of encounter:		11. How did the bear react to you?
a. Airport Flat campground b. Angel Creek day use area c. Azalea Cove campground d. Big Silver group campground e. Camino Cove campground g. Gerle Creek campground complex a. Ice House campground/ boat launch/day use area c. Jones Fork campground d. Junction Reservoir boat launch c. Lone Rock campground d. Loon Lake campground/ boat launch campground d. Loon Lake chalet d. Northshore campground	o. Northshore RV campground p. Pleasant campground q. Red Fir group campground r. Strawberry Point campground s. Sunset campground/boat launch t. Union Valley bike trail u. Wench Creek campground v. Wench Creek group campground w. West Point campground/boat launch x. Wolf Creek campground y. Wolf Creek group campground z. Yellowjacket campground/boat launch Other	11. How did the bear react to you? 12. What did you do then? 13. How did the bear react to your response? 14. How close did you come to the bear (how many feet)? 15. Was human food present? 16. Food not in bear resistant container b. Food in bear resistant container c. Food odor only 17. Food odor only 18. How did the bear react to your response? 19. How did the bear react to your response? 19. How did the bear react to your response? 10. How did the bear react to your response? 11. How did the bear react to your response? 12. What did you do then? 13. How did the bear react to your response? 14. How close did you come to the bear (how many feet)? 15. Was human food present? 16. Food hung in tree 17. How did the bear react to your response? 18. How close did you come to the bear (how many feet)? 19. How close did you come to the bear (how many feet)? 19. How close did you come to the bear (how many feet)? 19. How close did you come to the bear (how many feet)? 19. How close did you come to the bear (how many feet)? 19. How close did you come to the bear (how many feet)? 19. How close did you come to the bear (how many feet)? 19. How close did you come to the bear (how many feet)?
	ars (how many, what color, size, adult or cub, sex?):	
Brown Adult B. Did the bear(s) harm anyone a. No b. Yes* (describe)		16. Did the bear eat any human food? a. No byes (what?) c. Unknown 17. Did the bear damage property? a. No by Yes (list property and estimate costs) 18. Salame 19. Sala
9. What were you doing before	e you saw the bear?	a. No (b). Yes (list property and estimate costs)
Sleeping		18. Details of bear-human interaction (optional):
	when you first saw it? The Chest and food Confainers with the bear or a bear was harmed in the incident, and California Department of Fish and Wildlife.	







(USFS/camp host)



Bear Management Monitoring Crystal Basin Recreation Area



Vame: XXXXXXXXXXXXXXXXXXXXXXXXXXXXXXXXXXXX	XXXXXXXXXXXXXXXXXXXXXXXXXXXXXXXXXXXXXX
Address:XXXXXXXXXXXXXXXXXXXXXXXXXXXXXXXXXXX	XXXXXXXXXXXXXXXXXXXXXXXXXXXXXXXXXXXXXX
City: XXXXXXXXXXXXXXXXXXXXXXXXXXXXXXXXXXXX	EXXXXXXXXXXXXXXXXXXXXXXXXXXXXXXXXXXXXX
VVVVVVVVVVVVVVV	
Zip code	XXXXXXXXXXXXXXXXXXXXXXXXXXXXXXXXXXXXXX
	XXXXXXXXXXXXXXXXXXXXXXXXXXXXXXXXXXXXXXX
2. Describe yourself:	3. Visitor activity:
a. Visitor)	a. Camping – developed campground
o. Camp host	 b. Camping – undeveloped campsite/wilderness
	c. Day use area
c. USFS employee	d. Hiking on maintained trail
c. USFS employee d. Contractor e. Other	d. Hiking on maintained traile. Other
c. USFS employee d. Contractor	
c. USFS employee d. Contractor	e. Other

Z 1:		
6. Location of encounter:		11. How did the bear react to you?
a. Airport Flat campground	o. Northshore RV campground	Threw our cooler about 25th, then left
b. Angel Creek day use area	p. Pleasant campground	
c. Azalea Cove campground	q. Red Fir group campground	12. What did you do then?
d. Big Silver group campground	r. Strawberry Point campground	_ WATED til it left.
e. Camino Cove campground	s. Sunset campground/boat launch	The state of the s
f. Fashoda campground	t. Union Valley bike trail	12 How did the been mark to the control of
g. Gerle Creek campground complex	u. Wench Creek campground	13. How did the bear react to your response?
h. Ice House campground/	v. Wench Creek group campground	it left eventually
boat launch/day use area	w. West Point campground/boat launch	
i. Jones Fork campground	x. Wolf Creek campground	14. How close did you come to the bear (how many feet)?
j. Junction Reservoir boat launch	y. Wolf Creek group campground	그리트 등 사람들은 이 사람들이 아무리에게 가셨다면서 가입하다 그 가입니다. 이 사람들이 가입하다 하는 사람들이 가입하다 그리고 있다면 하는데
k. Lone Rock campground	z. Yellowjacket campground/boat launch	50 years?
l. Loon Lake campground/boat ramp	Other	15. Was human food present?
m. Loon Lake chalet		a. Food not in bear resistant container d. Food hung in tree
n. Northshore campground		
		b. Food in bear resistant container e. No food present c. Food odor only f. Unknown
7. Number and description of bea	ars (how many, what color, size, adult or cub, sex?):	1. Ofknown
ONF not	sure of size, sounded big	47 5111
	· Start of STBC, Soundoor 1919	16. Did the bear eat any human food?
8. Did the bear(s) harm anyone	?	a. No b. Yes (what?) c. Unknown
		C. OTKHOWIT
a(No) b. Yes* (describe)		17. Did the bear damage property?
0.144	College Sales Volenia	a. No b. Yes (list property and estimate costs)
9. What were you doing before	e you saw the bear?	and estimate costs
sitting by lake, heard	bear rummage through our site in the dark,	18. Details of bear-human interaction (optional):
	the dark,	WE WERE Sitting by lake at night; just cleaned up
10. What was the bear doing w	when you first saw it? about 50 yeas away	1-1
LOOVING FOR 1200		dishes from domer. Howed the beer knock our store o
	with the bear or a bear was harmed in the incident,	of our cooler, then throw our cooler about 25ft agro the campsite. Trick! WE WERE just about to put all
please report to the USFS Ranger	and California Department of Fish and Wildlife.	The campste. Mck! WE WERE just about to put all
		food & coolers in the con for the night when
		he struck. We have a yet coder, bear resistant.
		= 151 (1 and 1 and 1 and 1 and 1 and 1
		It did not open, but took a few good hits.







For office use only:	
Report collected by:	(USFS/camp host)
Date:	



Bear Management Monitoring Crystal Basin Recreation Area



1. Person(s) involved:	XXXXXXXXXXXXXXXXXXXXXXXXXXXXXXXXXXXXXXX					
	XXXXXXXXXXXXXXXXXXXXXX					
Address: XXXXXXXXXXXX	16711					
, ,	= 1//					
City: XXXXXXXXXXXXXXXXXXXXXXXXXXXXXXXXXXXX	XXXXXXXXXXXXXXXXXXXXXXXXXXXXXXXXXXXXXX					
Zip code: XXXXXXXXXXXX	AND XXXXXXXXXXXXXXXXXXXXXXXXXXXXXXXXXXXX					
Country: XXXXXXXXXXXXXXXXXXXXXXXXXXXXXXXXXXXX	XXXXXXXXXXXXXXXXXXXXXXXXXXXXXXXXXXXXXXX					
2. Describe yourself:	3. Visitor activity:					
a. Visitor	a. Camping – developed campground					
b. Camp host	b. Camping – undeveloped campsite/wilderness					
c. USFS employee	c. Day use area					
d. Contractor	d. Hiking on maintained trail					
e. Other	e. Other					
4. Group size:						
(number of people who encounte	ered the bear)					
5 Time of encounter: Mont	th: Day: <u>24</u> Year: <u> Time:</u> am/					
J. THILL OF CHECKHES. WOLL						

6. Location of encounter:		11. How did the bear react to you?				
a. Airport Flat campground	o. Northshore RV campground	Apparently van awaig				
o. Angel Creek day use area	p. Pleasant campground					
Azalea Cove campground	q. Red Fir group campground	12. What did you do then?				
d. Big Silver group campground	r. Strawberry Point campground					
e. Camino Cove campground	s. Sunset campground/boat launch					
. Fashoda campground	t. Union Valley bike trail	42 11 - 1:141				
g. Gerle Creek campground complex	u. Wench Creek campground	13. How did the bear react to your response?				
n. Ice House campground/	v. Wench Creek group campground					
boat launch/day use area	w. West Point campground/boat launch					
. Jones Fork campground	x. Wolf Creek campground	14. How close did you come to the bear (how many feet)?				
. Junction Reservoir boat launch	y. Wolf Creek group campground					
Lone Rock campground	z. Yellowjacket campground/boat launch	carriers got within Ofeet apparently				
. Loon Lake campground/boat ramp	Other	15. Was human food present?				
n Loon Lake chalet		a. Food not in bear resistant container d. Food hung in tree				
. Northshore campground		b. Food in bear resistant container e. No food present / humster was not				
	CONTRACTOR AND ADMINISTRATION AND THE PARTY OF THE PARTY	b. Food in bear resistant container e. No food present f. Unknown				
7. Number and description of bea	ars (how many, what color, size, adult or cub, sex?):	Secured No				
Swall Black	K or Boron					
		16. Did the bear eat any human food? Hasp is present or				
3. Did the bear(s) harm anyone	9?	a. No (b. Yes (what?) Jarbaye Pumps for				
. No b. Yes* (describe)						
		17. Did the bear damage property?				
What were you doing before	o you cow the bear?	$\mathcal{N} \circ \mathcal{N} \circ $				
. What were you doing before	told me about it. Idid not see i	·+				
Mpers in HIS	Told me about it. take he see !	18. Details of bear-human interaction (optional):				
		Shoo away				
0. What was the bear doing v	vhen you first saw it?	1.1				
EATIMI Gara	syl from Dimpster, Nothing else is	Willows !				
<u> </u>	Je de la company					
	with the bear or a bear was harmed in the incident,	1110-151				
please report to the USFS Ranger	and California Department of Fish and Wildlife.					







For office use only:	
Report collected by:	(USFS/camp host)
Date:	



Bear Management Monitoring Crystal Basin Recreation Area



Addre XXXXXXXXXXXXXXXXXXXXXXXXXXXXXXXXXXX	XXXXXXXXXXXXXXXXXXXXXXXXXXXXXXXXXXXXXX
2. Describe yourself:	3. Visitor activity:
a. Visitor	a. Camping – developed campground
b. Camp host	b. Camping – undeveloped campsite/wilderness
c. USFS employee	c. Day use area
d. Contractor	d. Hiking on maintained trail
e. Other	e. Other
4. Group size:	he bear) Day: 2 Year: 17 Time: 10 am/6m

6. Location of encounter:		11. How did the bear react to you?
a Airport Flat campground	o. Northshore RV campground	100 hid on other side of Je
b. Angel Creek day use area	p. Pleasant campground	
c. Azalea Cove campground	q. Red Fir group campground	12. What did you do then?
d. Big Silver group campground	r. Strawberry Point campground	INTO - Ostore astall and
e. Camino Cove campground	s. Sunset campground/boat launch	-100CE 2000 -3110 34 00 C
f. Fashoda campground	t. Union Valley bike trail	12 Have did the been recent to your recent?
g. Gerle Creek campground complex	u. Wench Creek campground	13. How did the bear react to your response?
h. Ice House campground/	v. Wench Creek group campground	calm
boat launch/day use area	w. West Point campground/boat launch	, ,
i. Jones Fork campground	x. Wolf Creek campground	14. How close did you come to the bear (how many feet)?
j. Junction Reservoir boat launch	y. Wolf Creek group campground	16 Dast
k. Lone Rock campground	z. Yellowjacket campground/boat launch	- Tell
I. Loon Lake campground/boat ramp	Other	15. Was human food present?
m. Loon Lake chalet		a. Food not in bear resistant container d. Food hung in tree
n. Northshore campground		b. Food in bear resistant container e. No food present
7. Number and description of be	ars (how many, what color, size, adult or cub, sex?):	c. Food odor only f. Unknown
Maria sider!	Soar & Incommo blk	16. Did the bear eat any human food?
The state of the s	the first of the same of the s	a. No b. Yes (what?)
8. Did the bear(s) harm anyone	e?	c. Unknown
a. No b. Yes* (describe)		
a. No b. les (describe)		17. Did the bear damage property?
0 What dain a bafan		a. No b. Yes (list property and estimate costs)
9. What were you doing before	e you saw the bear?	
the pit w/ sv	WORES	18. Details of bear-human interaction (optional):
10. What was the bear doing v	when you first saw it?	
unikina thru	ramo site	
	with the bear or a bear was harmed in the incident, r and California Department of Fish and Wildlife.	





Attachment 4

Table Summarizing 2017 Results

Bear Encounter Form - Bear Management Monitoring, Crystal Basin Recreation Area - UARP, Eldorado National Forest

Sheryl Lawson

Karl Winneker

Visitor

Visitor

Camping - developed

Camping -developed

2

7/21/2017

8/16/2017

Yellowjacket

Yellowjacket 1 - large adult brown Bear in camp

Bear walking through camp

container

Yes - no container

No

Yes

No

No

out in neighbor's camp Bear ate non-dairy

creamer

2017 Results Summary - Compiled by Ethan Koenigs, SMUD Yes - in resistant 6/21/2017 2 - adult and cub Kendra Turnbough Visitor Camping - developed 2 Airport Flat Nο Nο Bear walking through camp container Bear consumed cookies. Barkers Visitor Camping - Undeveloped 15 6/18/2017 Airport Flat 2 - 1 black, 1 brown Yes No crackers, muffins, smore Bear eating food at camp Yes - no container stuff, chicken salad Bear attempting to get into Bear ate cheese and 1 large adult black cooler Zachary Riggs Visitor Camping - developed 7/17/2017 8 Big Silver Yes No Yes - no container cream Bear ran off when 15 Bren Smith Host Other 7/2/2017 Fashoda Unknown No 1 medium size Food odor only Bear at camp trailer confronted with fog horn Adam Lane 6/10/2017 Gerle Creek Bear raiding an ice chest Food odor only Visitor Camping - developed No No Bear ran off when camper Bear looking for food near Dave Callagy Visitor Camping - developed 2 7/13/2017 Gerle Creek 1 large adult No No Food odor only bear box made noise 6/10/2017 1 Adult, brown Bear walking through camp No Bear walked to creek Rob Scharf Visitor Gerle Creek No Camping - developed No Angel Rodriguez Visitor Camping - developed 6/10/2017 Gerle Creek 1 adult large brown Bear running through camp No No No Bear tipped over and 30 Multiple Visitor Camping - developed 6/24/2017 Gerle Creek Unknown No 1 adult walking through camp ripped open dumpster Only heard bear knock Jerry Evans Visitor Camping - developed 6/10/2017 Gerle Creek Unknown 1 Nο Unknown over dumpster Bear attempting to get into Yes - in resistant Bear ran off when air horn Clarence Vick Visitor Camping - developed 2 7/19/2017 Gerle Creek 1 adult No No cooler container was used Bear in camp - attempting to Yes - in resistant Bear trying to get into Carole Scales Visitor Camping - developed 3 7/21/2017 Gerle Creek 1 adult Nο Nο get in cooler container cooler Yes - in resistant Bear came back a couple Camping - developed 18 6/24/2017 Brvan Burd Visitor Gerle Creek Yes Nο 1 large adult Bear Eating trash container of times Bear apparently opened bear locker and ate chips popcorn, tortillas and Christie Rebolcaba 8/7/2017 Visitor Camping - developed 4 Gerle Creek 1 large adult Yes Nο Bear in camp/ broke into bear Yes - in resistant bread - only ran off when resistant cabinet container dogs barked Bear got into trash in camp Yes - no container Bear ate food in trash bag Damon Hancock 7/20/2017 No Visitor Camping - developed Gerle Creek Yes Bear ate cheese, hot Stephanie Blazina Visitor Camping - developed 4 8/8/2017 Gerle Creek 1 large adult Yes No Bear got into cooler dogs, hummus, eggs Yes - no container Bear cot into cooler 1 night and knocked over Ron Pimentel Visitor Camping -developed 7/23 - 7/24/2017 Gerle Creek 1 large adult Unknown dumpster 2nd night. Bear Bear got into cooler Yes - no container ran off when confronted Yes - in resistant Bear is able to open large 8/12/2017 Nita Campbell Other 2 Gerle Creek 1 large adult No Host Yes Bear tipped over 3 dumpsters container lokced dumpsters. Crossed road 2 miles from Ice House Road 1 large dark brown crossing road Ron Campbell Host Other 2 5/18/2017 N/A N/A Loon Lake Bear came into cmap and 2 Yes - in resistant tried to get food from a David Freitag Visitor Camping 7/24/2017 No Northshore 1 No Bear raiding camp container cooler Yes - in resistant Dumpster was not bear Robin Kurth Camping - Undeveloped 2 7/24/2017 Visitor Northshore 1 - small dark Yes Nο Bear raiding dumpster container proof - missing hardware Bear came into camp Meg and Mike Visitor Camping - Undeveloped 2 8/8/2017 Northshore - dark - medium size Yes Nο quickly and dragged off a Bear took food from camp Yes - no container large bag of food Didn't see bear: left food Tami Kearney Visitor Camping - developed 4 6/17/2017 Wench Creek Yes No Bear raiding cooler Yes - no container unsecured Bear came 2 nights -No Name Visitor 8/9/2017 second night all food was Camping - developed West Point Yes No Bear taking food in camp Yes - no container secure Bear ate butter and bread Jacob Shurtleff Visitor Camping - developed 7/12/2017 Wolf Creek 1 dark brown adult No and ran off when camper Yes Bear going through cooler Yes - no container made noise Rear consumed trash and No Name Visitor Camping - developed 1 8/14/2017 Wolf Creek Yes No Yes - no container Bear taking food in camp can of beans Wrights Lake blonde/brown - juver Observed bear in woods Sherry Leonesio Camping - developed No Yes - in resistant Camper observed food

	Host	Other	1	7/9/2017	Yellowjacket		Bear overturned garbage car	Yes - no container	Unknown	No	Host observed garbage can and trash on ground at dump station
Bill McFarland	Visitor	Other	4	6/6/2017	Airport Flat		Bear broke into truck for candy	Yes - no container	Yes	Yes	Gerle Creek Tract - Bear broke into truck to get candy
Nicole Wright	Visitor	Camping - developed	9	8/4/2017	Azalea Cove	2 - adult and cub	Bear taking food in camp	Yes - no container	Yes	Yes	Bear consumed bacon, eggs, butter, salame, hot links - Est. \$200 in damage
Jarvis Pritchard	Visitor	Camping - developed	Family	6/25/2017	Gerle Creek	1 Adult	Bear raiding camp	Unknown	Unknown	Yes	Bear broke window in vehicle
Richard Stans	Visitor	Camping - developed	Family	6/26/2017	Gerle Creek	1 Adult	Bear raiding camp	Unknown	Unknown	Yes	Bear broke 3 windows on camper's vehicle - approx \$1500 damage
Tracy Voracek	Visitor	Camping - developed	4	6/12/2017	Gerle Creek	1 - large adult	Bear raiding camp	Yes - in resistant container	No	Yes	Bear damaged a cooler, water container and vehicle (estimated 1000 dollars worth of scratched exterior finish).
No Name	Visitor	Camping - developed		9/9/2017	Gerle Creek	1 - large adult	Bear raiding large dumpster	Yes - in resistant container	Yes	Yes	Bear tipped over and ripped open dumpster
Richard Stans	Visitor	Camping - developed	Multiple	6/24/2017	Gerle Creek	1 Adult	Bear broke into car for food	Yes - no container	No	Yes	Duplicate report Bear broke 3 windows on camper's vehicle - approx \$1500 damage
Scott Wilson	Visitor	Camping - developed	4	7/13/2017	Gerle Creek	1	Bear attempting to get into cooler	Yes - no container	No	Yes	Bear left when confronted and cooler was damaged \$40
Travis Pritchard	Visitor	Camping - developed	3	6/25/2017	Gerle Creek	1 large adult	Bear smashed car window	Yes - no container	Yes	Yes	broke car window - ate bread
Summer Keller	Visitor	Camping -developed	2	6/10/2017	Gerle Creek	1 large adult	Bear knocked over dumpster	Yes - in resistant container	No	Yes	possible damage to dumpster
Carl McLorin	Visitor	Camping - Undeveloped	1	7/4/2017	Camino Cove	Adult female and 3	c Observed bear	Unknown	Unknown		
Ron Campbell	Host	Other	2	6/1/2017	Gerle Creek		tipped over dumpster	Unknown	Yes		
Ron Campbell	Host	Other	2	7/3-7/5/17	Gerle Creek			Yes - in resistant container	Yes		Bear tipped over multiple dumpsters to eat trash
James and Kristi	Visitor	Camping - Undeveloped	2	7/31/2017	Northshore	1		Unknown	Unknown		