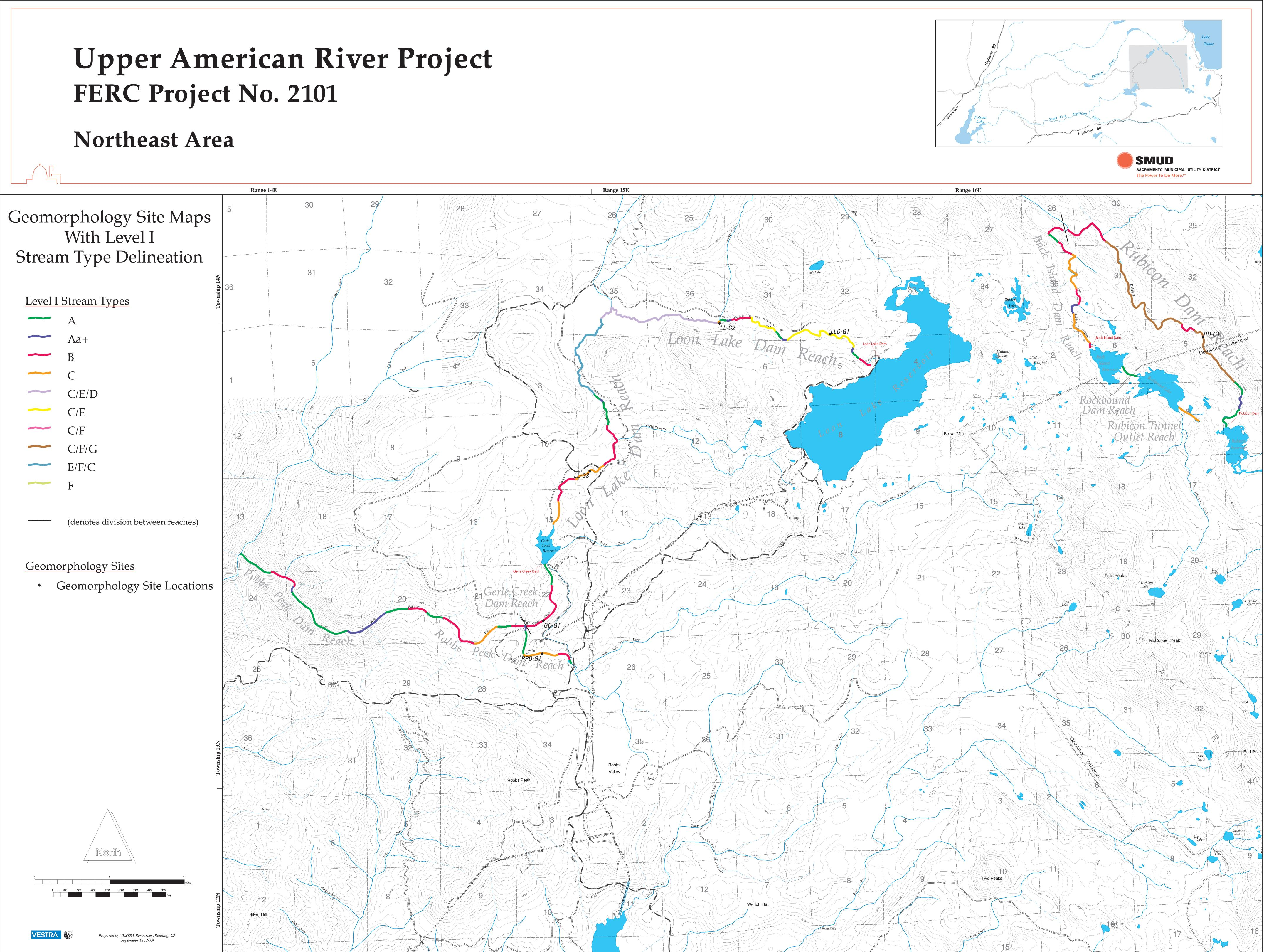
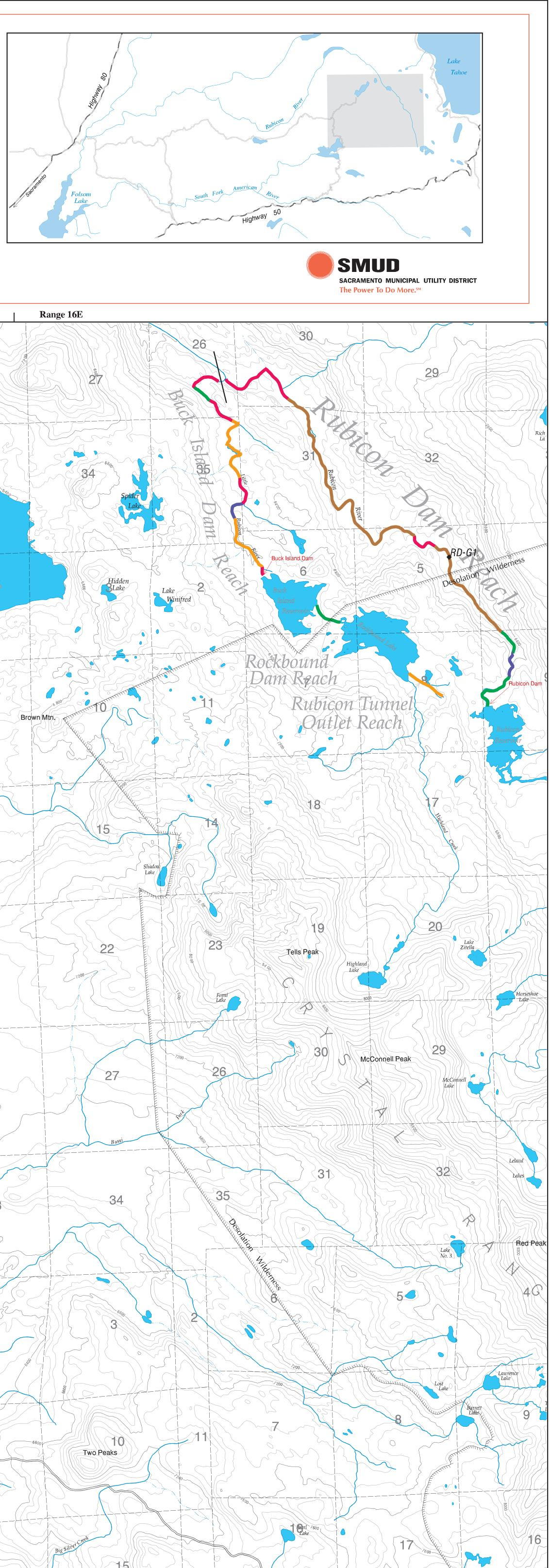
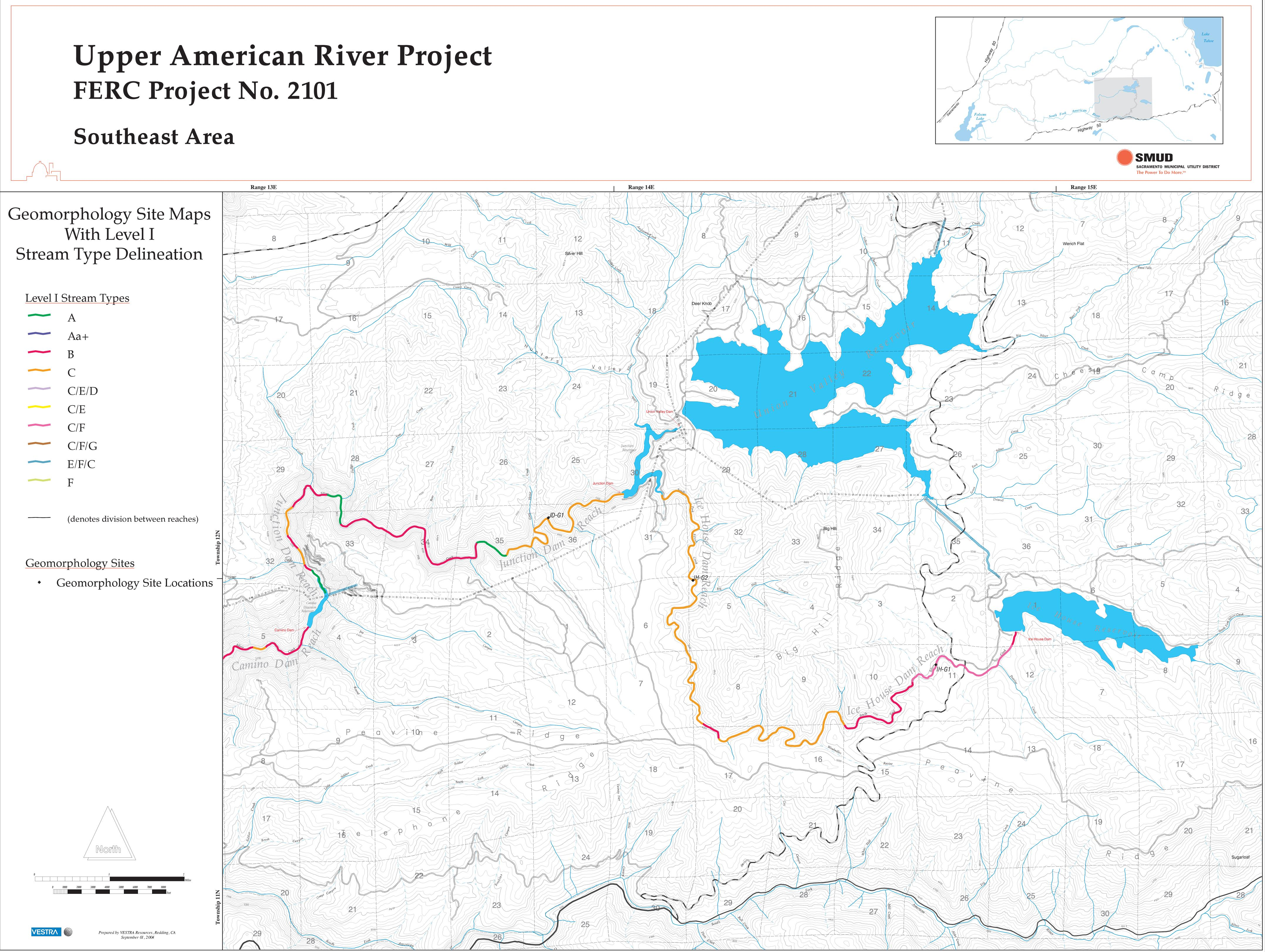
## **APPENDIX B**

## LEVEL II/III SITE MAPS WITH LEVEL I STREAM TYPE DELINEATION









# Upper American River Project FERC Project No. 2101

## **Southwest Area**

