Appendix B.
Photographs of sites
(On CD Only)



Site RR: Rubicon Reservoir



Site RR-3: Rubicon River



Site RR-4: Rubicon River




Site Fox: Fox Lake



Site RBR: Rockbound Lake



Site RBP1: Rockbound Pond 1



Site RBP2: Rockbound Pond 2



Site RL-1: Highland Creek below Rockbound Lake



Site BIR: Buck Island Reservoir



Site BI-3: Little Rubicon River



Site LL-P9: Loon Lake Pond 9



Site LL-P12: Loon Lake Pond 12




Site LL-2: Loon Lake at Toad Cove



Site LL-4A: Loon Lake at Ellis Creek



Site LL-4B: Ellis Creek



Site LL-8: Gerle Creek



Site LL-10: Gerle Creek in Gerle Meadow



Site LL-11A: Loon Lake at unnamed tributary



Site LL-11B: Unnamed tributary at Loon Lake



Site GC-6: SF Rubicon River



Site GC-8: SF Rubicon River



Site J-8: SF Silver downstream Peavine Creek



Site J-11: Silver Creek downstream of Junction Dam



Site J-12: Silver Creek 1 mile downstream of Junction Dam



Site J-13: Grey Horse Creek



Site J-14: Unnamed tributary to Silver Creek



Site J-15: Silver Creek upstream of Camino Reservoir




Site J-16: Little Silver Creek 0.5 mile upstream of Junction Reservoir



Site J-17: Little Silver Creek at Junction Dam



Site IH-1: Silver Creek upstream of Junction Reservoir



Site IH-3A&B: SF Silver in burn area



Site UV-1: Jones Fork Silver Creek



Site UV-4A: Union Valley Reservoir



Site UV-4B: Yellow Jacket Creek at Union Valley Reservoir