Board Energy Resources & Customer Services Committee Meeting and Special SMUD Board of Directors Meeting

Date: Wednesday, May 19, 2021

Time: Scheduled to begin at 5:30 p.m.

Location: Virtual Meeting (online)





Powering forward. Together.

AGENDA BOARD ENERGY RESOURCES & CUSTOMER SERVICES COMMITTEE MEETING AND SPECIAL SMUD BOARD OF DIRECTORS MEETING

Wednesday, May 19, 2021 Scheduled to begin at 5:30 p.m. Zoom Webinar Link: Join SMUD Energy Resources & Customer Services Committee Meeting Here Webinar ID: 161 092 9067 Password: 084286 Phone Dial-in Number: 1-669-254-5252

In accordance with the Governor's Executive Order N-29-20 and the Emergency Board Meeting Procedures adopted by the SMUD Board of Directors, the regular Board meeting and other public meetings are closed to the public to align with state, local, and federal guidelines and social distancing recommendations for the containment of the coronavirus.

Live video streams and indexed archives of meetings are available at: <u>http://smud.granicus.com/ViewPublisher.php?view_id=16</u>

Members of the public may register to provide verbal comments at an upcoming Board or Committee meeting by emailing a request to speak to <u>PublicComment@smud.org</u>. Please include the date of the meeting, name, and topic or agenda item the requestor wishes to speak on. The request may also be submitted while the meeting is in progress during the standard time for the agenda item or topic. **Pre-registration is strongly encouraged by no later than 3:00 p.m. on the day of the meeting.**

Members of the public may provide written public comments on a specific agenda item or on items not on the agenda (general public comment) by submitting comments via e-mail. Comments may be submitted to PublicComment@smud.org and will be placed into the record of the meeting.

Members of the public that are listening to or watching the live stream of a Committee meeting and wish to submit written comments on a specific agenda item as it is being heard may submit their comments, limited to 250 words or less, to <u>PublicComment@smud.org</u>, noting the agenda item number in the subject line. The Committee Chair may read comments for items on the agenda into the record, in her discretion, based upon such factors as the length of the agenda or the number of e-mail comments received. General public comment for items not on the agenda will not be read into the record but will be provided to the Board and placed into the record of the Board meeting if it is received within two hours after the meeting ends.

This Committee meeting is noticed as a joint meeting with the Board of Directors for the purpose of compliance with the Brown Act. In order to preserve the function of the Committee as advisory to the Board, members of the Board may attend and participate in the discussions, but no Board action will be taken. The Energy Resources and Customer Services Committee will review, discuss and provide the Committee's recommendation on the following:

DISCUSSION ITEMS

- Kim Crawford Adopt the California Environmental Quality Act (CEQA) Initial Study and Mitigated Negative Declaration (IS/MND) for the North City Landfill Closure Project (Project); adopt the Mitigation Monitoring and Reporting Program; and approve the Project. Presentation: 15 minutes Discussion: 15 minutes
- Russell Mills
 Approve the sale of 2023 local Resource Adequacy (RA), on behalf of Valley Clean Energy (VCE), to the newly designated Central Procurement Entity (CPE), Pacific Gas & Electric (PG&E). Presentation: 5 minutes Discussion: 5 minutes

INFORMATIONAL ITEMS

- 3. Public Comment
- 4. Brandon Rose Summary of Committee Direction. Discussion: 1 minute

ANNOUNCEMENT OF CLOSED SESSION AGENDA

1. Conference with Real Property Negotiators.

Pursuant to Section 54956.8 of the Government Code:

SMUD Negotiators:

Patrick Durham, Director, Environmental & Real Estate Services Blandon Granger, Supervisor, Real Estate Services Cushman & Wakefield

C&J Negotiators:

Turton Commercial Real Estate

The Property:

C & J Warehouse LLC, 1330 N B St, Sacramento (approximately 10 acres).

Pursuant to Resolution No. 20-06-08 adopted on June 18, 2020, Emergency Board Meeting Procedures are in effect:

Members of the public may make either a general public comment or comment on a specific agenda item by submitting comments via email. Comments may be submitted to <u>PublicComment@smud.org</u>. Comments will be provided to the Board and placed into the record of the Committee meeting if it is received within two hours after the meeting ends.

Members of the public that are listening or watching the live stream of a Board meeting and wish to comment on a specific agenda item as it is being heard, may submit their comments, limited to 250 words or less, to <u>PublicComment@smud.org</u>. The Board Chair may read the comments into the record, in her discretion, based upon such factors as the length of the agenda or the number of email comments received. Comments will be provided to the Board and placed into the record of the Committee meeting if it is received within two hours after the meeting ends.

Members of the public may register to provide verbal comments at an upcoming Board or Committee meeting by emailing a request to speak to <u>PublicComment@smud.org</u>. Please include the date of the meeting, name, and topic or agenda item the requestor wishes to speak on. The request may also be submitted while the meeting is in progress during the standard time for the agenda item or topic. **Pre-registration is strongly encouraged by no later than 3:00 p.m. on the day of the meeting.**

ADA Accessibility Procedures: Upon request, SMUD will generally provide appropriate aids and services leading to effective communication for qualified persons with disabilities so that they can participate equally in this virtual meeting. If you need a reasonable auxiliary aid or service for effective communication to participate, please email <u>Toni.Stelling@smud.org</u>, or contact by phone at (916) 732-7143, no later than 48 hours before this virtual meeting.

SSS No.

EM 21-005

BOARD AGENDA ITEM

STAFFING SUMMARY SHEET

Committee Meeting & Date ERCS - 05/19/21 Board Meeting Date May 20, 2021

	ТО				ТО									
1.	1. Emily Bacchini				6.	Step	nen C	lemon	IS					
2.	2. Patrick Durham			7.										
3.	Gary King						8.							
4.	Frankie McD	erm	ott				9.	Lega	l					
5.	Tracy Carlson	ı					10.	CEC	& (Genera	l N	lanager		
Co	nsent Calendar		Yes	х	No If no, sched presentation.	lule a dry run	Bud	lgeted	х	Yes		No (If no, exp section.)	əlain in Co	st/Budgeted
	OM (IPR)	1			presentation.	DEPARTMENT					1	MAIL STOP	EXT.	DATE SENT
	m Crawford RRATIVE:					Environmental Serv	ices					B209	5063	4/26/2021
	Requester Action Summary	:	(IS/M Progra The N	ND) am; a orth	for the North and approve the City Landfill	Closure Project (Proj	e Proje ect) c	ect; ad onsists	opt the of re	ne Miti emedia	gat	ion Monitori g, including	ing and F	Reporting on of a soil
			cover and drainage improvements, of the approximately 12-acre North City Landfill disposal site (NCLF, Site) owned by SMUD and the approximately 1.5-acre City of Sacramento (City) Lot 31 disposal site (Lot 31), which are located near Sutter's Landing Regional Park. SMUD purchased the Site from the City in 1950; previous to SMUD purchasing the Site, it was used as a landfill, where burning of municipal waste occurred, by the City. NCLF has approximately 20 feet of burned or partially burned municipal waste overlayed by approximately 11 feet of inert construction and demolition debris, some of the latter of which was placed by SMUD. Lot 31, previously owned by Blue Diamond Growers, reportedly may contain small amounts of fill with construction and demolition debris.											
			gradin Upon Site an perfor Recyc and re	ig, so com nd L med ling gula	oil cover place pletion, a 2-fe ot 31 to isolat in compliance and Recover- tted by Sacram	of six main componen- ement, drainage impro- pot-thick minimum so e the waste and provid- with the requirement y (CalRecycle) and Ca nento County Environ Sacramento County.	oveme il cov de rain ts esta lliforn	ents an er with nfall d ablishe nia Coo	d pos a a m cainag cd by le of	t-reme inimur ge off t the Ca Regula	dia n sl the tlifo atio	tion monitor lope of 2 per- Site. The Pr ornia Departi ns Title 27 s	ing and r cent will coject wo ment of H olid was	maintenance. cover both the ould be Resources te regulations,
			conclumitiga Mater in exc support in SM conclumited and er of the Center postec occup	ided ition ials, ess c rts S UD ³ ided S/M ided Gov r; an l on ants	that the Project measures for and Tribal Cu of the CEQA is MUD's goal of service area no existing et ND was releat on February for derelevant res smud.org/ceq within 1,000	ted Negative Declarati ect would not have a s the following: Biolog altural Resources. An requirements to help in of helping to advance with special attention nvironmental justice c used for a 30-day agen 22, 2021. Copies of the of Planning and Res ource agencies (distril a. A public notice wa feet from the Site and , 2021; one member of	ignific ical R envir nform envir to hi condit cy and ne dra earch outed s pub 200 f	cant ef Resource conment a deciss onment storications w d public ft SIS/ ; SMU via Stat lished ceet from	fect of test, C tal ju on m tal ju lly u ould c con MNI D's I ate C in the m the	on the of Cultura istice en akers i stice an inderser be wor niment D were Headqu learing e Sacro e haul	env l R eval to c rve dis uart hou	ironment aft esources, Ha luation was i letermine wh economic vit d neighborho ned as a resu- riod that beg stributed to the ers and East use). The dra ento Bee and	er the ind izards an included nether the tality to a bods. The lt of the l an on Jan he State (Campus aft IS/MI sent to la	corporation of d Hazardous in the IS/MND e Project all communities the evaluation Project. The nuary 21, 2021, Clearinghouse to Operations ND was also andowners and

During the public comment period, SMUD received four comment letters from the Sacramento County EMD, Central Valley Regional Water Quality Control Board (CVRWQCB), Save the American River Association (SARA), and a local resident. The comments did not raise environmental issues or concerns regarding the adequacy or completeness of the environmental document. The letter from the Sacramento County Environmental Management Department summarized their role, the Project, the regulatory requirements and provided clarification of the role of the CVRWQCB in the event of encountering hazardous contamination. These edits, as well as other edits to provide additional clarity, have been incorporated into the revised Hazards and Hazardous Materials mitigation measure in the Final IS/MND. This revision did not change the draft IS/MND's conclusion that the Project, as mitigated, will not cause a significant impact. The letter from the CVRWQCB summarized their regulatory responsibility of protecting the quality of surface water and groundwaters of the state. The letter from SARA focused on impacts to wildlife, contouring of the Site, and requested removal of contaminated soil. The letter from the local resident (Corey Brown) focused on transferring the Site to the City, impacts to wildlife, and project design including contouring of the Site. Responses to all comments received are included in the Final IS/MND.

In 2020, SMUD and the City entered into an agreement allowing SMUD to use Lot 31 for construction of drainage improvements. As part of this agreement, SMUD will construct a 2-foot-thick soil cover over portions of Lot 31 where Construction & Demolition debris has been reportedly placed. Also, as part of this agreement, SMUD will deed the Site to the City once the State minimum standards are met for the landfill soil cover, and the City will assume all post-remediation monitoring and maintenance at the City's sole cost. Future use of the Site under City ownership may potentially include open space habitat and public recreation. SMUD's CEQA document did not analyze the property transfer or the City's future land uses; prior to being undertaken, those land uses would be analyzed as a separate project under CEQA by the City or other appropriate lead agency.

Board Policy: The Project supports Board adopted policy SD-7 (Environmental Leadership) by reducing adverse environmental impacts, reducing pollution and proactively engaging customers and other stakeholders.

Benefits:	The Project involves the improvement and long-term closure of a former landfill site. Objectives of the Project include remediating the NCLF and Lot 31 to be in compliance with current requirements and regulations, which are designed to ensure that construction-related and post-closure activities associated with the Project site would not pose a threat to human health and the environment, to minimize potential impacts to sensitive receptors, public health and the environment by reducing infiltration and improving water quality of storm water runoff from the Site and reducing the chance for direct contact with solid waste and waste constituents to meet regulatory standards. The Project will reduce potential impacts on the community by minimizing the potential for release of hazardous materials into the environment and providing a benefit to public health.
Cost/Budgeted:	Approved multi-year project 2016-2023 for \$7,470,098
Alternatives:	Adopt the Initial Study and Mitigated Negative Declaration and Mitigation Monitoring and Reporting Program and approve the Project; return to staff for further study; or reject the Initial Study and Mitigated Negative Declaration.
Affacted Dartics	City of Sogramonta Sogramonta County Environmental Management Department and the general nublic

Affected Parties: City of Sacramento, Sacramento County Environmental Management Department, and the general public.

Coordination: Environmental Services, Legal, Grid Assets, Community Engagement, Sustainable Communities, City of Sacramento, Sacramento County Environmental Management Department, United Auburn Indian Community of the Auburn Rancheria, Shingle Springs Rancheria and the general public.

Presenter: Kim Crawford, Environmental Specialist

Additional Links: Draft and Final North City Landfill Closure IS/MND – <u>www.smud.org/ceqa</u>

SUBJECT

North City Landfill Closure Project

ITEM NO. (FOR LEGAL USE ONLY)

ITEMS SUBMITTED AFTER DEADLINE WILL BE POSTPONED UNTIL NEXT MEETING.

Sacramento Municipal Utility District

North City Landfill Closure Project

Final Initial Study and Proposed Mitigated Negative Declaration • State Clearinghouse Number 2021010226 • April 16, 2021





Powering forward. Together.

Sacramento Municipal Utility District

North City Landfill Closure Project

Final Initial Study and Proposed Mitigated Negative Declaration • State Clearinghouse Number 2021010226 • April 16, 2021

Lead Agency:

Sacramento Municipal Utility District 6201 S Street, MS H201 Sacramento, CA 95817-1899

or

P.O. Box 15830 MS H201 Sacramento, CA 95852-1830 Attn: Kim Crawford 916.732.5063 or kim.crawford@smud.org

Prepared by:

Ascent Environmental 455 Capitol Mall, Suite 300 Sacramento, CA 95814 Contact: Marianne Lowenthal Marianne.Lowenthal@ascentenvironmental.com



North City Landfill Closure Project April 2021

TABLE OF CONTENTS

Ex	ecutiv	ve Summary	. 1
	Proje Findir Cumu Grow	luction ct Description ngs ulative Impacts th-Inducing Impacts mination	1 1 1 2
1	In	ntroduction1	-1
	1.1 1.2 1.3 1.4	Project Overview Environmental Process Summary Mitigation Measures CEQA Determination	I-1 I-3
2	С	omments and Responses2	2-1
	2.1 2.2	Introduction2 Responses to Comments	
3	С	hanges to Draft IS/MND Text3	3-1
	3.1	Changes to Draft IS/MND Text	3-1
4	Μ	litigation Monitoring and Reporting Program4	-1
	4.1 4.2 4.3	Introduction Mitigation Implementation and Monitoring Mitigation Enforcement	1-1
5	Li	ist of Preparers5	j -1
	5.1 5.2	Sacramento Municipal Utility District	
6	R	eferences6	5-1

Appendices

Appendix A North City Landfill Project Draft Initial Study/Mitigated Negative Declaration

List of Tables

Table 2-1. List of Commenters
Table 4-1. Mitigation Monitoring and Reporting Program4-2



ACRONYMS AND OTHER ABBREVIATIONS

CalRecycle	California Department of Resources Recycling and Recovery
CCR	California Code of Regulations
CEQA	California Environmental Quality Act
DTSC	California Department of Toxic Substances Control
EMD	Sacramento County environmental management Department
IS	Initial Study
LEA	Local Enforcement Agency
MMRP	mitigation monitoring and reporting program
MND	Mitigated Negative Declaration
NAHC	California Native American Heritage Commission
NCLF	North City Landfill
NPDES	National Pollutant Discharge Elimination System
RWQCB	Regional Water Quality Control Board
SMUD	Sacramento Municipal Utility District
TCR	Tribal cultural resource



EXECUTIVE SUMMARY

Introduction

This Initial Study/Mitigated Negative Declaration (IS/MND) has been prepared to evaluate the potential physical environmental impacts associated with Sacramento Municipal Utility District's (SMUD) North City Landfill Closure Project (project) in compliance with the California Environmental Quality Act (CEQA). SMUD is the lead agency responsible for complying with the provisions of CEQA.

Project Description

SMUD is proposing a landfill closure project of two properties with historical landfill activities, in compliance with California Department of Resources Recycling and Recovery (CalRecycle) requirements and the California Code of Regulations (CCR) Title 27 solid waste regulations, as regulated by Sacramento County Environmental Management Department (EMD). Sacramento County EMD is the Local Enforcement Agency (LEA) in Sacramento County. The project would include demolition of concrete slab and piers, grading the site for proper drainage, importing soil for the soil cover, constructing a gravel maintenance road, transmission tower maintenance pads and the final soil cover, and developing site drainage improvements and erosion control. Upon completion of landfill closure activities, a post-remediation site monitoring and maintenance plan would be implemented as part of the project to address issues such as site inspections, environmental monitoring, cover maintenance, utility construction, and maintenance of existing and future utilities.

Findings

As lead agency for compliance with CEQA requirements, SMUD finds that the project would be implemented without causing a significant adverse impact on the environment. Mitigation measures for potential impacts associated with Biological Resources, Cultural Resources, Hazards and Hazardous Materials, and Tribal Cultural Resources would be implemented as part of SMUD's project through adoption of a mitigation monitoring and reporting program (MMRP).

Cumulative Impacts

CEQA requires lead agencies to assess whether a project's incremental effects are significant when viewed in connection with the effects of other past, present, and foreseeable future projects. Based on the analysis presented in the Draft IS/MND, the project would not contribute incrementally to considerable environmental changes when considered in combination with other projects in the area. Therefore, the potential cumulative environmental effects of the project were determined to be less than cumulatively considerable. All identified potentially significant impacts would be mitigated to less than significant.



Growth-Inducing Impacts

SMUD exists as a public agency to supply electrical energy to customers in the Sacramento area. It has an obligation to serve all new development approved by the local agencies and Sacramento County. SMUD does not designate where and what new development may occur.

Determination

On the basis of this evaluation, SMUD concludes:

- The project does not have the potential to degrade the quality of the environment, substantially reduce the habitat of a fish or wildlife species, cause a fish or wildlife population to drop below self-sustaining levels, threaten to eliminate a plant or animal community, substantially reduce the number or restrict the range of a rare or endangered species, or eliminate important examples of the major periods of California history or prehistory.
- The project would not achieve short-term environmental goals to the disadvantage of long-term environmental goals.
- The project would not have impacts that are individually limited, but cumulatively considerable.
- The project would not have environmental effects that would cause substantial adverse effects on human beings, either directly or indirectly.
- No substantial evidence exists to demonstrate that the project would have a substantive negative effect on the environment.

Crawford

4/16/21

Date

Kim Crawford Environmental Management Specialist



1 INTRODUCTION

1.1 **Project Overview**

The Sacramento Municipal Utility District (SMUD) is proposing a landfill closure project of two properties with historical landfill activities, in compliance with California Department of Resources Recycling and Recovery (CalRecycle) requirements and the California Code of Regulations (CCR) Title 27 solid waste regulations, as regulated by Sacramento County environmental management Department (EMD). Sacramento County EMD is the Local Enforcement Agency (LEA) in Sacramento County. The project would include demolition of concrete slab and piers, grading the site for proper drainage, importing soil for the soil cover, constructing a gravel maintenance road, transmission tower maintenance pads and the final soil cover, and developing site drainage improvements and erosion control. Upon completion of landfill closure activities, a post-remediation site monitoring and maintenance plan would be implemented as part of the project to address issues such as site inspections, environmental monitoring, cover maintenance, utility construction, and maintenance of existing and future utilities.

1.2 Environmental Process Summary

1.2.1 Review of the Draft IS/MND

Copies of the Draft IS/MND were made available in hard copy form for public review at SMUD offices (Customer Service Center and East Campus Operations Center), posted on SMUD's public website, and distributed to the State Clearinghouse via the Governor's Office of Planning and Research. A notice of intent was distributed to property owners and occupants of record within 1,000 feet of the project site and 200 feet from the haul route. The 30-day public review period began on January 21, 2021 and ended on February 22, 2021. SMUD held an online public meeting on February 4, 2021. Four comment letters were received during the comment period. These comment letters and SMUD's written responses to each comment received are presented in Section 2.0 of this document. As noted in Section 2.0, the conclusions presented in the Draft IS/MND were not altered in response to comments received.

1.2.2 Preparation of the Final IS/MND

The comment letters were reviewed, and responses were prepared (see Section 2.0). Based on the comments received, there were no new environmental effects identified. The Final IS/MND does not incorporate any changes to the project description or to the Initial Study checklist responses in the Draft IS/MND (provided as Appendix A of this Final IS/MND).



CEQA Guidelines

CEQA Guidelines Section 15073.5 provides the conditions for determining if recirculation of a negative declaration is required before adoption. Section 15073.5(a) states:

A lead agency is required to recirculate a negative declaration when the document must be substantially revised after public notice of its availability has previously been given pursuant to Section 15072, but prior to adoption.

According to Section 15073.5(b), a substantial revision is defined as:

(1) A new, avoidable significant effect is identified, and mitigation measures or project revisions must be added in order to reduce the effect to insignificance, or

(2) The lead agency determines that the proposed mitigation measures or project revisions will not reduce potential effects to less than significance and new measures or revisions must be required.

SMUD has determined that none of the aforementioned conditions were satisfied following public notice; therefore, recirculation of the Draft IS/MND is not required. SMUD, as the lead agency, may proceed to present the Final IS/MND to the SMUD Board for action.

Circumstances under which recirculation is not required include:

(1) Mitigation measures are replaced with equal or more effective measures pursuant to Section 15074.1.

(2) New project revisions are added in response to written or verbal comments on the project's effects identified in the proposed negative declaration which are not new avoidable significant effects.

(3) Measures or conditions of project approval are added after circulation of the negative declaration which are not required by CEQA, which do not create new significant environmental effects and are not necessary to mitigate an avoidable significant effect.

(4) New information is added to the negative declaration which merely clarifies, amplifies, or makes insignificant modifications to the negative declaration. (Section 15073.5[c])

No changes to the checklist in the Draft IS/MND is required; therefore, recirculation of the Draft IS/MND is not required.



1.3 Mitigation Measures

This section presents the mitigation measures SMUD would implement to address potential impacts on Biological Resources (as addressed in 3.4 of the Draft IS/MND), Cultural Resources (as addressed in 3.5 of the Draft IS/MND), Hazards and Hazardous Materials (as addressed in 3.9 of the Draft IS/MND), and Tribal Cultural Resources (as addressed in 3.18 of the Draft IS/MND). These measures reflect text revisions as documented in the Final IS/MND.

1.3.1 Biological Resources

As discussed in Section 3.4, "Biological Resources" of the Draft IS/MND, elderberry shrubs are located within 20 feet of the project footprint and the closest soil disturbance to the shrubs is approximately 50 feet. Although removal of elderberry shrubs would not occur, there is potential for direct and indirect impacts on elderberry shrubs, such as excessive dust created by construction activities depositing on elderberry shrub leaves and grading in proximity to the shrubs causing damage to the roots. These activities could adversely affect the health and vigor of the shrubs, ultimately resulting in their death and the loss of valley elderberry longhorn beetles that inhabit the shrubs. Direct or indirect incidental take of habitat for a federally listed species is considered a potentially significant impact.

Implementation of Mitigation Measure 3.4-1 would minimize impacts on valley elderberry longhorn beetle by avoiding the elderberry shrubs, documenting the location of the shrubs on work orders, implementing worker environmental awareness training, fencing or flagging an avoidance area at least 20 feet from the dripline of the elderberry shrubs, watering of the site would reduce dust that could affect the health and vigor of the shrubs, and conducting biological monitoring during rough grading activities of the infiltration pond. With implementation of Mitigation Measure 3.4-1, the potential impact on valley elderberry longhorn beetle would be reduced to a **less-than-significant** level.

Mitigation Measure 3.4-1: Avoid Elderberry Shrubs

To maintain the health and vigor of elderberry shrubs, SMUD shall avoid the elderberry shrubs and implement the following incidental take avoidance measure:

1. No grading would occur within 20 feet of the dripline of the elderberry shrubs.

SMUD shall implement the following impact avoidance measures for activities conducted between 20 and 100 feet of elderberry shrubs to avoid incidental take during construction:

1. The presence of elderberry shrubs in the construction area and vicinity will be documented on work orders, and the SMUD project manager will be informed.



- 2. A qualified biologist shall provide training for all contractors, work crews, and any on-site personnel on the status of valley elderberry longhorn beetle, its host plant and habitat, the need to avoid damaging the elderberry shrubs, and the possible penalties for non-compliance.
- 3. A 20-foot exclusion boundary around elderberry shrubs will be clearly flagged or fenced in the field and marked on construction plans, and signs will be posted with the following information: "This area is habitat of the valley elderberry longhorn beetle, a threatened species, and must not be disturbed. This species is protected by the Endangered Species Act of 1973, as amended. Violators are subject to prosecution, fines, and imprisonment." The signs shall be clearly readable and must be maintained for the duration of construction.
- 4 The excluded zone will be designated an Environmentally Sensitive Area and a biological monitor will be required to supervise rough grading of the infiltration pond. The monitor will have the authority to stop work if personnel are out of compliance with the valley elderberry longhorn beetle avoidance measures or if there is a risk that incidental take may occur.
- 5 Watering of the site for dust suppression will help reduce the amount of dust that could affect the health and vigor of the elderberry shrubs.

There are no known occurrences of either Swainson's Hawk or white-tailed kite in the immediate vicinity of the project site. However, because several mature trees are present in the surrounding area and because occurrences of these two species nesting within urban areas have been documented, there is a potential that either species could nest near or adjacent to the project site. If so, there is a potential that construction activities at the project site could disturb active nests, resulting in nest abandonment, which would be considered a significant impact.

In addition to providing potential nesting sites for Swainson's hawk and white-tailed kite, mature trees in the general project area could support nests of common raptors, including Cooper's hawk, red-tailed hawk (*Buteo jamaicensis*), red-shouldered hawk (*Buteo lineatus*), and great horned owl (*Bubo virginianus*). In addition to common raptors, trees adjacent to the project site may also support other common nesting birds. The nests of common raptors and other common birds are protected under Sections 3503 and 3503.5 of California Fish and Game Code.

Implementation of Mitigation Measure 3.4-2 would ensure that the project would not result in disturbance to or loss of nesting birds by either undertaking activities outside of nesting bird season or implementing buffers around active nests during the nesting bird season. Therefore, the impact to nesting Swainson's hawk, white-tailed kite, and other nesting birds would be reduced to a **less-than-significant** level.



<u>Mitigation Measure 3.4-2: Avoid or Minimize Effects on Nesting Swainson's Hawk,</u> <u>White-Tailed Kite, and Other Nesting Birds</u>

The following measures shall be implemented to avoid or minimize loss of active Swainson's hawk, white-tailed kite, and other raptor nests:

- If construction (including vegetation removal) would occur during the nesting season (between February 1 and August 31), a SMUD project biologist/biological monitor shall conduct pre-construction nesting bird surveys to determine whether birds are nesting in the work area or within 0.25 mile for Swainson's hawk and 500 feet for all other nesting birds of the project site.
- The pre-construction nesting bird surveys will identify on-site bird species and any nest-building behavior. If no nesting Swainson's hawks are found on or within 0.25 mile of the project site or if no nesting birds are found on or within 500 feet of the project site during the pre-construction clearance surveys, construction activities may proceed as scheduled.
- If pre-nesting behavior is observed but an active nest of common nesting bird has not yet been established (e.g., courtship displays but no eggs in a constructed nest), a nesting bird deterrence and removal program will be implemented. Such deterrence methods include removal of the previous year's nesting materials and removal of partially completed nests in progress. After a nest is situated and identified with eggs or young, it is considered to be "active," and the nest cannot be removed until the young have fledged.
- If active Swainson's hawk nests are found within the nest survey area, the construction contractor shall avoid impacts on such nests by establishing a no-disturbance buffer around the nest. Monitoring of the nest by a qualified biologist during construction activities shall be required if the activity has the potential to adversely affect the nest. Based on guidance for determining a project's potential for affecting Swainson's hawks (Swainson's Hawk Technical Advisory Committee 2000), projects in urban areas have a low risk of adversely affecting nests greater than 600 feet from project activities. Therefore, 600 feet is anticipated to be the adequate buffer size for protecting nesting Swainson's hawks from disturbances associated with the project. However, the qualified biologist shall consult with CDFW to confirm the adequacy of the no-disturbance buffer and/or whether the buffer may be reduced based on the biologist's professional judgment.
- If an active white-tailed kite nest or nest of a common bird species is found on or within 500 feet of the project site during construction, a "noconstruction" buffer zone will be established around the active nest (usually a minimum radius of 50 feet for passerine birds and 500 feet for raptors) to



minimize the potential for disturbance of the nesting activity. The project biologist/biological monitor will determine and flag the appropriate buffer size required, based on the species, specific activities being conducted, tolerances of the species, and the nest location. Project activities will resume in the buffer area when the project biologist/biological monitor has determined that the nest(s) is (are) no longer active or the biologist/biological monitor has determined that with implementation of an appropriate buffer, work activities would not disturb the bird's nesting behavior.

 If special-status bird species are found nesting on or within 500 feet of the project site, the project biologist/biological monitor shall notify SMUD's project manager to notify CDFW or USFWS, as appropriate, within 24 hours of the first nesting observation.

1.3.2 Cultural Resources

The City of Sacramento's Lot 31 contains some construction and demolition debris beneath the surface from historical landfill operation. In addition, areas within Lot 31 have further been substantially altered through the installation of a large stormwater retention basin at the eastern extent of the project site. Given these factors, the project site has low sensitivity for buried prehistoric archaeological resources within SMUD's North City Landfill (NCLF) property and low-to-moderate sensitivity for buried prehistoric archaeological resources within the City's Lot 31. While Lot 31 was on the northern edge of historical disposal activities and was altered by installation of a stormwater retention basin, there is a low-to-moderate potential for pockets of buried historic archaeological resources elsewhere within Lot 31.

Implementation of Mitigation Measure 3.5-1 would reduce potential impacts to archaeological resources discovered during project construction activities to a *less-than-significant* level by requiring preservation options and proper curation if significant artifacts are recovered.

Mitigation Measure 3.5-1: Worker awareness and response for discovery of previously unknown cultural resources

In the event that a prehistoric archeological site (such as any unusual amounts of stone, bone, or shell) or a historic-period archaeological site (such as concentrated deposits of bottles or bricks with makers marks, amethyst glass, or other historic refuse), is uncovered during grading or other construction activities, all ground-disturbing activity within 100 feet of the discovery shall be halted until a qualified archaeologist can assess the significance of the find. SMUD will be notified of the potential find and a qualified archeologist shall be retained to investigate its significance. If the find is a prehistoric archeological site, the appropriate Native American group shall be notified. Any previously undiscovered resources found during construction will be recorded on appropriate California Department of Parks and Recreation 523 forms and evaluated for significance under all applicable



regulatory criteria. If the archaeologist determines that the find does not meet the CRHR standards of significance for cultural resources, construction may proceed. If the find is determined to be significant by the qualified archaeologist (i.e., because the find is determined to constitute either an historical resource or a unique archaeological resource), the archaeologist shall work with SMUD to follow accepted professional standards such as further testing for evaluation or data recovery, as necessary. If artifacts are recovered from significant historic archaeological resources, they shall be housed at a qualified curation facility. The results of the identification, evaluation, and/or data recovery program for any unanticipated discoveries shall be presented in a professional-quality report that details all methods and findings, evaluates the nature and significance of the resources, analyzes and interprets the results.

Historic-period pieces (e.g., bottles, bricks, etc.), if encountered, are only considered potentially significant and requiring evaluation pursuant to this measure within the Lot 31 portion of the project site.

There are no known past cemeteries or burials on the project site or immediate area. However, because earthmoving activities associated with project construction would occur, there is potential to encounter buried human remains or unknown cemeteries in areas with little or no previous disturbance.

Implementation of Mitigation Measure 3.5-2 would reduce potential impacts related to human remains to a *less-than-significant* level by requiring work to stop if suspected human remains are found, communication with the county coroner, and the proper identification and treatment of the remains consistent with the California Health and Safety Code and the California Native American Historical, Cultural, and Sacred Sites Act.

Mitigation Measure 3.5-2: Halt ground disturbance upon discovery of human remains

Consistent with the California Health and Safety Code and the California Native American Historical, Cultural, and Sacred Sites Act, if suspected human remains are found during construction, all work shall be halted in the immediate area and place an exclusion zone (lath and flagging) around the burial. The Principal Investigator will notify the City of Sacramento Police Department, who will in turn notify the county coroner to determine the nature of the remains. The coroner shall examine all discoveries of suspected human remains within 48 hours of receiving notice of a discovery on private or State lands (Health and Safety Code Section 7050.5[b]). If the coroner determines that the remains are those of a Native American, he or she shall contact the NAHC by phone within 24 hours of making that determination (Health and Safety Code Section 7050[c]). The NAHC shall then assign a most likely descendant to serve as the main point of Native American contact and consultation. Following the coroner's findings, the MLD, in consultation with the City, shall determine the ultimate treatment and disposition of the remains.



1.3.3 Hazards and Hazardous Materials

Excavated materials are generally not expected to be hauled off site and would be buried within the landfill and place under the proposed cover. However, while the construction and demolition debris layer of the landfill is known to be approximately 3 to 18 feet thick, the thickness throughout the site is not well known. Thus, the municipal layer, beneath the construction and demolition debris layer, could be encountered, particularly where excavation would be deeper along the drainage bench on the eastern slope of the NCLF property. Municipal waste may contain household hazardous products, such as bleach, cleansers, asbestos, and other waste from domestic disposal that could be released into the environment.

Implementation of Mitigation Measure 3.9-1 would minimize impacts on accidental release into the environment because if a potentially hazardous material is encountered, it would be evaluated for reburial at the site or removal. This would ensure that any discovered hazardous materials would not be released into the environment or cause a substantial hazard to this public. Thus, this impact would be a reduced a *less-than-significant* level.

Mitigation Measure 3.9-1: Manage accidental discovery of hazardous materials

In the event that unknown potentially hazards items, which were not identified in previous site investigations, are discovered during earth moving activities, all ground-disturbing activities within 50 feet shall be halted until a qualified SMUD employee or SMUD representative can assess the conditions on the site. SMUD will notify the LEA (Sacramento County EMD), if appropriate, to determine if it is appropriate to rebury the potentially hazardous materials. SMUD will also consult with other regulatory agencies such as the DTSC or RWQCB, as necessary, to determine the appropriate disposal method and location. If it is determined that the hazardous material cannot be re-incorporated into the project site, it shall be hauled by a qualified hauler to an appropriate waste disposal facility.

1.3.4 Tribal Cultural Resources

Consultation with United Auburn Indian Community and Shingle Springs revealed that the project site is considered culturally sensitive. Although the California Native American Heritage Commission (NAHC) Sacred Lands File was positive, neither Tribe identified a Tribal cultural resource (TCR). Therefore, it is possible that yet-undiscovered TCRs could be encountered or damaged during ground-disturbing construction activities. Implementation of Mitigation Measures 3.18-1 and 3.18-2 would reduce impacts to TCRs to a *less-than-significant* level by requiring notification of tribal representatives prior to earth-disturbing activities and, in the case of a discovery, appropriate treatment and proper care of significant TCRs.



Mitigation Measure 3.18-1: Avoid Tribal Cultural Resource; Post Ground Disturbance

A minimum of seven days prior to beginning earthwork, clearing and grubbing, or other soil disturbing activities, SMUD shall contact the Tribes with the proposed earthwork start-date and a Tribal Representative or Tribal Monitor shall be invited to inspect the project site, including any soil piles, trenches, or other disturbed areas, within the first five days of groundbreaking activity, or as appropriate for the type and size of project. During this inspection, a Tribal Representative or Tribal Monitor may provide an on-site meeting for construction personnel information on TCRs and workers awareness brochure.

If any TCRs are encountered during this initial inspection, or during any subsequent construction activities, Mitigation Measure 3.18-2 shall be implemented.

Mitigation Measure 3.18-2: Unanticipated Discoveries of Potential TCRs

If any suspected TCRs are discovered during ground disturbing construction activities, including midden soil, artifacts, chipped stone, exotic rock (nonnative), or unusual amounts of baked clay, shell, or bone, all work shall cease within 100 feet of the find. Appropriate Tribal Representative(s) shall be immediately notified and shall determine if the find is a TCR (pursuant to PRC section 21074). The tribal representative will make recommendations for further evaluation and treatment, as necessary.

Preservation in place is the preferred alternative under CEQA and the Tribes' protocols, and every effort must be made to preserve the resources in place, including through project redesign. Culturally appropriate treatment may be, but is not limited to, processing materials for reburial, minimizing handling of cultural objects, leaving objects in place within the landscape, returning objects to a location within the project area where they will not be subject to future impacts. The Tribe does not consider curation of TCRs to be appropriate or respectful and request that materials not be permanently curated, unless approved by the Tribe. Treatment that preserves or restores the cultural character and integrity of a Tribal Cultural Resource may include Tribal Monitoring, culturally appropriate recovery of cultural objects, and reburial of cultural objects or cultural soil.

1.4 CEQA Determination

SMUD has determined that although the project could have a significant effect on the environment, a significant effect would not occur with implementation of the aforementioned mitigation measures because the proposed mitigation measures would reduce the effects of any impacts to below the established thresholds of significance. Therefore, SMUD published the proposed MND and supporting IS on January 21, 2021, and SMUD's Board of Directors will consider adoption of the MND at a Board meeting on May 20, 2021.



North City Landfill Closure Project April 2021

This page intentionally left blank.



2 COMMENTS AND RESPONSES

2.1 Introduction

The Draft IS/MND for the project was circulated for a 30-day public review period (January 21, 2021 to February 22, 2021). During the public comment period, SMUD received four comment letters, including two comment letters from agencies and two from interested members of the public (see Table 2-1)

Table 2-1. List of Commenters	
-------------------------------	--

Letter Number	Name	
1	Will Scheffler, REHS	
	Sacramento County	
	February 10, 2021	
2	Angela Nguyen-Tan, Environmental Scientist	
	Central Valley Regional Water Quality Control Board	
	February 19, 2021	
3	Corey Brown, Attorney at Law	
	February 19, 2021	
4	Stephen Green, President	
	Save the American River Association	
	February 21, 2021	

2.2 **Responses to Comments**

The comment letters identified above and SMUD's responses to comments are provided on the following pages.



Environmental Management Department

Marie Woodin, Director



Letter	
1	

1-1

February 10, 2021

Kim Crawford SMUD 6201 S Street Sacramento, CA 95817

Dear Ms. Crawford:

SUBJECT: LEA COMMENTS ON INITIAL STUDY/MITIGATED NEGATIVE DECLARATION FOR NORTH CITY LANDFILL CLOSURE PROJECT – APN: 001-0160-034-0000, 001-0160-018-0000, AND 003-0032-031-0000

Authority and The Sacramento County Environmental Management Department (EMD) is certified Background by the California Department of Resources, Recycling, and Recovery (CalRecycle) to act as the Local Enforcement Agency (LEA) within the cities and County of Sacramento. EMD is authorized by Division 30 of the Public Resources Code (PRC), section 43209, and Title 14 of the California Code of Regulations (14 CCR), sections 18051 and 18084, to enforce solid waste laws and regulations.

On January 25, 2021, EMD received notification of SMUD's Notice of Availability/Intent to Adopt the Mitigated Negative Declaration (MND) for the Initial Study (IS) for the North City Landfill Closure Project, located at SMUD's North City Substation at North B Street, in Sacramento. Via email correspondence with SMUD on January 4, 2021, EMD provided comments on a previous draft of the IS/MND. In consultation with CalRecycle staff, EMD provides the following additional comments.

LEA 1) Based upon the information provided, the project work would be conducted on three parcels; APN 001-0160-034-0000, 001-0160-018-0000, and 003-Comments 0032-031-0000. The first two of these parcels form SMUD's North City Substation property while the third, Parcel 031, is owned by the City of Sacramento. Both properties are currently regulated by EMD as closed 1-2 landfills that predate current California solid waste regulations. The SMUD North City Substation landfill is identified in CalRecycle's Solid Waste Information System (SWIS) website as 34-CR-0005 and Sacramento's Parcel 031 is identified as 34-CR-0009. 2) The IS/MND describes SMUD's plan to dismantle the current on-site electrical substation and install a soil cover across SMUD's 12 acre North 1-3 City Substation landfill property and across 1.5 acres of Sacramento's Parcel 031 property in order to bring both landfill properties into compliance with

> 11080 White Rock Road • Rancho Cordova, California 95670 • fax (916) 875-8513 Environmental Compliance (916) 875-8550 • Environmental Health (916) 875-8440 saccounty.net • emd.saccounty.net



Contact

SMUD North City Landfill Closure Project February 10, 2021 Page 2

is 2 cu si E fu 2 a a a a	surrent applicable State Minimum Standards (SMS). A 2-foot thick soil cover is proposed over waste which would be compacted over rough grades. This cont thick cover should suffice to bring the two landfill properties into compliance with SMS for final cover (27CCR 21140) based on the current ite conditions. Please note that additional requirements may be issued by MD in the future if the site conditions significantly change or in the event of uture post-closure land-use changes and/or development pursuant to 7CCR 21190. EMD will continue to inspect both the North City Substation and Parcel 031 sites on a quarterly basis after the sites have been graded and capped. Any issues noted during inspections related to the maintenance and repair of the cover, drainage, and erosion controls will be noted on the negotiation reports and issued to the property owner/s.	1-3 cont.
3) S a	Section 2.3.3 "Project Schedule on Page 18 indicates that the projected is inticipated to begin during the second quarter of 2022 and would be completed by late 2022 and involve construction over a period of 6-9 months.	1-4
4) M th e: h: th w it sl di sl si o o	The proposed schedule and completion timeframe is acceptable to EMD. Mitigation Measure 3.9-1 on Page 69 of the IS/MND indicates that in the event hat contaminated soils or potentially hazardous items are discovered during earth moving activities, all ground-disturbing activities within 50 feet shall be halted until a qualified SMUD employee or SMUD representative can assess the conditions on the site. The mitigation measure also indicates that SMUD will notify the LEA (Sacramento County EMD), if appropriate, to determine if t is appropriate to rebury the potentially hazardous materials. If it determined hat the hazardous material cannot be re-incorporated into the project site, it hall be hauled by a qualified contractor to an appropriate, permitted waste lisposal facility. Please note that EMD, as the LEA, only ensures compliance with SMS as they apply to solid waste. Any hazardous contamination at the ite should be reviewed and addressed in consultation with the Department of Toxic Substance or the Central Valley Regional Water Quality Control Board.	1-5
5) T m sl to p th ss c c c in	The IS/MND also indicates on Page 69 that while landfill gas generation and nigration potential is very low, it is possible that landfill gas migration may whift based on the placement of the soil cover and cap. SMUD has committed to continue monitoring landfill gas migration using the existing landfill gas berimeter and in-waste monitoring system to help ensure methane levels at the property boundary are in compliance with state requirements for subsurface combustible gas migration control. Please note that there is incurrently no landfill gas extraction/control system on either SMUD's North City Substation property or Sacramento's Parcel 031. If methane concentrations exceed 5% by volume in air at any perimeter monitoring wells, installation of a landfill gas extraction/control system will be required pursuant to 27CCR 20921 - 20939.	1-6
lf you (916) 59	have any questions regarding this letter, please contact me at 91-6995.	



North City Landfill Closure Project April 2021

SMUD North City Landfill Closure Project February 10, 2021 Page 3

Sincerely,

Will Soffle

Will Scheffler, REHS Environmental Specialist III Solid Waste Program

JL:WS:la

c: Dawn Liang, CalRecycle (via LEA Portal) Todd Del Frate, CVRWQCB Gregory Ruiz, DTSC

W/DATA/SCHEFFLER/LEA/SOLID WAS TEVFACILITIES/SMUD NORTH CITY SUBSTATION/CEQA/SMUD NORTH CITY CEQA LEA COMMENT LETTER_021021.DOCX



	Sacramento County
Letter 1	Will Scheffler, REHS
	February 10, 2021

- 1-1 The comment provides an overview of the Sacramento County Environmental Management Department's (EMD's) role as the Local Enforcement Agency (LEA) within the cities and County of Sacramento, and other introductory remarks. This comment does not raise environmental issues or concerns regarding the adequacy, accuracy, or completeness of the environmental document. The comment is noted and will be provided to the SMUD Board for review during project consideration of the project for approval. No further response is necessary.
- 1-2 The comment includes details related to the ownership of the project site, noting that it is listed on CalRecycle's Solid Waste Information System website. This comment does not raise environmental issues or concerns regarding the adequacy, accuracy, or completeness of the environmental document. The comment is noted and will be provided to the SMUD Board for review during project consideration of the project for approval. No further response is necessary.
- 1-3 The comment describes the project proposed in the IS/MND and notes that additional requirements may be issued for the site by EMD if the site conditions substantially change or in the event that future post-closure land use changes and/or development occur on the site. This comment does not raise environmental issues or concerns regarding the adequacy, accuracy, or completeness of the environmental document. The comment is noted and will be provided to the SMUD Board for review during project consideration of the project for approval. No further response is necessary.
- 1-4 The comment expresses approval of the project schedule. This comment does not raise environmental issues or concerns regarding the adequacy, accuracy, or completeness of the environmental document. The comment is noted and will be provided to the SMUD Board for review during project consideration of the project for approval. No further response is necessary.
- 1-5 The comment addresses Mitigation Measure 3.9-1, noting that any hazardous contamination at the project site should be reviewed and addressed in consultation with the California Department of Toxic Substances Control (DTSC) or the Central Valley Regional Water Quality Control Board (RWQCB). The comment accurately notes the appropriate review process and agencies in the event of encountering hazardous contamination, and these edits have been incorporated into the Final IS/MND. Note that other edits have been made to this mitigation measure to provide additional clarity. These changes are presented in Chapter 3, "Changes to the Draft IS/MND Text."



Mitigation Measure 3.9-1 of the Draft IS/MND has been revised to read as follows:

Mitigation Measure 3.9-1: Manage accidental discovery of hazardous materials

In the event that contaminated soils or unknown potentially hazards items, which were not identified in previous site investigations, are discovered during earth moving activities, all ground-disturbing activities within 50 feet shall be halted until a qualified SMUD employee or SMUD representative can assess the conditions on the site. SMUD will notify the LEA (Sacramento County EMD), if appropriate, to determine if it is appropriate to rebury the potentially hazardous materials. <u>SMUD will also consult with other regulatory agencies such as the DTSC or RWQCB, as necessary, to determine the appropriate disposal method and location.</u> If it is determined that the hazardous material cannot be re-incorporated into the project site, it shall be hauled by a qualified hauler to an appropriate waste disposal facility.

The correction does not alter the conclusions with respect to the significance of any environmental impact.

1-6 The comment states that, although landfill gas generation and migration potential is very low, it is possible that landfill gas migration may shift based on the placement of the soil cover. As noted by the comment, landfill gas monitoring would continue as part of the post-remediation monitoring and maintenance plan, as described in Draft IS/MND Section 2.3.4.4, Post-Remediation Monitoring and Maintenance Plan. The comment also notes that if methane concentrations exceed 5 percent by volume in air at any perimeter monitoring wells, installation of a landfill gas extraction/control system will be required. The comment notes the applicable exceedance threshold, and these edits have been incorporated into the Final IS/MND. These changes are presented in Chapter 3, "Changes to the Draft IS/MND Text."

The text in the first paragraph on page 23 of the Draft IS/MND has been revised to read as follows:

A landfill gas collection and control system, including a flare, would not be required because only low levels of methane have been detected at the project site. Landfill gas would be monitored post-remediation, via landfill gas monitoring probes located along the perimeter of the property, to ensure landfill gas is not migrating offsite. If methane concentrations exceed 5 percent by volume in air at any perimeter monitoring wells, installation of a landfill gas extraction/control system will be required (26 CCR 20921-20939). Future use of the site may potentially include recreation, pending deeding of the land to the City, and other utility improvements. Details and funding related to these actions are unknown at this time, cannot be known at the time of release of this document, and when they are undertaken would constitute separate efforts from the project (i.e., would be analyzed as separate project under CEQA).



Thus, because a meaningful evaluation of these speculative activities is not possible, they are not discussed further in this IS/MND.

The correction does not alter the conclusions with respect to the significance of any environmental impact.







2-1

2-2

Central Valley Regional Water Quality Control Board

19 February 2021

Kim Crawford Sacramento Municipal Utility District 6201 S Street, Mail Stop H201 Sacramento, CA 95817

COMMENTS TO REQUEST FOR REVIEW FOR THE MITIGATED NEGATIVE DECLARATION, NORTH CITY LANDFILL CLOSURE PROJECT, SCH#2021010226, SACRAMENTO COUNTY

Pursuant to the State Clearinghouse's 21 January 2021 request, the Central Valley Regional Water Quality Control Board (Central Valley Water Board) has reviewed the *Request for Review for the Mitigated Negative Declaration* for the North City Landfill Closure Project, located in Sacramento County.

Our agency is delegated with the responsibility of protecting the quality of surface and groundwaters of the state; therefore our comments will address concerns surrounding those issues.

I. Regulatory Setting

Basin Plan

The Central Valley Water Board is required to formulate and adopt Basin Plans for all areas within the Central Valley region under Section 13240 of the Porter-Cologne Water Quality Control Act. Each Basin Plan must contain water quality objectives to ensure the reasonable protection of beneficial uses, as well as a program of implementation for achieving water quality objectives with the Basin Plans. Federal regulations require each state to adopt water quality standards to protect the public health or welfare, enhance the quality of water and serve the purposes of the Clean Water Act. In California, the beneficial uses, water quality objectives, and the Antidegradation Policy are the State's water quality standards. Water quality standards are also contained in the National Toxics Rule, 40 CFR Section 131.36, and the California Toxics Rule, 40 CFR Section 131.38.

The Basin Plan is subject to modification as necessary, considering applicable laws, policies, technologies, water quality conditions and priorities. The original Basin Plans were adopted in 1975, and have been updated and revised periodically as required, using Basin Plan amendments. Once the Central Valley Water Board has adopted a Basin Plan amendment in noticed public hearings, it must be approved by the State Water Resources Control Board (State Water Board), Office of Administrative Law (OAL) and in some cases, the United States Environmental

KARL E. LONGLEY ScD, P.E., CHAIR | PATRICK PULUPA, ESQ., EXECUTIVE OFFICER

11020 Sun Center Drive #200, Rancho Cordova, CA 95670 | www.waterboards.ca.gov/centralvalley



	rth City Landfill Closure Project - 2 - cramento County	19 February 2021	
	Protection Agency (USEPA). Basin Plan amender they have been approved by the OAL and in some (3) years, a review of the Basin Plan is completed of existing standards and evaluates and prioritizes information on the <i>Water Quality Control Plan for a</i> <i>River Basins</i> , please visit our website: http://www.waterboards.ca.gov/centralvalley/water	e cases, the USEPA. Every three that assesses the appropriateness s Basin Planning issues. For more the Sacramento and San Joaquin	
	Antidegradation Considerations All wastewater discharges must comply with the A Board Resolution 68-16) and the Antidegradation the Basin Plan. The Antidegradation Implementat at: <u>https://www.waterboards.ca.gov/centralvalley/water</u> 05.pdf	Implementation Policy contained in ion Policy is available on page 74	2-2 cont.
	In part it states:		
	Any discharge of waste to high quality waters mus or control not only to prevent a condition of pollution also to maintain the highest water quality possible benefit to the people of the State.	on or nuisance from occurring, but	
	This information must be presented as an analysis impacts of the discharge on water quality, as mea concentrations and applicable water quality object	sured by background	
	The antidegradation analysis is a mandatory elem Discharge Elimination System and land discharge (WDRs) permitting processes. The environmenta potential impacts to both surface and groundwater	Waste Discharge Requirements I review document should evaluate	
П.	Permitting Requirements		Т
	Construction Storm Water General Permit Dischargers whose project disturb one or more activity less than one acre but are part of a larger in total disturbs one or more acres, are required to General Permit for Storm Water Discharges Association Disturbance Activities (Construction General Permit Order No. 2009-0009-DWQ. Construction activity clearing, grading, grubbing, disturbances to the grexcavation, but does not include regular maintena the original line, grade, or capacity of the facility. requires the development and implementation of a Plan (SWPPP). For more information on the Construction State Water Resources Control Board website at: http://www.waterboards.ca.gov/water_issues/program	common plan of development that o obtain coverage under the ciated with Construction and Land nit), Construction General Permit subject to this permit includes ound, such as stockpiling, or nce activities performed to restore The Construction General Permit a Storm Water Pollution Prevention struction General Permit, visit the	2-3

mm.materbourds.ou.

<u>ml</u>

T



19 February 2021

North City Landfill Closure Project - 3 -Sacramento County

Phase I and II Municipal Separate Storm Sewer System (MS4) Permits¹

The Phase I and II MS4 permits require the Permittees reduce pollutants and runoff flows from new development and redevelopment using Best Management Practices (BMPs) to the maximum extent practicable (MEP). MS4 Permittees have their own development standards, also known as Low Impact Development (LID)/postconstruction standards that include a hydromodification component. The MS4 permits also require specific design concepts for LID/post-construction BMPs in the early stages of a project during the entitlement and CEQA process and the development plan review process.

For more information on which Phase I MS4 Permit this project applies to, visit the Central Valley Water Board website at:

http://www.waterboards.ca.gov/centralvalley/water issues/storm water/municipal p ermits/

For more information on the Phase II MS4 permit and who it applies to, visit the State Water Resources Control Board at:

http://www.waterboards.ca.gov/water_issues/programs/stormwater/phase_ii_munici pal.shtml

Industrial Storm Water General Permit

Storm water discharges associated with industrial sites must comply with the regulations contained in the Industrial Storm Water General Permit Order No. 2014-0057-DWQ. For more information on the Industrial Storm Water General Permit, visit the Central Valley Water Board website at:

http://www.waterboards.ca.gov/centralvalley/water_issues/storm_water/industrial_ge_neral_permits/index.shtml

Clean Water Act Section 404 Permit

If the project will involve the discharge of dredged or fill material in navigable waters or wetlands, a permit pursuant to Section 404 of the Clean Water Act may be needed from the United States Army Corps of Engineers (USACE). If a Section 404 permit is required by the USACE, the Central Valley Water Board will review the permit application to ensure that discharge will not violate water quality standards. If the project requires surface water drainage realignment, the applicant is advised to contact the Department of Fish and Game for information on Streambed Alteration Permit requirements. If you have any questions regarding the Clean Water Act Section 404 permits, please contact the Regulatory Division of the Sacramento District of USACE at (916) 557-5250.

Clean Water Act Section 401 Permit – Water Quality Certification

If an USACE permit (e.g., Non-Reporting Nationwide Permit, Nationwide Permit, Letter of Permission, Individual Permit, Regional General Permit, Programmatic

¹ Municipal Permits = The Phase I Municipal Separate Storm Water System (MS4) Permit covers medium sized Municipalities (serving between 100,000 and 250,000 people) and large sized municipalities (serving over 250,000 people). The Phase II MS4 provides coverage for small municipalities, including non-traditional Small MS4s, which include military bases, public campuses, prisons and hospitals.



North City Landfill Closure Project - 4 -Sacramento County 19 February 2021

General Permit), or any other federal permit (e.g., Section 10 of the Rivers and Harbors Act or Section 9 from the United States Coast Guard), is required for this project due to the disturbance of waters of the United States (such as streams and wetlands), then a Water Quality Certification must be obtained from the Central Valley Water Board prior to initiation of project activities. There are no waivers for 401 Water Quality Certifications. For more information on the Water Quality Certification, visit the Central Valley Water Board website at: https://www.waterboards.ca.gov/centralvalley/water issues/water quality certification

Waste Discharge Requirements – Discharges to Waters of the State

If USACE determines that only non-jurisdictional waters of the State (i.e., "nonfederal" waters of the State) are present in the proposed project area, the proposed project may require a Waste Discharge Requirement (WDR) permit to be issued by Central Valley Water Board. Under the California Porter-Cologne Water Quality Control Act, discharges to all waters of the State, including all wetlands and other waters of the State including, but not limited to, isolated wetlands, are subject to State regulation. For more information on the Waste Discharges to Surface Water NPDES Program and WDR processes, visit the Central Valley Water Board website at:<u>https://www.waterboards.ca.gov/centralvalley/water_issues/waste_to_surface_water/</u>

Projects involving excavation or fill activities impacting less than 0.2 acre or 400 linear feet of non-jurisdictional waters of the state and projects involving dredging activities impacting less than 50 cubic yards of non-jurisdictional waters of the state may be eligible for coverage under the State Water Resources Control Board Water Quality Order No. 2004-0004-DWQ (General Order 2004-0004). For more information on the General Order 2004-0004, visit the State Water Resources Control Board website at:

https://www.waterboards.ca.gov/board_decisions/adopted_orders/water_quality/200 4/wqo/wqo2004-0004.pdf

Dewatering Permit

If the proposed project includes construction or groundwater dewatering to be discharged to land, the proponent may apply for coverage under State Water Board General Water Quality Order (Low Threat General Order) 2003-0003 or the Central Valley Water Board's Waiver of Report of Waste Discharge and Waste Discharge Requirements (Low Threat Waiver) R5-2018-0085. Small temporary construction dewatering projects are projects that discharge groundwater to land from excavation activities or dewatering of underground utility vaults. Dischargers seeking coverage under the General Order or Waiver must file a Notice of Intent with the Central Valley Water Board prior to beginning discharge.

For more information regarding the Low Threat General Order and the application process, visit the Central Valley Water Board website at:

http://www.waterboards.ca.gov/board_decisions/adopted_orders/water_quality/2003/ wqo/wqo2003-0003.pdf 2-4 cont.



North City Landfill Closure Project - 5 -Sacramento County

19 February 2021

For more information regarding the Low Threat Waiver and the application process, visit the Central Valley Water Board website at:

https://www.waterboards.ca.gov/centralvalley/board_decisions/adopted_orders/waivers/r5-2018-0085.pdf

Limited Threat General NPDES Permit

If the proposed project includes construction dewatering and it is necessary to discharge the groundwater to waters of the United States, the proposed project will require coverage under a National Pollutant Discharge Elimination System (NPDES) permit. Dewatering discharges are typically considered a low or limited threat to water quality and may be covered under the General Order for *Limited Threat Discharges to Surface Water* (Limited Threat General Order). A complete Notice of Intent must be submitted to the Central Valley Water Board to obtain coverage under the Limited Threat General Order. For more information regarding the Limited Threat General Order and the application process, visit the Central Valley Water Board website at:

https://www.waterboards.ca.gov/centralvalley/board_decisions/adopted_orders/gene ral_orders/r5-2016-0076-01.pdf

NPDES Permit

If the proposed project discharges waste that could affect the quality of surface waters of the State, other than into a community sewer system, the proposed project will require coverage under a National Pollutant Discharge Elimination System (NPDES) permit. A complete Report of Waste Discharge must be submitted with the Central Valley Water Board to obtain a NPDES Permit. For more information regarding the NPDES Permit and the application process, visit the Central Valley Water Board website at: https://www.waterboards.ca.gov/centralvalley/help/permit/

If you have questions regarding these comments, please contact me at (916) 464-0335 or Angela.Nguyen-Tan@waterboards.ca.gov.

angthe Agyan In

Angela Nguyen-Tan Environmental Scientist

cc: State Clearinghouse unit, Governor's Office of Planning and Research, Sacramento



	Central Valley Regional Water Quality Control Board
Letter 2	Angela Nguyen-Tan, Environmental Scientist
	February 19, 2021

- 2-1 The comment provides introductory remarks to the comment letter. This comment does not raise environmental issues or concerns regarding the adequacy, accuracy, or completeness of the environmental document. The comment is noted and will be provided to the SMUD Board for review during project consideration of the project for approval. No further response is necessary.
- 2-2 The comment provides information related to the Basin Plan and Antidegradation Policy. The Basin Plan and Antidegradation Policy are not applicable to the project because no water would be discharged to waters of the state or United States (see Draft IS/MND Section 2.3.4.1, Water Pollution Control Plan). No further response is necessary.
- 2-3 The comment identifies general permitting requirements, related to the State Water Resources Control Board's Construction General Plan Order No. 2009-0009-DWQ. As discussed in the first paragraph under Draft IS/MND Section 2.3.4.1, Water Pollution Control Plan, "on-site drainage would be redirected toward the proposed drainage ditch and infiltration pond. Runoff from the project would not come into contact with any waters of the state or United States. Thus, there would be no construction general permit required from the State Water Resources Control Board." As further discussed, SMUD would also implement a water pollution control plan that, "would identify best management practices that address excavation areas, stockpile areas, street entrances and exits, construction vehicle maintenance areas, water tanks, dust suppression activities, and postconstruction site stabilization." No changes to the document are required in response to this comment.
- 2-4 The comment lists regulatory requirements for the Phase I and II Municipal Separate Storm Sewer System, the Industrial Storm Water General Permit Order No. 2014-0057-DWQ, Clean Water Act Permits, Waste Discharge requirements, Dewatering Permits, Limited Threat General National Pollutant Discharge Elimination System (NPDES) permit, and NPDES permits. As noted above under response to comment 2-2 and 2-3, on-site drainage would be redirected toward the proposed drainage ditch and infiltration pond. These regulatory requirements would not apply to the project. No changes to the document are required.



Letter 3

Corey Brown

Attorney at Law 510 21* Street Sacramento, CA 95811 <u>cibrownci@icloud.com</u> – (916) 947-7109

February 19, 2021

RE: North City Landfill Closure Project Draft Initial Study And Mitigated Negative Declaration – Comments (Delivered Via Email to: Kim.Crawford@SMUD.org)

Ms. Kim Crawford Sacramento Municipal Utilities District 6201 S Street Sacramento, CA 95811

Dear Ms. Crawford:

Thank you for this opportunity to comment on the Sacramento Municipal Utilities District's North City Landfill Closure Project Draft Initial Study and Mitigated Negative Declaration.

The purpose of this letter is to urge SMUD to incorporate a more natural contour to the final project design that better reflects the subject property's riverside location and future use as part of a riverside park.

First, I would like to commend SMUD for proposing the remediation of this site and the eventual transfer of the property to the City of Sacramento as an addition to Sutter's Landing Park. SMUD's efforts are a continuation of your commendable commitment to protecting the environment while meeting the energy needs of your ratepayers. Like many others in our community, I am proud to be a long-term SMUD customer and greatly appreciate and support SMUD's leadership on energy conservation, advancement of renewable energy, reduction of greenhouse gases, and many other activities. I would also like to commend SMUD for choosing to use native grasses in this project rather than exotic or ornamental species.

Second, I would like to underscore the importance of the subject property to the environment and to your ratepayers. The property that SMUD has agreed to convey to the City of Sacramento sits adjacent to and extends into the American River Parkway and the Lower American River. The Lower American River is designated under both the California and the United States Wild and Scenic Rivers Acts because of its extraordinary natural resources and recreational values. The American River Parkway receives about 8 million visitor days per year.

The American River Parkway Plan's policies for the applicable Woodlake Area include:

"Protect, enhance, and expand native habitats that benefit fish and wildlife species including creation of seasonable wetlands habitat, grassland restoration for raptor foraging habitat, and restoration of riparian and woodland habitat." (Section 10.16)

Raptor foraging habitat is very relevant to this project.

3-1

3-2



The Parkway Plan includes specific provisions that apply to adjacent lands including the subject property:	Ī
"Development immediately adjacent to the Parkway shall respect the intent of the Parkway goals by reducing visual impacts through context sensitive site planning and building design." (Section 7.25, American River Parkway Plan).	
Furthermore, the Urban American River Parkway Preservation Act provides, in part, that:	
"(A)ctions of state and local agencies with regard to land use decisions shall be consistent with the American River Parkway Plan" (California Public Resources Code, beginning with Section 5840).	
The environmental assessment recognizes that:	
"three species likely to occur in or immediately adjacent to the project site (include): valley elderberry longhorn beetle, Swainson's hawk (Buteo Swainsoni), and white-tailed kite" and th the "project has the potential to adversely affect" these protected species.	at
White-tailed kites are a listed "fully protected" species, Swanson's hawks are a listed threatened species, and the Valley elderberry long-horn beetles are a listed threatened species.	
In addition, the City of Sacramento plans to construct the Two Rivers Trail across the northern portion the subject property and has an agreement with Blue Diamond to purchase the adjacent property as a addition to Sutter's Landing Park. The work that SMUD does on the subject property will be highly visi from these locations that will become public sites within a very reasonable period of time.	in 3-4
These factors together justify SMUD's decision to incorporate native grasses into the project as proposed. These factors also provide significant reasons why SMUD should design the project to mimi more natural contours that are appropriate for this riverside parcel. With careful design, this can be done consistent with the remediation requirements. SMUD should also explore the feasibility of plant wildlife friendly bushes and other plants where consistent with the remediation requirements and not interfering with the overhead transmission lines. The net result of taking these additional mitigation actions will be a safely remediated property that will be better enjoyed by SMUD customers for many generations to come, as well as a healthier Lower American River environment.	ing 3-5 t
I offer the following comments on some specific environmental assessment provisions:	T
 The project design includes establishing a trench along the eastern portion of the subject property and across the northern portion of the City's Lot 31 to transport water to the infiltration basin. SMUD should evaluate whether the trench would inhibit wildlife passage and, if so, incorporate design features that would facilitate wildlife moving across the trench. This could include incorporating a cover across portions of the trench or other design features. This area provides habitat for coyotes and other wildlife. Design the trench and infiltration basin to benefit wildlife to the extent consistent with remediation. 	3-6
requirements.	T



 Minimize the size of the pads that will be constructed around the electrical transmission lines and the gravel roads that will provide maintenance access to those sites. Design the roads in a wildlife- friendly manner, to the extent feasible. 	3-7
 Page 23, line #5: Insert "and wildlife habitat" after "recreation" as a continuing use of the property. Page 26, Section 3.1.1 (Environmental Setting): Revise to recognize that the environmental setting includes the Wild and Scenic Lower American River, American River Parkway, and habitat for a wide 	I з-8
variety of wildlife including sensitive species. This section should also recognize the project site is an adjacent property to the American River Parkway and that provisions of the American River Parkway Plan and the Urban American River Parkway Preservation Act are applicable.	3-9
• Page 27: Revise to indicate the property will be highly visible as an addition to Sutter's Landing Park, from the adjacent Blue Diamond property that will be added to the Park, and from the City's Two Rivers Trail that will be constructed within the foreseeable future. The discussion of visual impacts should be further revised to indicate the project will incorporate a contour that mimics a more natural riverside setting. This could serve as mitigation to visual impacts.	3-10
 Page 28: This discussion indicates "the area would appear as relatively smooth soil graded to allow water to flow to the west." This should be revised to read: "this area will incorporate contours that mimic a natural riverside setting while facilitating the flow of water to the west." 	3-11
 Page 39: See discussion above regarding the trenches. Pages 43-46: As discussed above, the environmental assessment recognizes the project will impact 	I 3-12
sensitive species. Incorporating a more natural contour for the property and native plants, along with the expanded habitat footprint, can compensate for these impacts.	3-13
 Page 66: SMUD should continue to coordinate with officials at Courtyard School to ensure the project includes sufficient safeguards to protect school children and employees. 	3-14
 Pages 75-76: As discussed above, this section should be re-written to incorporate a natural contour that is more appropriate given its location next to the American River/American River Parkway and its intended use as an addition to Sutter's Landing Park.] ³⁻¹⁵
For these reasons, I fully encourage SMUD to incorporate a contour of the property that more closely mimics a natural riverside setting and other wildlife-friendly features, consistent with meeting the various remediation requirements.	3-16

Thank you in advance for considering these comments.

Sincerely,

Corey Brown

cc. Mr. Rob. Kerth, SMUD Board of Directors, Ward 5



Lattor 3	Corey Brown, Attorney at Law
Leller J	Corey Brown, Attorney at Law February 19, 2021

- 3-1 The comment expresses appreciation for the project and notes that SMUD plans to deed to project site to the City of Sacramento. This comment does not raise environmental issues or concerns regarding the adequacy, accuracy, or completeness of the environmental document. The comment is noted and will be provided to the SMUD Board for review during project consideration of the project for approval. No further response is necessary.
- 3-2 The comment provides text from an American River Parkway Plan policy applicable to the Woodlake Area and notes that raptor foraging habitat is relevant to the project. Use of the project site as foraging habitat by Swainson's hawk and other raptors is described in the Draft IS/MND on pages 45-46. As discussed in the last paragraph on page 45 of the Draft IS/MND, "Although the temporary disturbance to foraging habitat would occur, there is adjacent foraging habitat in parcels next to the site and along the north shore of the American River; thus, no mitigation for the temporary disturbance to foraging habitat is required." No changes to the document are necessary.
- 3-3 The comment lists specific provisions of the Parkway Plan and the Urban American River Parkway Preservation Act. The comment also correctly describes that whitetailed kites, Swainson's hawks, and valley elderberry longhorn beetle are specialstatus species. Special-status species are discussed in Draft IS/MND Section 3.4, Biological Resources. This comment does not raise environmental issues or concerns regarding the adequacy, accuracy, or completeness of the environmental document. The comment is noted and will be provided to the SMUD Board for review during project consideration of the project for approval. No further response is necessary.
- 3-4 The comment states that the project site would be highly visible from the adjacent Blue Diamond site and future sections of the City's Two Rivers Trail. This comment is noted. Section 3.1, "Aesthetics," addresses the potential impacts on the visual character or quality of public view of the project site. No specific comments related to the analysis were provided; thus no further response is necessary.
- 3-5 The comment recommends that SMUD incorporate additional mitigation measures of natural contours into the project site and plantings of wildlife friendly bushes and other vegetation. CEQA Guidelines Section 15126.4(3) states that mitigation measures are not needed for effects that are not found to be significant. Because the Draft IS/MND identifies mitigation measures that, if adopted, will reduce all significant impacts related to aesthetics and biological resources to a less-than-significant level, the suggested measure are not considered necessary to be incorporated into the project. In addition, given that SMUD is granting the property to the City of Sacramento, the City would have discretion on what types of plantings



it chooses to install on the property and how best to contour the landscape to enhance its plans for the property following completion of the project. No changes to the document are required.

Please see response to comment 3-11 for a discussion related to the feasibility of incorporating contours into the project site.

3-6 The comment states that the project design includes establishing a trench along the eastern portion of the subject property and across the northern portion of the City's Lot 31 to transport water to the infiltration basin. The comment states that SMUD should evaluate whether the trench would inhibit wildlife passage and, if so, incorporate design features that would facilitate wildlife moving across the trench. This could include incorporating a cover across portions of the trench or other design features. This area provides habitat for coyotes and other wildlife.

The comment further states the trench and infiltration basin be designed to benefit wildlife to the extent consistent with remediation requirements. As described in Page 16 of the IS/MND, in subsection titled Drainage Improvements, and as shown in Figure 2-2 of the IS/MND, the project includes a drainage ditch. The drainage ditch would collect surface runoff from the NCLF property and would continue across the northern portion of the City's Lot 31 towards the proposed shallow infiltration basin. The infiltration basin would have a maximum slope of 0.33 percent, whereas the drainage ditch will have a slope of at most 0.5 percent. The drainage swales would be approximately 15 feet wide and 2 feet deep, and lined with an erosion control fabric and seeded with native grasses for erosion control. The low slope, and the fact that the drainage ditch would be an earthen ditch covered with grasses, would allow wildlife to cross the drainage ditch. Thus, the drainage ditch would not inhibit wildlife passage as the commenter stated may be possible.

As designed, the drainage ditch and infiltration basin would benefit local wildlife as the drainage ditch and infiltration basin would provide grasses and forbs that would serve as foraging opportunities and/or shelter for certain wildlife species.

- 3-7 The comment recommends minimizing the size of the transmission line maintenance pads and access roads. The transmission tower maintenance pads and gravel maintenance road were designed to meet minimum requirements to successfully perform future access, maintenance, and repair of the transmission towers. Further minimizing the size of the pads and access roads could result in potential safety issues and the inability to access the transmission towers to conduct needed electrical maintenance, which are needed to provide safe and reliable power to SMUD's customers. No changes to the document are necessary.
- 3-8 The comment recommend inserting "and wildlife habitat" after "recreation" as a continuing use of the property. As discussed in the first paragraph on page 23, "[f]uture use of the site may potentially include recreation, pending deeding of the



land to the City, and other utility improvements. Details and funding related to these actions are unknown at this time, cannot be known at the time of release of this document." Thus, because the specific uses of the project site by the City are unknown, no changes to the document are necessary or appropriate.

3-9 The comment requests revisions to the aesthetics section to reflect the project site's proximity to the Wild and Scenic Lower American River and American River Parkway, as well as the project site's use as sensitive species wildlife habitat. The project site is located outside of the American River Parkway Plan project boundary (Sacramento County 2008). Visual impacts of the project from the American River and areas within the American River Parkway Plan project boundary are addressed in Section 3.1 of the Draft IS/MND, "Aesthetics." The comment is correct in stating that the Lower American River is listed as a Wild and Scenic river for its recreation values. However, the project would not affect access to the river or otherwise diminish recreational uses of the waterway or adjacent trails. No changes to the document are necessary.

The commenter states that the Section 3.1.1 should recognize that the project site is habitat for wildlife, including sensitive species. Consistent with the commenter's request, Section 3.4, "Biological Resources" of the Draft IS/MND, addresses wildlife occurrences, including sensitive species occurrences, on the project site. No changes to the document are necessary.

3-10 The comment requests that changes to the Draft IS/MND be made to incorporate contours that mimic a natural riverside setting while facilitating flow of water to the west, as mitigation measures to address visual impacts. CEQA Guidelines Section 15126.4(3) states that mitigation measures are not needed for effects that are not found to be significant. Thus, because no significant impacts on aesthetic resources have been identified, no mitigation measures are required. No changes to the document are necessary.

Please see response to comment 3-11 for a discussion related to the feasibility of incorporating contours into the project site.

3-11 The comment recommends revisions to the document to indicate that the project would include incorporation of "contours that mimic a natural riverside setting while facilitating the flow of water to the west." The NCLF property would be graded so that runoff would drain primarily to the east; west-flowing runoff would be minimized to the extent feasible as addressed in Section 2.3.1 of the Draft IS/MND. The NCLF property would be deeded to the City once the state minimum standards are met for the landfill soil cover. The City has indicated a preference for the landfill soil cover to be constructed with a consistent slope to facilitate future post-remediation maintenance activities such as mowing. Further, contouring to resemble a more natural condition could increase the chances of ponding, erosion, and other accumulation of on-site runoff, which would not be consistent with the requirements associated with closure of a landfill. This comment addresses the design of the project and does not raise environmental issues or concerns regarding the adequacy, accuracy, or



completeness of the environmental document. The comment is noted for consideration by the Board during project approval. No further response is necessary.

- 3-12 The comment references page 39 of the Draft IS/MND and refers to earlier comments in the letter about the drainage ditch. Refer to response to comment 3-6.
- 3-13 The comment states that more natural contours built into the project site, incorporation of native plants, and expansion of habitat areas would be beneficial to sensitive species. Impacts on sensitive species are addressed in Section 3.4 of the Draft IS/MND, "Biological Resources." This section includes a description of the effects of the project on sensitive species, and include mitigation measures that would reduce these impacts to a less-than-significant level. While the comment recommends additional mitigation measures, it is unclear how additional mitigation measures would reduce significant environmental impacts. In addition, given that SMUD is granting the property to the City of Sacramento, the City would have discretion on what types of plantings it chooses to install on the property following the following completion of the project. No changes to the document are necessary.

Please see response to comment 3-10 for a discussion related to incorporation of contours into the project site and response to comment 4-6, for a discussion related to incorporation of native plants into the project site.

- The comment recommends continued coordination with officials at Courtyard 3-14 School to ensure that the project includes sufficient safeguards to protect school children and employees. The project is designed to ensure that constructionrelated and post-closure activities associated would not pose a threat to human health and the environment. As discussed in Section 3.9, "Hazards and Hazardous Materials" of the Draft IS/MND under discussion c), "...compliance with existing laws and regulations regarding the transportation, use, and disposal of hazardous materials would protect the public health and the environment during construction of the project and use of the haul routes. Existing hazardous materials on the project site, such as contaminated soils and remnants from the former municipal landfill, may present a health risk to construction workers, ...however, this would occur at a distance greater than 0.25 mile from the school and would be required to comply with existing laws and regulations regarding the transportation, use, and disposal of hazardous materials. These regulations are specifically designed to protect the public health and the environment and must be adhered to during project construction and operation." Thus, because construction and operation of the project would not pose a health risk to students or employees at Courtyard School, no changes to the document are necessary.
- 3-15 The comment recommend incorporation of natural contours into the project site. See response to comment 3-10.
- 3-16 The comment summarizes recommendations related to the project description. See responses to comments 3-1 through 3-15.



Letter 4

SAVE THE AMERICAN RIVER ASSOCIATION

8836 Greenback lane, Suite C Orangevale, CA 95662 916-936-4555 E-mail <u>info@sarariverwatch.org</u>

February 21, 2021

Sacramento Municipal Utility District 6201 S Street Sacramento, CA 95817 Attn: Kim Crawford – Delivered via E-mail <u>kim.crawford@smud.org</u>

RE: Comments on SMUD's North City Landfill Closure Project Draft Initial Study and Mitigated Negative Declaration.

Save the American River Association (SARA) appreciates the opportunity to comment on the draft initial study and mitigated negative declaration. We are supportive of SMUD's plans to mitigate this site and transfer the property to the City of Sacramento which will make it an addition to Sutter's Landing Park.

We offer the following comments:

 The following statement appears on Page 19: "Excavated soil: Excavated soil are not expected to be hauled off site. However, if excavated soil cannot be consolidated into the rough grading of the NCLF property and Lot 31, it would be sampled and the results submitted to the LEA. If hazardous waste is identified, it would remain on-site or otherwise be disposed of in accordance with direction from the LEA (Local Enforcement Agency)." The study documents that contaminated soil that exceeds environmental screening levels has been found on the site. Page 110 contains the following statement: "... the site contains soil contaminated with metals, petroleum hydrocarbons, and semi-volatile organic compounds were at the surface of the NCLF site; and dieldrin and arsenic exceeding environmental screening levels were found approximately 1.5 feet below ground surface within the Lot 31 parcel. PCBs and 4-1

4-2



dioxins/furans were also found on site, but in concentration below environmental screening levels." SARA's position is that the contaminated soil should be rem	cont.
 SMUD existing North City Substation on the site is to be dismantled. Once removed, SARA's position is that there sl be extensive boring in that area to determine if contaminate soil exists. 	
• East flowing drainage on the property would be directed to drainage ditch where it would flow to an infiltration pond. S should determine whether wildlife would have difficulty trav across the ditch. Part of the ditch could be covered providi path for wildlife to cross the ditch. SARA is pleased that SI going to provide grading so that west flowing water runoff w be minimized and that "no surface runoff would reach the American River or otherwise come in contact with the water the state."	SMUD veling ng a 44 MUD is vould
 The following statement appears on Page 23: "Future use of the site may potentially include recreation, pending deeding of the land to the City, and other utility improvements." That statement should be rewritten as follows: "Wildlife habitat will be the primary future use of the site al- with recreation since the Two Rivers Trail would run throug site." 	-
 The following statement appears on Page 43: "28 special-status wildlife species and 17 special-status p species have potential to occur in the project area (Append Species ranges and habitat requirements were further evalu- to determine potential for occurrence on the project site. Because it is highly disturbed, the project site does not con- suitable habitat for any of the special-status plant species. Therefore, no special-status plant species are expected to on the project site. Refer to Appendix B for additional detail of the 28 special-status wildlife species, three species are 	ix B). uated 46 Itain



considered likely to occur in or immediately adjacent to the project site: valley elderberry longhorn beetle, Swainson's hawk (Buteo swainsoni), and white-tailed kite (Elanus leucurus)." SMUD is planning to plant native grasses on the project site. As part of the mitigation, SMUD also should plant wildlife friendly native plant species on the site such as Blue Elderberry shrubs. In addition to the three special-status wildlife species, other birds and wildlife will be using the site.

• The surface of the site is predominately flat. American River Parkway stakeholder organizations would like SMUD to incorporate a more natural contour to the final project design that better reflects the subject property's riverside location and future use as part of a riverside park.

Please give careful consideration to SARA's comments. Thank you.

Sincerely,

Stephen Green President

Cc: Rob Kerth, SMUD Board of Directors, Ward 5 Brandon Rose, SMUD Board of Directors, Ward 1 SARA Board of Directors 4-6 cont.

4-7



	Save the American River Association
Letter 4	Stephen Green, President
	February 21, 2021

- 4-1 The comment provide introductory remarks to the letter. This comment is noted. No further response is required.
- 4-2 The comment recommends that contaminated soils are removed from the project site. The project is not a clean closure project, which would entail that all waste and contaminated soil is removed. This project would bring a pre-regulation closed disposal site in compliance with current state minimum standards and regulations. The purpose of this project is to cover the waste and contaminated soil with an engineered landfill soil cover. Implementation of the project would reduce the chance for direct contact with waste constituents, minimize potential for release of hazardous materials into the environment, reduce infiltration of rainwater into waste, and improve the quality of stormwater runoff from the site. This project provides a benefit to the environment and public health by these improvements and is consistent with other pre-regulation disposal site closures within the larger 130-acre historical landfill area. Please see Section 3.9, "Hazards and Hazardous Materials" of the Draft IS/MND, for a discussion of impacts related to contaminated soils on the project site.
- 4-3 The comment recommends boring of the project site to determine if contaminated soils exist. As discussed in the second paragraph under Section 2.1, "Background Information," after the new Station E substation is operational, the existing North City substation would be dismantled. Dismantling the existing substation and construction of the new Station E substation were evaluated in a CEQA document prepared in 2014 (SMUD 2014), and are not subject to evaluation in this IS/MND. The project includes demolition of the North City substation concrete slab and piers (see Section 2.3.1 of the Draft IS, "Project Component").

After the North City substation is dismantled, SMUD does not plan to conduct additional soil testing. The North City substation was constructed on top of an area that historically operated as a disposal site, where the City burned waste from 1940 to 1949. As characterized in Draft IS/MND Section 3.9, "Hazards and Hazardous Materials," contaminated soil conditions exist at the NCLF property, including underneath the substation, from historic landfilling at the site. Results from a previous soil investigation for potential PCB contamination within the substation indicated that PCB was detected in two of eight samples ranging from 0.8 to 1 parts per million which is below environmental screening levels (see fourth bullet on page 65 of the Draft IS/MND). There is no evidence that the shallow fill material beneath the substation is contaminated due to the substation. SMUD has no record of a release from substation equipment. By installing the soil cover, the



project would reduce potential impacts on the community by minimizing the potential for release of hazardous materials into the environment.

The comment does not indicate that any significant environmental impact would occur due to implementation of the project. No changes to the Draft IS/MND are necessary.

- 4-4 The comment expresses concern that wildlife may have difficulty traveling across the drainage ditch. Please see response to comment 3-6.
- 4-5 The comment requests that changes to the document to state that future uses of the site consist of wildlife habitat and recreation associated with the Two Rivers Trails. While SMUD intends to deed the property to the City of Sacramento once the state minimum standards for the landfill cover are met, details and funding related to actions the City may take are unknown at this time and cannot be known at the time of release of this document. No changes to the document are necessary.
- 4-6 The comment states that wildlife-friendly native plant species, such as Blue Elderberry shrubs should be planted on the project site, in addition to native grasses, noting that these plants could provide mitigation for the project. The comment correctly states that the project includes planting of natives grasses (see the first bullet on page 18 of the Draft IS/MND). Native grasses are the preferred vegetation type for this project due to their shallow root system. Plant species such as the Blue Elderberry shrub are not preferred due to the potential of deep root systems that have the potential to penetrate the 2-foot soil cover and provide a pathway for stormwater to encounter the capped landfill materials.

In regard to the use of wildlife-friendly native plant species as mitigation for the project, CEQA Guidelines Section 15126.4(3) states that mitigation measures are not needed for effects that are not found to be significant. The comment does not indicate a significant impact that could be mitigated through native plant species plantings; thus it does not need to be incorporated into the document. In addition, given that SMUD is granting the property to the City of Sacramento, the City would have discretion on what types of plantings it chooses to install on the property following completion of the project. No changes to the document are necessary.

4-7 The comment recommends incorporated a natural contour into the final project design. See response to comment 3-11.



This page intentionally left blank.



3 CHANGES TO DRAFT IS/MND TEXT

This section presents specific text changes made to the Draft IS/MND since its publication and public review. The changes are presented in the order in which they appear in the original document and are identified by the Draft IS/MND page number. Text deletions are shown in strikethrough (strikethrough), and text additions are shown in underline (underline).

It should be noted that the following revisions do not change the intent or content of the analysis or effectiveness of mitigation measures presented in the Draft IS/MND and do not necessitate recirculation of the Draft IS/MND or preparation of an Environmental Impact Report.

3.1 Changes to Draft IS/MND Text

The title to Mitigation Measure 3.5-1 has been added to read as follows:

Mitigation Measure 3.5-1: <u>Worker awareness and response for discovery of</u> previously unknown cultural resources

The title of Mitigation Measure 3.5-2 has been added to read a follows:

Mitigation Measure 3.5-2: <u>Halt ground disturbance upon discovery of human</u> <u>remains</u>

Mitigation Measure 3.9-1 has been revised to read as follows:

Mitigation Measure 3.9-1: Manage accidental discovery of hazardous materials

In the event that contaminated soils or <u>unknown</u> potentially hazards items, <u>which were not identified in previous site investigations</u>, are discovered during earth moving activities, all ground-disturbing activities within 50 feet shall be halted until a qualified SMUD employee or SMUD representative can assess the conditions on the site. SMUD will notify the LEA (Sacramento County EMD), if appropriate, to determine if it is appropriate to rebury the potentially hazardous materials. <u>SMUD will also consult with other regulatory agencies</u> <u>such as the DTSC or RWQCB</u>, as necessary, to determine the appropriate <u>disposal method and location</u>. If it is determined that the hazardous material cannot be re-incorporated into the project site, it shall be hauled by a qualified hauler to an appropriate waste disposal facility.



The text in the first paragraph on page 23 of the Draft IS has been revised to read as follows:

A landfill gas collection and control system, including a flare, would not be required because only low levels of methane have been detected at the project site. Landfill gas would be monitored post-remediation, via landfill gas monitoring probes located along the perimeter of the property, to ensure landfill gas is not migrating offsite. If methane concentrations exceed 5 percent by volume in air at any perimeter monitoring wells, installation of a landfill gas extraction/control system will be required. Future use of the site may potentially include recreation, pending deeding of the land to the City, and other utility improvements. Details and funding related to these actions are unknown at this time, cannot be known at the time of release of this document, and when they are undertaken would constitute separate efforts from the project (i.e., would be analyzed as separate project under CEQA). Thus, because a meaningful evaluation of these speculative activities is not possible, they are not discussed further in this IS/MND.



4 MITIGATION MONITORING AND REPORTING PROGRAM

4.1 Introduction

This mitigation monitoring and reporting program summarizes identified mitigation measures, implementation schedule, and responsible parties for the SMUD North City Landfill Closure Project (project). SMUD will use this mitigation monitoring and reporting program to ensure that identified mitigation measures, adopted as conditions of project approval, are implemented appropriately. This monitoring program meets the requirements of CEQA Guidelines Section 15074(d), which mandates preparation of monitoring provisions for the implementation of mitigation assigned as part of project approval or adoption.

4.2 Mitigation Implementation and Monitoring

SMUD will be responsible for monitoring the implementation of mitigation measures designed to minimize impacts associated with the Project. While SMUD has ultimate responsibility for ensuring implementation, others may be assigned the responsibility of actually implementing the mitigation. SMUD will retain the primary responsibility for ensuring that the Project meets the requirements of this mitigation plan and other permit conditions imposed by participating regulatory agencies.

SMUD will designate specific personnel who will be responsible for monitoring implementation of the mitigation that will occur during project construction. The designated personnel will be responsible for submitting documentation and reports to SMUD on a schedule consistent with the mitigation measure and in a manner necessary for demonstrating compliance with mitigation requirements. SMUD will ensure that the designated personnel have authority to require implementation of mitigation requirements and will be capable of terminating project construction activities found to be inconsistent with mitigation objectives or project approval conditions.

SMUD and its appointed contractor will also be responsible for ensuring that its construction personnel understand their responsibilities for adhering to the performance requirements of the mitigation plan and other contractual requirements related to the implementation of mitigation as part of Project construction. In addition to the prescribed mitigation measures, Table 4-1 (Mitigation Monitoring and Reporting Program) lists each identified environmental resource being affected, the corresponding monitoring and reporting requirement, and the party responsible for ensuring implementation of the mitigation measure and monitoring effort.

4.3 Mitigation Enforcement

SMUD will be responsible for enforcing mitigation measures. If alternative measures are identified that would be equally effective in mitigating the identified impacts, implementation of these alternative measures will not occur until agreed upon by SMUD.



Table 4-1. Mitigation Monitoring and Reporting Program

Checklist Section	Environmental Criteria	Mitigation Measures	Implementation	Monitoring Duration	Respons	sibility
Checkinst Section			Duration		Implementation	Monitoring
Biological Resources	a) Have a substantial adverse effect, either directly or through habitat modifications, on any species identified as a candidate, sensitive, or special-status species in local	Mitigation Measure 3.4-1: Avoid Elderberry Shrubs To maintain the health and vigor of elderberry shrubs, SMUD shall avoid the elderberry shrubs and implement the following incidental take avoidance measure:	Prior to and during construction	During construction	Services N (communicating location I of elderberry shrubs and	SMUD Construction Management Inspector (CMI)
	or regional plans, policies, or regulations, or by the California Department of Fish and Wildlife or the U.S. Fish and Wildlife	 No grading would occur within 20 feet of the dripline of the elderberry shrubs. 			conducting onsite training); and Construction Contractor	
	Service?	SMUD shall implement the following impact avoidance measures for activities conducted between 20 and 100 feet of elderberry shrubs to avoid incidental take during construction:			(remainder of mitigation measure – establish exclusion boundary and	
		 The presence of elderberry shrubs in the construction area and vicinity will be documented on work orders, and the SMUD project manager wil be informed. 	1		dust suppression)	
		 A qualified biologist shall provide training for all contractors, work crews and any on-site personnel on the status of valley elderberry longhorn beetle, its host plant and habitat, the need to avoid damaging the elderberry shrubs, and the possible penalties for non-compliance. 	t 2			
		3. A 20-foot exclusion boundary around elderberry shrubs will be clearly flagged or fenced in the field and marked on construction plans, and signs will be posted with the following information: "This area is habitat of the valley elderberry longhorn beetle, a threatened species, and mus not be disturbed. This species is protected by the Endangered Species Act of 1973, as amended. Violators are subject to prosecution, fines, and imprisonment." The signs shall be clearly readable and must be maintained for the duration of construction.				
		4 The excluded zone will be designated an Environmentally Sensitive Area and a biological monitor will be required to supervise rough grading of the infiltration pond. The monitor will have the authority to stop work if personnel are out of compliance with the valley elderberry longhorn beet avoidance measures or if there is a risk that incidental take may occur.				
		5 Watering of the site for dust suppression will help reduce the amount of dust that could affect the health and vigor of the elderberry shrubs.				
Biological Resources	directly or through habitat modifications, on any species identified as a candidate, sensitive, or special-status species in local	Mitigation Measure 3.4-2: Avoid or Minimize Effects on Nesting Swainson's Hawk, White-Tailed Kite, and Other Nesting Birds The following measures shall be implemented to avoid or minimize loss of active Swainson's hawk, white-tailed kite, and other raptor nests:	Prior to and during construction	Prior to and during construction	SMUD Environmental Services (pre- construction nesting biro surveys and establish	I
	or regional plans, policies, or regulations, or by the California Department of Fish and Wildlife or the U.S. Fish and Wildlife Service?	• If construction (including vegetation removal) would occur during the nesting season (between February 1 and August 31), a SMUD project biologist/biological monitor shall conduct pre-construction nesting bird surveys to determine whether birds are nesting in the work area or within 0.25 mile for Swainson's hawk and 500 feet for all other nesting birds of the project site.	ct d		no-disturbance buffers); and Construction Contractor (avoid impacts on identified nests and communicated to SMUD if active nests found	
		 The pre-construction nesting bird surveys will identify on-site bird species and any nest-building behavior. If no nesting Swainson's hawks are found on or within 0.25 mile of the project site or if no nesting birds are found on 	d		during construction)	



Checklist Section	Environmental Criteria	Mitigation Measures	Implementation	Monitoring Duration	Responsi	bility
			Duration		Implementation	Monitoring
		or within 500 feet of the project site during the pre-construction clearance surveys, construction activities may proceed as scheduled.				
		 If pre-nesting behavior is observed but an active nest of common nesting bird has not yet been established (e.g., courtship displays but no eggs in a constructed nest), a nesting bird deterrence and removal program will be implemented. Such deterrence methods include removal of the previous year's nesting materials and removal of partially completed nests in progress. After a nest is situated and identified with eggs or young, it is considered to be "active," and the nest cannot be removed until the young have fledged. 				
		• If active Swainson's hawk nests are found within the nest survey area, the construction contractor shall avoid impacts on such nests by establishing a no-disturbance buffer around the nest. Monitoring of the nest by a qualified biologist during construction activities shall be required if the activity has the potential to adversely affect the nest. Based on guidance for determining a project's potential for affecting Swainson's hawks (Swainson's Hawk Technical Advisory Committee 2000), projects in urban areas have a low risk of adversely affecting nests greater than 600 feet from project activities. Therefore, 600 feet is anticipated to be the adequate buffer size for protecting nesting Swainson's hawks from disturbances associated with the project. However, the qualified biologist shall consult with CDFW to confirm the adequacy of the no-disturbance buffer and/or whether the buffer may be reduced based on the biologist's professional judgment.				
		• If an active white-tailed kite nest or nest of a common bird species is found on or within 500 feet of the project site during construction, a "no-construction" buffer zone will be established around the active nest (usually a minimum radius of 50 feet for passerine birds and 500 feet for raptors) to minimize the potential for disturbance of the nesting activity. The project biologist/biological monitor will determine and flag the appropriate buffer size required, based on the species, specific activities being conducted, tolerances of the species, and the nest location. Project biologist/biological monitor has determined that the nest(s) is (are) no longer active or the biologist/biological monitor has determined that the nest(s) is (are) no longer active or the biologist/biological monitor has determined that the bird's nesting behavior.				
		 If special-status bird species are found nesting on or within 500 feet of the project site, the project biologist/biological monitor shall notify SMUD's project manager to notify CDFW or USFWS, as appropriate, within 24 hours of the first nesting observation. 				
ultural Resources	b) Cause a substantial adverse change in the significance of an archaeological resource pursuant to Section 15064.5?	Mitigation Measure 3.5-1: Worker awareness and response for discovery of previously unknown cultural resources	During construction	During construction	Construction Contractor	SMUD CMI
		In the event that a prehistoric archeological site (such as any unusual amounts of stone, bone, or shell) or a historic-period archaeological site (such as concentrated deposits of bottles or bricks with makers marks, amethyst glass, or other historic refuse), is uncovered during grading or other construction activities, all ground-disturbing activity within 100 feet of the discovery shall be				



Checklist Section	n Environmental Criteria	Mitigation Massures	Implementation	mentation Rentering Duration	Responsi	bility
Checklist Section	Environmental Criteria	Mitigation Measures	Duration	Monitoring Duration	Implementation	Monitoring
		halted until a qualified archaeologist can assess the significance of the find. SMUD will be notified of the potential find and a qualified archeologist shall be retained to investigate its significance. If the find is a prehistoric archeological site, the appropriate Native American group shall be notified. Any previously undiscovered resources found during construction will be recorded on appropriate California Department of Parks and Recreation 523 forms and evaluated for significance under all applicable regulatory criteria. If the archaeologist determines that the find does not meet the CRHR standards of significance for cultural resources, construction may proceed. If the find is determined to be significant by the qualified archaeologist (i.e., because the find is determined to constitute either an historical resource or a unique archaeological resource), the archaeologist shall work with SMUD to follow accepted professional standards such as further testing for evaluation or data recovery, as necessary. If artifacts are recovered from significant historic archaeological resources, they shall be housed at a qualified curation facility. The results of the identification, evaluation, and/or data recovery program for any unanticipated discoveries shall be presented in a professional-quality report that details all methods and findings, evaluates the nature and significance of the resources, analyzes and interprets the results. Historic-period pieces (e.g., bottles, bricks, etc.), if encountered, are only considered potentially significant and requiring evaluation pursuant to this				
ultural Resources	c) Disturb any human remains, including those interred outside of dedicated cemeteries?	measure within the Lot 31 portion of the project site. Mitigation Measure 3.5-2: Halt ground disturbance upon discovery of human E remains Consistent with the California Health and Safety Code and the California Native American Historical, Cultural, and Sacred Sites Act, if suspected human remains	During construction	During construction	Construction Contractor (observation and stopping work if discovery of human	SMUD CMI
		are found during construction, all work shall be halted in the immediate area and place an exclusion zone (lath and flagging) around the burial. The Principal Investigator will notify the City of Sacramento Police Department, who will in turn notify the county coroner to determine the nature of the remains. The coroner shall examine all discoveries of suspected human remains within 48 hours of receiving notice of a discovery on private or State lands (Health and Safety Code Section 7050.5[b]). If the coroner determines that the remains are those of a Native American, he or she shall contact the NAHC by phone within 24 hours of making that determination (Health and Safety Code Section 7050[c]). The NAHC shall then assign a most likely descendant to serve as the main point of Native American contact and consultation. Following the coroner's findings, the MLD, in consultation with the City, shall determine the ultimate treatment and disposition of the remains.			remains)	
lazards and lazardous Materials	b) Create a significant hazard to the public or the environment through reasonably foreseeable upset and/or accident conditions involving the release of hazardous materials into the environment?	Mitigation Measure 3.9-1: Manage accidental discovery of hazardous materials In the event that contaminated soils or potentially hazards items are discovered during earth moving activities, all ground-disturbing activities within 50 feet shall be halted until a qualified SMUD employee or SMUD representative can assess the conditions on the site. SMUD will notify the LEA (Sacramento County EMD), if appropriate, to determine if it is appropriate to rebury the potentially hazardous materials. If it is determined that the hazardous material cannot be re-incorporated into the project site, it shall be hauled by a qualified hauler to an appropriate waste disposal facility.	During construction	During construction	Construction Contractor (observation and stopping work if unknown potentially hazards items are discovered) and SMUD (if unknown potentially hazards items are discovered by construction contractor)	SMUD CMI



Checklist Section	Environmental Criteria	Mitigation Measures	Implementation Duration	Monitoring Duration	Responsibility		
Checklist Section				Monitoring Duration	Implementation	Monitoring	
Tribal Cultural Resources	 b) A resource determined by the lead agency, in its discretion and supported by substantial evidence, to be significant pursuant to criteria set forth in subdivision (c) of Public Resources Code Section 5024.1. In applying the criteria set forth in subdivision (c) of Public Resource Code Section 5024.1, the lead agency shall consider the significance of the resource to a California Native American tribe? 	Mitigation Measure 3.18-1: Avoid Tribal Cultural Resource; Post Ground Disturbance A minimum of seven days prior to beginning earthwork, clearing and grubbing, or other soil disturbing activities, SMUD shall contact the Tribes with the proposed earthwork start-date and a Tribal Representative or Tribal Monitor shall be invited to inspect the project site, including any soil piles, trenches, or other disturbed areas, within the first five days of groundbreaking activity, or as appropriate for the type and size of project. During this inspection, a Tribal Representative or Tribal Monitor may provide an on-site meeting for construction personnel information on TCRs and workers awareness brochure. If any TCRs are encountered during this initial inspection, or during any subsequent construction activities, Mitigation Measure 3.18-2 shall be implemented.		Prior to and during construction	SMUD Environmental Services and Tribal representative or monitor	SMUD Environmental Services	
Tribal Cultural Resources	 b) A resource determined by the lead agency, in its discretion and supported by substantial evidence, to be significant pursuant to criteria set forth in subdivision (c) of Public Resources Code Section 5024.1. In applying the criteria set forth in subdivision (c) of Public Resource Code Section 5024.1, the lead agency shall consider the significance of the resource to a California Native American tribe? 	Mitigation Measure 3.18-2: Unanticipated Discoveries of Potential TCRs If any suspected TCRs are discovered during ground disturbing construction activities, including midden soil, artifacts, chipped stone, exotic rock (nonnative), or unusual amounts of baked clay, shell, or bone, all work shall cease within 100 feet of the find. Appropriate Tribal Representative(s) shall be immediately notified and shall determine if the find is a TCR (pursuant to PRC section 21074). The tribal representative will make recommendations for further evaluation and treatment, as necessary. Preservation in place is the preferred alternative under CEQA and the Tribes' protocols, and every effort must be made to preserve the resources in place, including through project redesign. Culturally appropriate treatment may be, but is not limited to, processing materials for reburial, minimizing handling of cultural objects, leaving objects in place within the landscape, returning objects to a location within the project area where they will not be subject to future impacts. The Tribe does not consider curation of TCRs to be appropriate or respectful and request that materials not be permanently curated, unless approved by the Tribe. Treatment that preserves or restores the cultural character and integrity of a Tribal Cultural Resource may include Tribal Monitoring, culturally appropriate recovery of cultural objects, and reburial of cultural objects or cultural soil.	t	During construction	Construction Contractor (observing for suspecter TCRs during ground disturbing construction and stopping work if suspected TCR found); and SMUD and Tribal representative (if suspected TCRs are found)	d	



5 LIST OF PREPARERS

5.1 Sacramento Municipal Utility District

Kim Crawford Environmental Specialist

5.2 Ascent Environmental

Chris Mundhenk	Principal
Marianne Lowenthal	Project Manager
Gayiety Lane	Document Specialist
Michele Mattei	Document Specialist



This page intentionally left blank.



6 REFERENCES

Sacramento County. 2008. American River Parkway Plan. Available: <u>https://planning.saccounty.net/LandUseRegulationDocuments/Documents/Ameri</u> <u>canRiverParkwayPlan.pdf</u>. Accessed March 2021

Sacramento Municipal Utility District. 2014. Substation E Substation Initial Study/Mitigated Negative Declaration.



This page intentionally left blank.

Sacramento Municipal Utility District

North City Landfill Closure Project

Draft Initial Study and Mitigated Negative Declaration • January 2021





Powering forward. Together.

Sacramento Municipal Utility District North City Landfill Closure Project

Draft Initial Study and Mitigated Negative Declaration • January 2021

Lead Agency:

Sacramento Municipal Utility District 6201 S Street, Sacramento, CA 95817-1899

or

P.O. Box 15830 MS H201 Sacramento, CA 95852-1830 Attn: Kim Crawford 916.732.5063 or kim.crawford@smud.org

Prepared by:

Ascent Environmental 455 Capitol Mall, Suite 300 Sacramento, CA 95814 Contact: Marianne Lowenthal Marianne.Lowenthal@ascentenvironmental.com



TABLE OF CONTENTS

1.0	Introduction				
	1.1	Project Overview	5		
	1.2	Purpose of Document			
	1.3	Public Review Process	6		
	1.4	SMUD Board Approval Process	6		
	1.5	Document Organization			
	1.6	Environmental Factors Potentially Affected			
	1.7	Determination	9		
2.0	Proje	ect Description	10		
	2.1	Background Information	10		
	2.2	Project Location			
	2.3	Project Description	11		
	2.4	Project Objectives			
	2.5	Potential Permits and Approvals Required	23		
3.0	Envi	ronmental Impact Evaluation	24		
	3.0	Evaluation of Environmental Impacts			
	3.1	Aesthetics			
	3.2	Agriculture and Forestry Resources			
	3.3	Air Quality			
	3.4	Biological Resources			
	3.5	Cultural Resources			
	3.6	Energy			
	3.7	Geology and Soils			
	3.8	Greenhouse Gas Emissions			
	3.9	Hazards and Hazardous Materials			
	3.10 3.11	Hydrology and Water Quality			
	3.11	Land Use and Planning Mineral Resources			
	3.12 3.13	Noise			
	3.13	Population and Housing			
	3.14	Public Services			
	3.16	Recreation			
	3.17	Transportation			
	3.18	Tribal Cultural Resources			
	3.19	Utilities and Service Systems			
	3.20	Wildfire			
	3.21	Mandatory Findings of Significance			
4.0	Envi	ronmental Justice Evaluation	105		
	4.1	Introduction	105		
	4.2	Regulatory Context	106		
	4.3	Sensitivity of Project Location			
	4.4	Environmental Conditions	109		
	4.5	Evaluation of the Project's Contribution to a Community's Sensitivity			
	4.6	Summary of Environmental Justice Assessment	113		



5.0	List of Preparers	. 115
6.0	References	. 117
	Chapter 1, "Introduction"	117
	Chapter 2, "Project Description"	117
	Section 3.1, "Aesthetics"	117
	Section 3.2, "Agriculture and Forestry Resources"	117
	Section 3.3, "Air Quality"	118
	Section 3.4, "Biological Resources"	118
	Section 3.5, "Cultural Resources"	119
	Section 3.6, "Energy"	
	Section 3.7, "Geology and Soils"	120
	Section 3.8, "Greenhouse Gas Emissions"	121
	Section 3.9, "Hazards and Hazardous Materials"	121
	Section 3.10, "Hydrology and Water Quality"	122
	Section 3.11, "Land Use and Planning"	122
	Section 3.12, "Mineral Resources"	
	Section 3.13, "Noise"	122
	Section 3.14, "Population and Housing"	123
	Section 3.15, "Public Services"	123
	Section 3.16, "Recreation"	123
	Section 3.17, "Transportation"	
	Section 3.18, "Tribal Cultural Resources"	123
	Section 3.19, "Utilities and Service Systems"	124
	Section 3.20, "Wildfire"	124
	Section 3.21, "Mandatory Findings of Significance"	124
	Chapter 4, "Environmental Justice Evaluation"	

APPENDICES

- А
- Air Quality Modeling Results Biological Resource Database Information Noise Modeling Results В
- С
- Cultural Resources Report D

FIGURES

Figure 2-1	Project Location	12
Figure 2-2	Project Features	13
Figure 2-3	Proposed Haul Routes	17

TABLES

Table 3.5-1 Criteria for Determining Paleontological Potential	59
Table 3.13-2 Ground-Borne Vibration Impact Criteria for General Assessment	
Table 3.13-3 Caltrans Recommendations Regarding Levels of Vibration Exposure	
Table 3.13-4 Exterior Noise Standards	
Table 3.13-5 Noise Emission Levels from Construction Equipment	



LIST OF ABBREVIATIONS

AB	Assembly Bill				
BACT	Best Available Control Technology				
BMP	best management practice				
CAAQS	California ambient air quality standards				
CalEEMod	California Emissions Estimator Model				
CalEnviroScreen	California Communities Environmental Health Screening Tool				
CalRecycle	California Department of Resources Recycling and Recovery				
Caltrans	California Department of Transportation				
CARB	California Air Resources Board				
CCR	California Code of Regulations				
CEQA	California Environmental Quality Act				
CESA	California Endangered Species Act				
City	City of Sacramento				
CNDDB	California Natural Diversity Database				
CO	carbon monoxide				
CO ₂	carbon dioxide				
DAC	disadvantaged community				
Draft IS/MND	draft initial study/mitigated negative declaration				
DSH	diameter at standard height				
DTSC	California Department of Toxic Substances Control				
ESA	federal Endangered Species Act				
ESL	Environmental Screening Level				
FEMA	Federal Emergency Management Agency				
FMMP	Farmland Mapping and Monitoring Program				
Framework	Framework for Assessing Impacts to the Valley Elderberry Longhorn Beetle (Desmocerus californicus dimorphus)				
FTA	Federal Transit Authority				
GGRF	Greenhouse Gas Reduction Fund				
GHG	Greenhouse gas				
GHG	greenhouse gas				
in/sec	inch per second				
lbs/day	pounds per day				
LEA	local enforcement agency				
Lot 31	Lot 31 disposal site				



MCL	Maximum Contaminant Limit
MMRP	mitigation monitoring and reporting program
MTCO ₂ e	metric tons per year of CO ₂ equivalent
NAAQS	national ambient air quality standards
NAHC	Native American Heritage Commission
NCLF	North City Landfill
NO ₂	nitrogen dioxide
NOI	notice of intent
NO _X	nitrogen oxides
NPDES	National Pollution Discharge Elimination System
OPR	Governor's Office of Planning and Research
PM ₁₀	particulate matter less than or equal to 10 microns in diameter
PM _{2.5}	particulate matter less than or equal to 2.5 microns in diameter
ppm	parts per million
PPV	peak particle velocity
PRC	Public Resources Code
ROG	reactive organic gases
SGMA	Sustainable Groundwater Management Act
SMAQMD	Sacramento Metropolitan Air Quality Management District
SMUD	Sacramento Municipal Utility District
SO ₂	sulfur dioxide
SSHSP	site-specific health and safety plan
SVAB	Sacramento Valley Air Basin
SVP	Society of Vertebrate Paleontology
TAC	toxic air contaminant
tpy	tons per year
UAIC	United Auburn Indian Community
USFWS	U.S. Fish and Wildlife Service
UST	underground storage tank
VdB	vibration decibels
WPCP	water pollution control plan



1.0 INTRODUCTION

1.1 Project Overview

The Sacramento Municipal Utility District (SMUD) is proposing a landfill closure project of two properties with historic landfill activities, in compliance with California Department of Resources Recycling and Recovery (CalRecycle) requirements and the California Code of Regulations (CCR) Title 27 solid waste regulations, as regulated by Sacramento County environmental management Department (EMD) as the Local Enforcement Agency (LEA) in Sacramento County. The project would include demolition of concrete slab and piers, grading the site for proper drainage, importing soil for the soil cover, constructing a gravel maintenance road, transmission tower maintenance pads and the final soil cover, and developing site drainage improvements and erosion control. Upon completion of landfill closure activities, a post-remediation site monitoring and maintenance plan would be implemented as part of the project to address issues such as site inspections, environmental monitoring, cover maintenance, utility construction, and maintenance of existing and future utilities.

1.2 Purpose of Document

This draft initial study/mitigated negative declaration (Draft IS/MND) has been prepared by SMUD to evaluate potential environmental effects resulting from the North City Landfill Closure Project (project). Chapter 2, "Project Description," presents the detailed project information.

This document has been prepared in accordance with the California Environmental Quality Act (CEQA) (Public Resources Code [PRC] Section 21000 et seq.) and the State CEQA Guidelines (CCR Section 15000 et seq.). Under CEQA, an IS can be prepared by a lead agency to determine if a project may have a significant effect on the environment (CEQA Guidelines Section 15063[a]), and thus to determine the appropriate environmental document. For this project, the lead agency has prepared the following analysis that identifies potential physical environmental impacts and mitigation measures that would reduce impacts to a less-than-significant level. SMUD is the lead agency responsible for complying with the provisions of CEQA.

In accordance with the provisions of CEQA, SMUD is distributing a notice of intent (NOI) to adopt a MND to solicit comments on the analysis and mitigation measures presented in this Draft IS/MND. The NOI will be distributed to property owners within a minimum of 1,000 feet of the project and 200 feet of the haul route, as well as to the State Clearinghouse/Governor's Office of Planning and Research and each responsible and trustee agency. This Draft IS/MND will be available for review and comment from January 21, 2021 to February 22, 2021.



Written comments (including those submitted via e-mail) must be received by close of business on February 22, 2021. Letters should be addressed to:

SMUD–Environmental Services P.O. Box 15830 MS H201 Sacramento, CA 95852-1830 Attn: Kim Crawford

E-mail comments should be addressed to <u>kim.crawford@smud.org</u>. Anyone with questions regarding the NOI or Draft IS/MND may call Kim Crawford at 916.732.5063.

Digital copies of the NOI and Draft IS/MND are available at https://www.smud.org/CEQA. Hard copies of the NOI and Draft IS/MND are available for public review at the following locations:

Sacramento Municipal Utility District Customer Service Center 6301 S Street Sacramento, CA 95817

Sacramento Municipal Utility District East Campus Operations Center 4401 Bradshaw Road Sacramento, CA 95827

1.3 Public Review Process

This Draft IS/MND is being circulated for a 30-day public comment period and is available at the locations identified above. Following the 30-day public review period, a final IS/MND will be prepared, presenting written responses to comments received on significant environmental issues. Before SMUD's Board of Directors makes a decision on the project, the final IS/MND will be provided to all parties commenting on the Draft IS/MND.

1.4 SMUD Board Approval Process

The SMUD Board of Directors must adopt the IS/MND and approve the mitigation monitoring and reporting program (MMRP) before it can approve the project. The project and relevant environmental documentation will be formally presented at a SMUD Environmental Resources and Customer Service Committee meeting for information and discussion. The SMUD Board of Directors will then consider adopting the final IS/MND and MMRP at its next regular meeting. Meetings of the SMUD Board of Directors are generally held on the third Thursday of each month.



1.5 Document Organization

This Draft IS/MND is organized as follows:

Chapter 1, "**Introduction**": This chapter provides an introduction to the environmental review process and describes the purpose and organization of this document.

Chapter 2, "Project Description": This chapter provides a detailed description of the project.

Chapter 3, "Environmental Checklist": This chapter presents an analysis of a range of environmental issues identified in the CEQA Environmental Checklist and determines whether the project would result in no impact, a less-than-significant impact, or a less-than-significant impact with mitigation incorporated. Where needed to reduce impacts to a less-than-significant level, mitigation measures are presented.

Chapter 4, "Environmental Justice Analysis": Although not required by CEQA, SMUD has elected to prepare an evaluation of potential environmental justice issues related to the project.

Chapter 5, "**List of Preparers**": This chapter lists the organizations and people who prepared the document.

Chapter 6, "References": This chapter lists the references used in preparation of this Draft IS/MND.



1.6 Environmental Factors Potentially Affected

Impacts on the environmental factors below are evaluated using the checklist included in Chapter 3. SMUD determined that the environmental factors checked below would be less than significant with implementation of mitigation measures. It was determined that the unchecked factors would have a less-than-significant impact or no impact.

	Aesthetics	Agriculture and Forestry Resources		Air Quality
\square	Biological Resources	Cultural Resources		Energy
	Geology / Soils	Greenhouse Gas Emissions	\square	Hazards & Hazardous Materials
	Hydrology / Water Quality	Land Use / Planning		Mineral Resources
	Noise	Population / Housing		Public Services
	Recreation	Transportation / Traffic	\square	Tribal Cultural Resources
	Utilities / Service Systems	Wildfire	\square	Mandatory Findings of Significance



1.7 Determination

On the basis of this initial evaluation:

- I find that the proposed project could not have a significant effect on the environment, and a NEGATIVE DECLARATION will be prepared.
- I find that although the proposed project COULD have a significant effect on the environment, there WILL NOT be a significant effect in this case because revisions in the project have been made by or agreed to by the project proponent. A MITIGATED NEGATIVE DECLARATION will be prepared.
 - I find that the proposed project MAY have a significant effect on the environment, and an ENVIRONMENTAL IMPACT REPORT is required.
 - I find that the proposed project MAY have a "potentially significant impact" or "potentially significant unless mitigated" impact on the environment, but at least one effect 1) has been adequately analyzed in an earlier document pursuant to applicable legal standards, and 2) has been addressed by mitigation measures based on the earlier analysis as described on attached sheets. An ENVIRONMENTAL IMPACT REPORT is required, but it must analyze only the effects that remain to be addressed.
 - I find that although the proposed project could have a significant effect on the environment, because all potentially significant effects (a) have been analyzed adequately in an earlier EIR or NEGATIVE DECLARATION pursuant to applicable standards, and (b) have been avoided or mitigated pursuant to that earlier EIR or NEGATIVE DECLARATION, including revisions or mitigation measures that are imposed upon the proposed project, nothing further is required.

ranto

Signature

January 21, 2021 Date

Kim Crawford Printed Name Environmental Specialist Title

Sacramento Municipal Utility District Agency



2.0 PROJECT DESCRIPTION

SMUD is proposing a landfill closure project, including installation of a soil cover, of SMUD's approximately 12-acre North City Landfill (NCLF) site and 1.5-acres of the approximately 3-acre City of Sacramento (City) owned Lot 31 site (hereafter the "project"). The project would be performed in compliance with the requirements established by CalRecycle and CCR Title 27 solid waste regulations, and regulated by Sacramento County EMD as the Local Enforcement Agency in Sacramento County. Upon construction of the soil cover and drainage improvements, a post-remediation site monitoring and maintenance plan would be implemented to address issues such as site inspections, environmental monitoring, cover maintenance, utility construction, and maintenance of existing and future utilities.

In 2020, SMUD and the City entered into an agreement allowing SMUD to use City property identified as Lot 31, located immediately adjacent and to the east of the far northern end of the NCLF property, to be used for construction of an infiltration pond for control of stormwater runoff from the NCLF property.

2.1 Background Information

The NCLF property was historically operated as a disposal site, where burning of waste occurred, by the City from approximately 1940 to 1949. The City's discharges consisted primarily of garbage, rubbish, and street cleaning wastes. In 1950, SMUD purchased the NCLF property from the City and the Western Pacific Railroad Company for use as an electrical substation. SMUD constructed the North City substation in the early 1950s over the southern end of the City's historical landfill and used the northern portion of the property to dispose of soil and construction and demolition debris between 1980 and 1993 (Brown and Caldwell 2015).

In 2013 SMUD purchased several parcels south and southeast of the North City substation to construct a replacement substation (Station E) because the North City substation has reached its planned operational end of life. After the new Station E substation is operational, the existing North City substation would be dismantled. Dismantling the existing substation and construction of the new Station E substation were evaluated in a CEQA document prepared in 2014 (SMUD 2014), and are not subject to evaluation in this IS/MND.

Lot 31 is part of a larger area that was historically used for landfill operations and appears to be the northern edge of disposal activities. The area received construction and demolition materials prior to 1979. Between approximately 1981 and 1986 Lot 31 and the land to the south were used for a stormwater retention basin. In 1996, the City took ownership of the 3 acres of land currently known as Parcel 031, which includes Lot 31, from Blue Diamond Growers.



The limit of waste of historic landfill materials at the NCLF property is approximately 508,000 square feet or 11.66 acres and generally extends north along the Union Pacific Railroad tracks to the west and bounded by the Blue Diamond Growers property and the City's Lot 31 to the east. The limit of waste within SMUD's parcel limits is approximately 461,700 square feet (ft²) or 10.6 acres. Lot 31 is reported to contain waste over approximately 65,300 square feet or 1.5 acres. In-place landfill materials associated with the NCLF property generally consist of 3 to 18 feet of construction and demolition debris overlying approximately 8 to 19 feet of municipal waste. This information is based upon site disposal records and has been verified through several site exploratory investigations (Brown and Caldwell 2015, Kleinfelder 2011). The NCLF property and Lot 31 do not have a final cover or liner system because neither was required by regulations associated with solid waste disposal when the sites were in use.

2.2 **Project Location**

The project consists of two separate parcels: the NCLF property to the west and Lot 31 to the east (hereafter the "project site"). The project site is located at 20th Street and North B Street in Sacramento, California and is bounded by the Union Pacific Railroad tracks and right-of-way to the west, the American River and levee to the north, undeveloped parcels owned by the City of Sacramento and Blue Diamond Growers to the east, and SMUD-owned property to the south and southeast (Figure 2-1). The New Era Park, Boulevard Park, and Marshall School neighborhood of Sacramento is located south of the project site.

The project site is located on Section 31 of Township 9 North, Range 5 East, of the Sacramento East U.S. Geological Survey 7.5-minute topographic quadrangle, Mount Diablo Baseline and Meridian. The centroid coordinates of the project site are 38°35'10.31" North, 121°28'23.45" West.

Regional access to the project site is obtained from Business 80. Local access to the project site is obtained through gravel roadways that connect the project site to 28th Street near Sutter's Landing Regional Park (Figure 2-1).

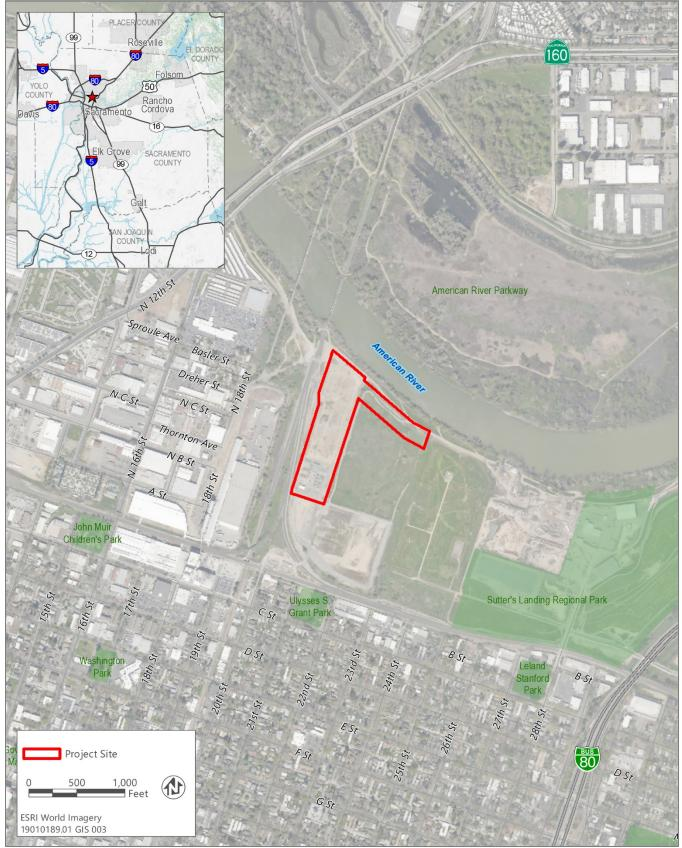
2.3 **Project Description**

2.3.1 **Project Components**

The project involves closure of two properties with historic landfill activities. Remediation of the NCLF property, including demolition of the North City substation concrete slab and piers, regrading of the site, placement of soil cover, drainage improvements, and installation of gravel maintenance road and transmission tower maintenance pads. The project also includes remediation of Lot 31, consisting of regrading the site, constructing an infiltration pond, making drainage improvements, and placing soil cover over areas that contain buried construction and demolition waste. These project features are depicted in Figure 2-2 and consist of five primary components:

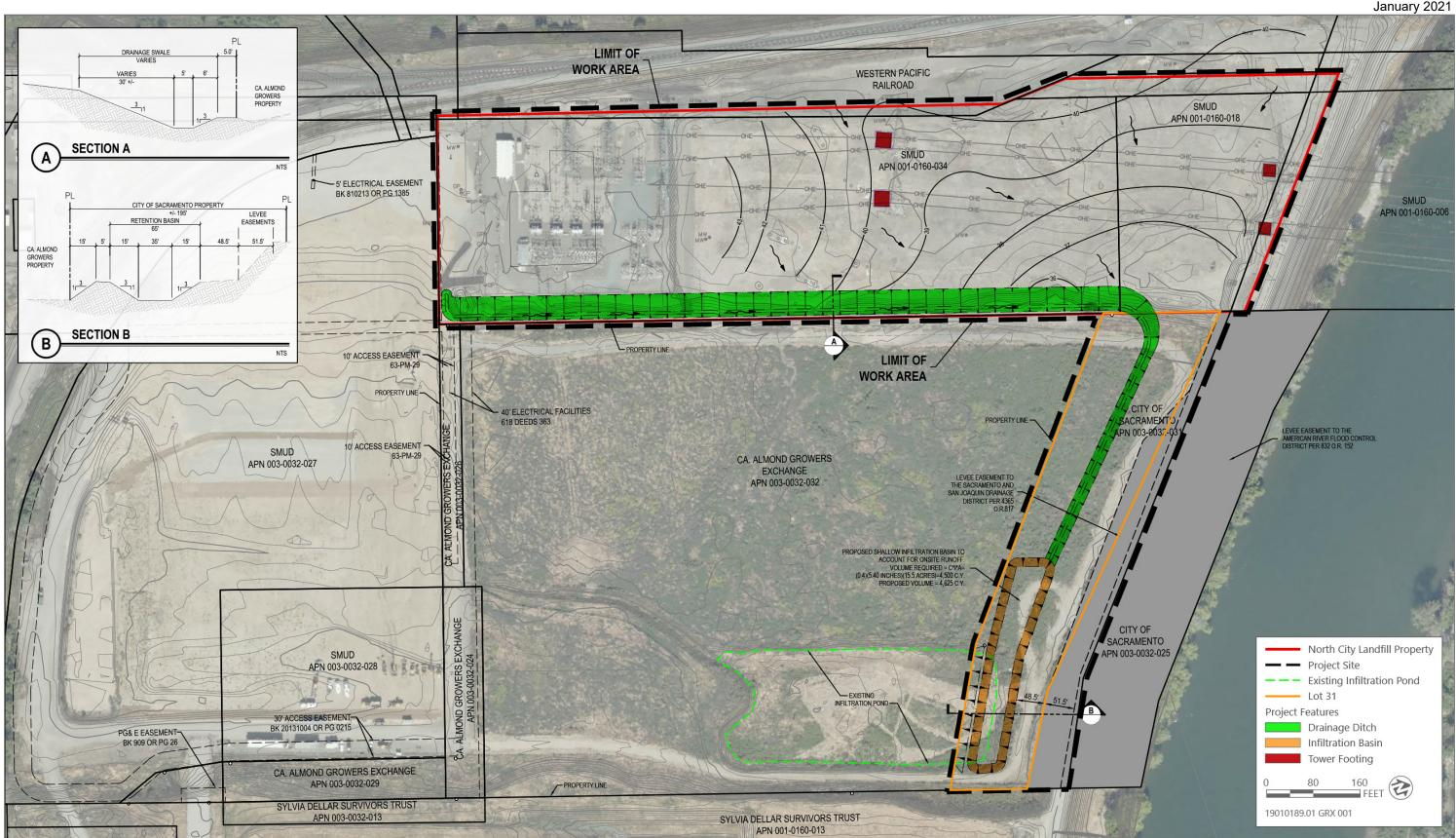


North City Landfill Closure Project January 2021



Source: Compiled by Ascent in 2020
Figure 2-1
Project Location





Source: Compiled by Ascent in 2020 Figure 2-2 Project Features

North City Landfill Closure Project January 2021



- site preparation,
- concrete demolition,
- rough site grading,
- soil cover placement, and
- drainage improvements.

Site Preparation

Site preparation would include clearing and grubbing of the site where the rough grading would be necessary to construct the proposed drainage ditch and infiltration pond. In addition, the existing perimeter fences and vegetation would be removed, and soil and debris stockpiles would be relocated/consolidated to provide access to the existing landfill surface. The perimeter fences would be reinstalled after placement of the final cover and completion of the proposed drainage features.

Concrete Demolition

The concrete slab and piers from the dismantled North City substation would either be (1) broken up and removed for recycling, (2) broken up and left in place or (3) broken up and stockpiled for use in the rough grading activities.

Rough Site Grading

Substation concrete debris may be consolidated on the NCLF property over the existing landfill surface for use as part of the landfill rough grading. Waste (i.e., soil and construction and demolition debris) that is excavated as part of the landfill rough grading of the east slope of the landfill would be consolidated over the landfill surface as part of the landfill rough grading.

The site contains approximately 15,000 cubic yards of stockpiled clean soil (sampled, analyzed and accepted for use), which would be used for the rough site grading of the NCLF property. In addition, existing landfill surface up to a maximum depth of 4.75 feet may redistributed onsite to achieve the desired finished site grading. Finished rough site grading will have a minimum slope of 2 percent that would reflect the site finished grading plan, and would be 2 feet lower than final grades. All imported soils would be sampled and analyzed, the results of which would be reviewed and approved by the LEA before use on the project site.

Soil Cover Placement

Approximately 40,000 cubic yards of soil would be required for final grading and construction of the soil cover for the NCLF property, with an additional approximately 10,000 cubic yards required for the Lot 31 final grading and soil cover. Soil would be



hauled to the site at a maximum rate of 50 truck trips per day during the soil cover placement activities. All imported soils would be sampled and analyzed, the results of would be reviewed and approved by the LEA before use on the project site.

A 2-foot-thick soil cover would be placed and compacted over rough grades, resulting in a surface with a minimum slope of 2 percent to allow for drainage from the site toward the constructed drainage ditch and infiltration pond. The cap would be a monofill cover—that is, constructed as a uniform soil layer and compacted to the same requirements as the rough grading activities.

As shown in Figure 2-2, the project site contains four electrical transmission line tower footings. Upon completion of the soil cover placement, maintenance pads would be constructed around the transmission towers. Finally, gravel maintenance roads would be developed to provide access to the transmission towers and maintenance pads.

Drainage Improvements

The NCLF property would be graded so that runoff would drain primarily to the east, as depicted in Figure 2-2. East-flowing runoff would be collected in the east drainage ditch of the NCLF property and directed to the infiltration pond located on Lot 31. West-flowing runoff would be collected by the Western Pacific Railroad's surface water collection system, which has excess drainage capacity. Surface water runoff to the west would be minimized to the extent feasible. Grading along the edges of the project site would match that of the adjacent properties and would be performed such that no surface runoff would reach the American River or otherwise come into contact with waters of the state.

Drainage ditches would be designed to accommodate stormwater runoff during a 100year storm event. They would have a minimum slope of 0.5 percent and 6 inches of freeboard. The infiltration pond on Lot 31 would be sized to provide 1 foot of freeboard and would be located outside of levee and City of Sacramento trail easements and future trail requirements. Drainage ditches would be lined with an erosion control fabric and seeded with native grasses for erosion control. The infiltration pond would remain unlined and would be seeded. The maximum approximate excavation depth required for drainage improvements would be 11.5 feet along the eastern slope of the NCLF property. The drainage ditch and infiltration pond would require a maximum cut of approximately 7 feet below ground surface.

2.3.2 **Project Construction**

Construction equipment and the materials staging area would be located adjacent to the project site on SMUD Station E property, located immediately south of the NCLF property. During construction, access to the site would be maintained, with the primary access for construction equipment, deliveries, and workers from 28th Street, near Sutter's Landing Regional Park. Trucks and construction equipment would enter and exit the project site along existing gravel roadways, as shown in Figure 2-3.



North City Landfill Closure Project January 2021



Source: compiled by Ascent in 2020
Figure 2-3
Proposed Haul Routes



Secondary access for the project site would be at C and 20th Streets. Construction would require an average daily worker population of approximately 10 workers, with up to approximately 30 workers during peak construction activities associated with on-site demolition, regrading, and heavy equipment deliveries. Equipment such as scrapers, dozers, compactors, loaders, and excavators would be used to construct the project.

2.3.3 **Project Schedule**

The project is anticipated to begin during the second quarter of 2022 and would be completed by late 2022, involving construction over a period of 6–9 months. Construction intensity and hours would be in accordance with the City's Noise Ordinance, contained in Title 8, Chapter 8.68 of the Sacramento City Code. Construction would be limited to the hours between 7 a.m. and 6 p.m. on Monday through Saturday and between the hours of 9 a.m. and 6 p.m. on Sunday.

2.3.4 On-Site Environmental Controls

2.3.4.1 Water Pollution Control Plan

As noted above, on-site drainage would be redirected toward the proposed drainage ditch and infiltration pond. Runoff from the project would not come into contact with any waters of the state or United States. Thus, there would be no construction general permit required from the State Water Resources Control Board. This project would not trigger the need for a grading permit from Sacramento County. Regardless, SMUD is committed to implement a water pollution control plan (WPCP) during construction to prevent sediment from leaving the project site. The WPCP would identify best management practices (BMPs) that address excavation areas, stockpile areas, street entrances and exits, construction vehicle maintenance areas, water tanks, dust suppression activities, and postconstruction site stabilization. The WPCP features are summarized as follows.

Excavation and fill areas: Excavation activities would be performed such that no sediment enters or exits active excavation and fill work areas. The following or similarly effective BMPs would be implemented:

- hydroseeding with native grasses,
- gravel bags,
- straw wattles and/or straw bales,
- loose straw soil covering,
- temporary drainage ditches,
- grading,



- low berms,
- silt fences, and
- lining of ditches with erosion control fabric.

Stockpile areas: As appropriate, stockpiled soil and debris would be covered when not actively in use, before forecasted rain, and during rain events to protect against wind and stormwater erosion.

Excavated soil: Excavated soil are not expected to be hauled off site. However, if excavated soil cannot be consolidated into the rough grading of the NCLF property and Lot 31, it would be sampled and the results submitted to the LEA. If hazardous waste is identified, it would remain on-site or otherwise be disposed of in accordance with direction from the LEA.

Street entrances and exits: Primary access to the project site would be obtained through existing gravel roads connected to 28th Street near Sutter's Landing Regional Park and located adjacent to the American River (Figure 2-3). Secondary access for the project site would be from C and 20th Streets. The following BMPs would be implemented to reduce distribution of sediment onto streets:

- Provide ample turning radii as part of the entrance.
- Limit the points of entrance/exit to the construction site.
- Limit the speed of vehicles to control dust.
- Properly grade each construction entrance/exit to prevent runoff from leaving the construction site.
- Route runoff from stabilized entrances/exits through a sediment-trapping device before discharge.
- Design a stabilized entrance/exit to support the heaviest vehicles and equipment that would use it.
- Select construction access stabilization materials (e.g., aggregate, asphaltic concrete, concrete) based on longevity, required performance, and site conditions.
- Do not use asphalt concrete grindings for the stabilized construction access/roadway.
- Require that all employees, subcontractors, and suppliers use the stabilized construction access.



The construction contract would include weekly inspection requirements to ensure that the following regular activities are performed:

- Sweep or vacuum the paved entrance roads to remove visible accumulated sediment.
- Remove aggregate, and separate and dispose of sediment if the construction entrance/exit is clogged with sediment.
- Keep all temporary roadway ditches clear.
- Check for damage, and repair it as needed.
- Replace gravel material when surface voids are visible.
- Remove all sediment deposited on paved roadways within 24 hours.
- Remove gravel and filter fabric at the completion of construction.

Other temporary sediment control BMPs include:

- silt fence,
- fiber rolls,
- gravel bag berm,
- sandbag barrier,
- straw bale barrier, and
- storm drain inlet protection.

Construction vehicle maintenance areas: Maintenance and servicing of construction equipment is a potential source of oils and metals. During project construction, bulk storage of fuels and oils would not occur in areas with the potential for off-site discharge. A service truck would be used to fuel construction equipment. If any maintenance is performed at the site, an area would be designated and precautions taken to minimize spillage of fuels and oils. Absorbent materials and storage bins would be available to clean up minor spills if any occur during maintenance of equipment or fueling operations. These areas would be frequently monitored for any signs of release, such as staining.

Spill prevention and control would be implemented to contain and clean up spills and prevent material discharges to the storm drain system. Spill control procedures are implemented any time chemicals or hazardous substances are stored on the construction site, including, at a minimum, the following materials:



- soil stabilizers/binders,
- dust palliatives,
- herbicides,
- growth inhibitors,
- fertilizers,
- deicing/anti-icing chemicals,
- fuels,
- lubricants, and
- other petroleum distillates.

Water tanks: Water tanks for the project would be placed on SMUD Station E property, immediately south of the NCLF property. Water tanks used to provide water for dust suppression activities would be a potential source of non-stormwater discharges from the site. When water tanks are used, they would be stored away from the site boundary, when feasible, in areas with no potential for discharge, to prevent any unexpected releases from leaving the site. In addition, tanks would be routinely inspected to verify the absence of leaks.

Dust suppression activities: Dust control water would be applied uniformly and lightly to prevent muddy, slippery, or other hazardous conditions. The application would be frequent enough to adequately control nuisance dust; however, excessive application that may affect excavation or compaction operations would be avoided.

Dust control measures would follow the *Stormwater Best Management Practice Handbook: Construction*, prepared by the California Stormwater Quality Association. In addition, the dust control measures would satisfy the requirements of the Fugitive Dust Rule 403 set forth by the Sacramento Metropolitan Air Quality Management District (SMAQMD). These measures would be consistent with the best management practices and best available control technology practices required by SMAQMD.

2.3.4.2 Soil Stockpile Management Plan

A soil stockpile management plan would be required from the contractor before movement of any stockpiled soil or any excavation. This plan would address the movement, relocation, staging, and use of soil stockpiles on the project site. The following information would be included in the plan and would be subject to review and approval by the project engineer and SMUD:



- a detailed construction schedule identifying stockpiling stages pertaining to the landfill surface;
- identification of locations where stockpiled soil may be placed/relocated to before and during construction;
- dust and erosion control measures related to the movement and use of stockpiles; and
- processing, mixing, or separation practices of stockpiled soil to provide improved uniformity.

2.3.4.3 Site Specific Health and Safety Plan

A site-specific health and safety plan (SSHSP) would be prepared before the start of construction-related activities. The SSHSP would be subject to approval by a Certified Industrial Hygienist. The contents of the SSHSP would include:

- requirements related to worker use of personal protective equipment,
- general field safety procedures,
- standard operating procedures for the handling of potentially hazardous materials, and
- worker safety training requirements.

The SSHSP also requires that all activities associated with the project would be overseen by a health and safety monitor (H&S monitor). The H&S monitor would provide safety briefings to construction workers that would address site conditions, possible hazards, and safety measures provided in the SSHSP. In addition, the H&S monitor would be charged with operation of a 4-gas meter to determine methane, oxygen, volatile organic compounds, and hydrogen sulfide concentrations. In the case that the 4-gas meter indicates high levels of noxious gases, the H&S monitor would be responsible for alerting all construction site personnel and providing direction for appropriate actions.

2.3.4.4 Post-remediation Monitoring and Maintenance Plan

Upon completion of remediation activities, a post-remediation monitoring and maintenance plan would be implemented to address issues such as:

- groundwater and landfill gas perimeter migration monitoring,
- transmission tower access and maintenance, and
- drainage and soil cover inspection and maintenance.



A landfill gas collection and control system, including a flare, would not be required because only low levels of methane have been detected at the project site. Landfill gas would be monitored post-remediation, via landfill gas monitoring probes located along the perimeter of the property, to ensure landfill gas is not migrating offsite. If methane concentrations exceed 5 percent by volume in air at any perimeter monitoring wells, installation of a landfill gas extraction/control system will be required. Future use of the site may potentially include recreation, pending deeding of the land to the City, and other utility improvements. Details and funding related to these actions are unknown at this time, cannot be known at the time of release of this document, and when they are undertaken would constitute separate efforts from the project (i.e., would be analyzed as separate project under CEQA). Thus, because a meaningful evaluation of these speculative activities is not possible, they are not discussed further in this IS/MND.

2.4 Project Objectives

The objectives of the project are to:

- remediate the NCLF property and Lot 31 in compliance with requirements established by CalRecycle and select parts of the CCR Title 27 solid waste regulations and regulated by Sacramento County EMD as the LEA,
- minimize impacts on nearby sensitive receptors,
- reduce the potential impacts on public health and the environment, and
- receive approval of remediation construction activities.

2.5 **Potential Permits and Approvals Required**

Elements of the project could be subject to the permitting and/or approval authority of other agencies. As the lead agency pursuant to CEQA, SMUD is responsible for considering the adequacy of this IS/MND and determining whether the project should be approved. The following agencies could require permits or approvals as part of project implementation:

- **CalRecycle:** review of the remediation plan and the post-remediation monitoring and maintenance plan
- Sacramento County Environmental Management Department, as LEA: approval of the remediation plan and the post-remediation monitoring and maintenance plan
- California Regional Water Quality Control Board, Central Valley Region: review and approval of the remediation plan and the post-remediation monitoring and maintenance plan



• **California Department of Transportation**: issues permits for movement of oversized or excessive loads on state highways

3.0 ENVIRONMENTAL IMPACT EVALUATION

3.0 Evaluation of Environmental Impacts

- 1. A brief explanation is required for all answers except "No Impact" answers that are adequately supported by the information sources a lead agency cites in the parentheses following each question. A "No Impact" answer is adequately supported if the referenced information sources show that the impact simply does not apply to projects like the one involved (e.g., the project falls outside a fault rupture zone). A "No Impact" answer should be explained where it is based on project-specific factors as well as general standards (e.g., the project will not expose sensitive receptors to pollutants, based on a project-specific screening analysis).
- 2. All answers must take account of the whole action involved, including off-site as well as on-site, cumulative as well as project-level, indirect as well as direct, and construction as well as operational impacts.
- 3. Once the lead agency has determined that a particular physical impact may occur, then the checklist answers must indicate whether the impact is potentially significant, less than significant with mitigation, or less than significant. "Potentially Significant Impact" is appropriate if there is substantial evidence that an effect may be significant. If there are one or more "Potentially Significant Impact" entries when the determination is made, an EIR is required.
- 4. "Negative Declaration: Less Than Significant With Mitigation Incorporated" applies where the incorporation of mitigation measures has reduced an effect from "Potentially Significant Impact" to a "Less-Than-Significant Impact." The lead agency must describe the mitigation measures, and briefly explain how they reduce the effect to a less-than-significant level (mitigation measures from "Earlier Analyses," as described in (5) below, may be cross-referenced).
- 5. Earlier analyses may be used where, pursuant to the tiering, program EIR, or other CEQA process, an effect has been adequately analyzed in an earlier EIR or negative declaration. Section 15063(c)(3)(D). In this case, a brief discussion should identify the following:
 - a) Earlier Analysis Used. Identify and state where they are available for review.
 - b) Impacts Adequately Addressed. Identify which effects from the above checklist were within the scope of and adequately analyzed in an earlier document pursuant to applicable legal standards, and state whether such effects were addressed by mitigation measures based on the earlier analysis.



- c) Mitigation Measures. For effects that are "Less than Significant with Mitigation Measures Incorporated," describe the mitigation measures which were incorporated or refined from the earlier document and the extent to which they address site-specific conditions for the project.
- Lead agencies are encouraged to incorporate into the checklist references to information sources for potential impacts (e.g., general plans, zoning ordinances). Reference to a previously prepared or outside document should, where appropriate, include a reference to the page or pages where the statement is substantiated.
- 7. Supporting Information Sources: A source list should be attached, and other sources used or individuals contacted should be cited in the discussion.
- This is only a suggested form, and lead agencies are free to use different formats; however, lead agencies should normally address the questions from this checklist that are relevant to a project's environmental effects in whatever format is selected.
- 9. The explanation of each issue should identify:
 - a) the significance criteria or threshold, if any, used to evaluate each question; and
 - b) the mitigation measure identified, if any, to reduce the impact to less than significance.



3.1 Aesthetics

	ENVIRONMENTAL ISSUES	Potentially Significant Impact	Less Than Significant with Mitigation Incorporated	Less- Than- Significant Impact	No Impact
I. Aes	sthetics.				
	as provided in Public Resources Code Section 2109 ant for qualifying residential, mixed-use residential, a				dered
a)	Have a substantial adverse effect on a scenic vista?			\boxtimes	
b)	Substantially damage scenic resources, including, but not limited to, trees, rock outcroppings, and historic buildings within a state scenic highway?				
c)	In non-urbanized areas, substantially degrade the existing visual character or quality of public views of the site and its surroundings? (Public views are those that are experienced from publicly accessible vantage points.) If the project is in an urbanized area, would the project conflict with applicable zoning and other regulations governing scenic quality?				
d)	Create a new source of substantial light or glare which would adversely affect day or nighttime views in the area?				

3.1.1 Environmental Setting

Aesthetic resources are generally defined as both the natural and built features of the landscape that contribute to the public's experience and appreciation of the environment. Aesthetic impacts may occur depending on the extent to which a project's presence would negatively alter the perceived visual character and quality of the environment.

The project site is approximately 13.5 acres in size and is relatively flat and open. Surrounding land uses are primarily residential, recreational, or industrial in nature, although no residential uses border the project site. The nearest sensitive receptors are the single-family residences west of the project site, the closest residence being approximately 780 feet from the nearest project site boundary. Other residential receptors located more distant from the project site include single-family residences in the New Era Park neighborhood, located approximately 930 feet south of the nearest project site boundary. The project site is bounded by the Western Pacific Railroad track and right-of-way to the west, the American River and levee to the north, undeveloped parcels owned by Blue Diamond Growers and the City of Sacramento Lot 31 to the east, and SMUD-owned property to the south and southeast (Figure 2-2). The Boulevard Park neighborhood of Sacramento is located south of the project site.



The project site consists of two separate parcels: the NCLF property to the west and the City of Sacramento Lot 31 to the east. The NCLF property contains 15,000 cubic yards of stockpiled soils, sparse vegetation, concrete, and other debris. The North City substation is currently located on the project site, but will be decommissioned and dismantled as part of a different project before the start of the proposed project. High-voltage power lines traverse the NCLF property in a north/south direction. The eastern portion of the project site, City of Sacramento Lot 31, is characterized by relatively flat terrain, low-lying vegetation, and stockpiled soil. The NCLF property is located at a higher elevation than City of Sacramento Lot 31. The project site is surrounded by chain-link fencing.

Views of the project site are limited, in part because access to the site can only be gained by walking along the American River levee. Public views of the site are only available from the American River levee located along the northern boundary of the project site. Private views are available from the adjacent access roads and from the Western Pacific Railroad tracks west of the project site, including individuals aboard trains travelling to and from the downtown Sacramento. The site is not visible to travelers from across the American River because of tree coverage on the banks. Because the project site is located at on an elevated plateau compared to lands to the south, and set back from the elevated railroad grade, it is not visible from the New Era Park, Boulevard Park, and Marshall School neighborhood that are located to the south.

Views from the project site of the surrounding area are dominated by industrial land uses and vacant lots to the south and southeast. Views of the American River to the north are largely precluded by the existing levees and tree coverage along the river. Views from the project site to the west include the Western Pacific Railroad tracks and an assortment of industrial buildings and uses, while views to the south consist of construction associated with SMUD's new Station E substation and Sacramento's tree canopy from the City of Sacramento Lot 31 property and the downtown Sacramento skyline from the project site.

3.1.2 Discussion

a) Have a substantial adverse effect on a scenic vista?

Less than Significant. The project site is located in a previously disturbed area and is currently undeveloped with the exception of the existing SMUD transmission towers and the North City substation. Project implementation would include installing a soil cover and constructing drainage improvements (e.g., recontouring) across the approximately 13.5 acre project site. No new structures would be placed on the project site, and the site would be hydroseed with native grasses upon completion of the project. Upon completion of construction, the site would largely resemble existing conditions, although the project site would slope in a generally west/east direction. Nonetheless, the project would not substantially change the view of the project or surrounding areas. Further, as noted above, views of and from the project site are limited, and any project-related



changes would not prevent long-distance views from or through the area. Therefore, impacts on scenic vistas would be *less than significant*, and no mitigation is required.

b) Substantially damage scenic resources, including, but not limited to, trees, rock outcroppings, and historic buildings within a state scenic highway?

No Impact. There are no designated state scenic highway segments within 3 miles of the project site (Caltrans 2020). Because there are no designated state scenic highways nearby, adjacent to, or visible from the project site, the project would not substantially damage scenic resources, including, but not limited to, trees, rock outcroppings, and historic buildings within a state scenic highway. The project would have **no impact**, and no mitigation is required.

c) In non-urbanized areas, substantially degrade the existing visual character or quality of public views of the site and its surroundings? (Public views are those that are experienced from publicly accessible vantage points.) If the project is in an urbanized area, would the project conflict with applicable zoning and other regulations governing scenic quality?

Less than Significant. The project is located outside of the nearby urbanized area with limited public access. The project site may be visible from certain vantage points along the American River levee to the north; however, public access to the levee is limited to bicyclists and pedestrians. It should be noted that this section of levee is not part of the American River Parkway multiuse trail and is not used by a substantial number of people. The project involves installation of a soil cover and drainage improvements. Upon completion of construction, the area would no longer contain stockpiled soil and would appear as relatively smooth soil graded to allow water to flow the west. Overall, the project site would have a visual character similar to that of the existing conditions (e.g., undeveloped land) such that views would not be substantially degraded. Therefore, the project would have a *less-than significant* impact on the visual character or the quality of public views of the site and its surroundings, and no mitigation is required.

d) Create a new source of substantial light or glare which would adversely affect day or nighttime views in the area?

Less than Significant. Construction activities would occur during daylight hours and would not require nighttime lighting. Construction equipment is unlikely to have reflective surfaces and would not be a substantial source of glare in the area. As no new structures would be located on the project site as part of the project, no lighting or sources of glare would result from project implementation. Therefore, the project would have a *less-than-significant* impact related to light and glare, and no mitigation is required.



3.2 Agriculture and Forestry Resources

ENVIRONMENTAL ISSUES	Potentially Significant Impact	Less Than Significant with Mitigation Incorporated	Less- Than- Significant Impact	No Impact	
----------------------	--------------------------------------	---	---	--------------	--

II. Agriculture and Forest Resources.

In determining whether impacts to agricultural resources are significant environmental effects, lead agencies may refer to the California Agricultural Land Evaluation and Site Assessment Model (1997, as updated) prepared by the California Department of Conservation as an optional model to use in assessing impacts on agriculture and farmland.

In determining whether impacts to forest resources, including timberland, are significant environmental effects, lead agencies may refer to information compiled by the California Department of Forestry and Fire Protection regarding the state's inventory of forest land, including the Forest and Range Assessment Project and the Forest Legacy Assessment project; and forest carbon measurement methodology provided in Forest Protocols adopted by the California Air Resources Board.

Would the project:

a) Convert Prime Farmland, Unique Farmland, or \boxtimes \square Farmland of Statewide Importance (Farmland), as shown on the maps prepared pursuant to the Farmland Mapping and Monitoring Program of the California Resources Agency, to nonagricultural use? Conflict with existing zoning for agricultural use b) \square \boxtimes \square or a Williamson Act contract? c) Conflict with existing zoning for, or cause \boxtimes rezoning of, forest land (as defined in Public Resources Code Section 12220(g)), timberland (as defined by Public Resources Code Section 4526), or timberland zoned Timberland Production (as defined by Government Code Section 51104(g))? Result in the loss of forest land or conversion of \square d) \square forest land to non-forest use? e) Involve other changes in the existing \square \boxtimes environment, which, due to their location or nature, could result in conversion of Farmland to non-agricultural use or conversion of forest land to non-forest use?

3.2.1 Environmental Setting

The project area, including the project site and adjacent properties, does not contain active agricultural operations. The project site is designated as Other Land, while adjacent properties to the south and west are designated as Urban and Built-up by the Farmland Mapping and Monitoring Program (FMMP) (DOC 2018). "Other Land" is described by the FMMP as "land not included in any other mapping category." Common examples include low-density rural developments; brush, timber, wetland, and riparian areas not suitable for livestock grazing; confined livestock, poultry, or aquaculture facilities; strip mines and borrow pits; and water bodies smaller than 40 acres. Vacant and non-agricultural land, greater than 40 acres, surrounded on all sides by urban



development is also mapped as Other Land. The project site has historically consisted of vacant lands, has been used as a landfill or substation since 1940, and has not contained any agricultural operations during that time. No portions of the project site or adjacent parcels are held under Williamson Act contracts (Sacramento County 2020).

There are no areas either within or adjacent to the project site that have been zoned or otherwise designated as forest land or timberland (City of Sacramento 2019).

3.2.2 Discussion

a) Convert Prime Farmland, Unique Farmland, or Farmland of Statewide Importance (Farmland), as shown on the maps prepared pursuant to the Farmland Mapping and Monitoring Program of the California Resources Agency, to non-agricultural use?

No Impact. The project site and surrounding area are not designated as Prime Farmland, Unique Farmland, or Farmland of Statewide Importance by the FMMP. The project site is highly disturbed land that was historically used as a landfill and a substation and has not been used for agriculture purposes for at least the last 80 years. Because implementation of the project would not result in the conversion of Prime Farmland, Unique Farmland, or Farmland of Statewide Importance to non-agricultural use, there would be **no impact**. No mitigation is required.

b) Conflict with existing zoning for agricultural use or a Williamson Act contract?

No Impact. The project site is zoned by Sacramento County as M-2-SPD-Heavy Industrial (City of Sacramento 2019). It is not zoned for agricultural use or subject to a Williamson Act contract. Thus, there would be *no impact*. No mitigation is required.

c-d) Conflict with existing zoning for, or cause rezoning of, forest land (as defined in Public Resources Code Section 12220(g)), timberland (as defined by Public Resources Code Section 4526), or timberland zoned Timberland Production (as defined by Government Code Section 51104(g))? Result in the loss of forest land or conversion of forest land to non-forest use?

No Impact. The project site is zoned by Sacramento County as M-2-SPD-Heavy Industrial and is not zoned as forest land (as defined in PRC Section 12220(g)), timberland (as defined by PRC Section 4526), or timberland zoned Timberland Production (as defined by Government Code Section 51104(g)). Therefore, the project would not conflict with existing zoning, or cause rezoning or conversion of forest land, timberland, or timberland zoned Timberland Production. There would be *no impact*. No mitigation is required.



e) Involve other changes in the existing environment, which, due to their location or nature, could result in conversion of Farmland to non-agricultural use or conversion of forest land to non-forest use?

No Impact. The project site is surrounded by industrial and residential land uses and consists of previously disturbed land that was historically used as a landfill and a substation. The project site and nearby area do not support Farmland, and there is no forest land on or nearby the project site. Project operations would consist mainly of site maintenance and monitoring activities and would not result in indirect or direct conversion of Farmland to non-agricultural use or conversion of forest land to non-forest use. Therefore, there would be **no impact**. No mitigation is required.



3.3 Air Quality

	ENVIRONMENTAL ISSUES	Potentially Significant Impact	Less Than Significant with Mitigation Incorporated	Less-Than- Significant Impact	No Impact
III. Air	Quality.				
	available, the significance criteria established by th n control district may be relied on to make the follo			nent district or	air
district a	nificance criteria established by the applicable air available to rely on for significance nations?	🛛 Yes		🗌 No	
Would t	he project:				
a)	Conflict with or obstruct implementation of the applicable air quality plan?			\boxtimes	
b)	Result in a cumulatively considerable net increase of any criteria pollutant for which the project region is non-attainment under an applicable federal or state ambient air quality standard?				
c)	Expose sensitive receptors to substantial pollutant concentrations?			\boxtimes	
d)	Result in other emissions (such as those leading to odors) adversely affecting a substantial number of people?			\boxtimes	

3.3.1 Environmental Setting

The U.S. Environmental Protection Agency has established national ambient air quality standards (NAAQS) for six criteria air pollutants, which are known to be harmful to human health and the environment: carbon monoxide, lead, nitrogen dioxide, ozone, particulate matter (which is categorized into particulate matter less than or equal to 10 microns in diameter [PM₁₀] and particulate matter less than or equal to 2.5 microns in diameter [PM_{2.5}]), and sulfur dioxide. The State of California has established the California ambient air quality standards (CAAQS) for these six pollutants, as well as for sulfates, hydrogen sulfide, vinyl chloride, and visibility-reducing particles. NAAQS and CAAQS were established to protect the public from adverse health impacts caused by exposure to air pollution. A brief description of the criteria air pollutants and their effects on health is provided in Table 3.3-1.



Pollutant	Sources	Effects
Ozone	Ozone is a secondary air pollutant produced in the atmosphere through a complex series of photochemical reactions involving reactive organic gases (ROG), also sometimes referred to as volatile organic compounds by some regulating agencies, and nitrogen oxides (NO _X). The main sources of ROG and NO _X , often referred to as ozone precursors, are products of combustion processes (including motor vehicle engines) and the evaporation of solvents, paints, and fuels.	Ozone causes eye irritation, airway constriction, and shortness of breath and can aggravate existing respiratory diseases, such as asthma, bronchitis, and emphysema.
Carbon monoxide	Carbon monoxide (CO) is usually formed as the result of the incomplete combustion of fuels. The single largest source of CO is motor vehicle engines; the highest emissions occur during low travel speeds, stop-and-go driving, cold starts, and hard acceleration.	Exposure to high concentrations of CO reduces the oxygen-carrying capacity of the blood and can cause headaches, nausea, dizziness, and fatigue; impair central nervous system function; and induce angina (chest pain) in persons with serious heart disease. Very high levels of CO can be fatal.
Particulate matter	Some sources of particulate matter, such as wood burning in fireplaces, demolition, and construction activities, are more local in nature, while others, such as vehicular traffic, have a more regional effect.	Scientific studies have suggested links between fine particulate matter and numerous health problems, including asthma, bronchitis, and acute and chronic respiratory symptoms, such as shortness of breath and painful breathing. Recent studies have shown an association between morbidity and mortality and daily concentrations of particulate matter in the air.
Nitrogen dioxide	Nitrogen dioxide (NO ₂) is a reddish-brown gas that is a byproduct of combustion processes. Automobiles and industrial operations are the main sources of NO ₂ .	Aside from its contribution to ozone formation, NO_2 can increase the risk of acute and chronic respiratory disease and reduce visibility.
Sulfur dioxide	Sulfur dioxide (SO ₂) is a combustion product of sulfur or sulfur-containing fuels, such as coal and diesel.	SO ₂ is also a precursor to the formation of particulate matter, atmospheric sulfate, and atmospheric sulfuric acid formation that could precipitate downwind as acid rain.
Lead	Leaded gasoline, lead-based paint, smelters (metal refineries), and the manufacture of lead storage batteries have been the primary sources of lead released into the atmosphere, with lead levels in the air decreasing substantially since leaded gasoline was eliminated in the United States. arbon monoxide; NO ₂ = nitrogen dioxide; NO _x = nitrogen	Lead has a range of adverse neurotoxic health effects.

Notes: CO = carbon monoxide; NO₂ = nitrogen dioxide; NO_x = nitrogen oxides; ROG = reactive organic gases; SO₂ = sulfur dioxide.

Source: EPA 2018



The project site is located in Sacramento County within the Sacramento Valley Air Basin (SVAB). The SVAB is bounded on the north by the North East Plateau Air Basin, on the south by the San Joaquin Valley Air Basin, on the east by the southern portion of the Cascade Range and the northern portion of the Sierra Nevada, and on the west by the Coast Ranges. Sacramento County is currently designated as nonattainment for both the federal and state ozone standards, the federal PM_{2.5} standard, and the state PM₁₀ standard. The region is designated as in attainment or being unclassifiable for all other NAAQS and CAAQS (CARB 2019).

The Sacramento Metropolitan Air Quality Management District (SMAQMD) is the local agency responsible for air quality planning and development of air quality plans in the project area. SMAQMD maintains an attainment plan for achieving the state and federal ozone standards that was updated and approved by the SMAQMD Board and the California Air Resources Board (CARB) in 2017. The air quality plan establishes strategies to achieve compliance with the NAAQS and CAAQS ozone standards in all areas within SMAQMD's jurisdiction. There are currently no plans available for achieving the federal PM_{2.5} or state PM₁₀ standards. SMAQMD develops regulations and emission reduction programs to control emissions of criteria air pollutants, ozone precursors (oxides of nitrogen [NO_X] and reactive organic gases [ROG]), toxic air contaminants (TACs), and odors within its jurisdiction.

SMAQMD published the *Guide to Air Quality Assessment in Sacramento County*, which was last updated in April 2020 and provides air quality guidance for the preparation of CEQA documents. This guide establishes SMAQMD-recommended thresholds of significance for criteria air pollutants for the evaluation of air quality impacts in Sacramento County. CEQA-related air quality thresholds of significance are tied to achieving or maintaining the attainment designation with the NAAQS and CAAQS, which are scientifically substantiated, numerical concentrations of criteria air pollutants established to protect the public from adverse health impacts. For the purposes of this project, the following thresholds of significance, which are based on the SMAQMD-recommended thresholds, are used to determine whether project-generated emissions would produce a significant localized and/or regional air quality impact such that human health would be adversely affected.

Air quality impacts would be significant if the project would:

- result in construction-generated emissions of NO_X exceeding 85 pounds per day (lbs/day), PM₁₀ exceeding 80 lbs/day or 14.6 tons per year (tpy), or PM_{2.5} exceeding 82 lbs/day or 15 tpy;
- result in operational emissions of ROG exceeding 65 lbs/day, NOx exceeding 65 lbs/day, PM₁₀ exceeding 80 lbs/day or 14.6 tpy, or PM_{2.5} exceeding 82 lbs/day or 15 tpy;



- result in carbon monoxide emissions that would violate or contribute substantially to concentrations that exceed the 1-hour CAAQS of 20 parts per million (ppm) or the 8hour CAAQS of 9 ppm during construction and operations;
- expose any off-site sensitive receptor to a substantial incremental increase in TAC emissions that exceed 10 in one million for carcinogenic risk (i.e., the risk of contracting cancer) and/or a noncarcinogenic hazard index of 1.0 or greater; or
- create objectional odors affecting a substantial number of people.

In addition to these thresholds, all SMAQMD-recommended BMPs (and use of Best Available Control Technology (BACT)) shall be implemented to minimize emission of PM_{10} and $PM_{2.5}$. Without the application of BMPs and BACT, the threshold for PM_{10} and $PM_{2.5}$ during construction and operations is zero pounds per day.

3.3.2 Discussion

a) Conflict with or obstruct implementation of the applicable air quality plan?

Less than Significant. The project involves the installation of a soil cover and construction of drainage improvements within the project site. Upon completion of the soil cover and drainage improvement and implementation of the post-remediation site monitoring and maintenance plan, vehicle trips would be minimal and infrequent. Thus, there would be no long-term increase in mobile-source emissions. Therefore, the project's long-term operational emissions of criteria air pollutants and precursors would be below the SMAQMD-recommended thresholds, would not contribute to the exceedance of the NAAQS or CAAQS in the County, and would be consistent with all applicable air quality plans.

Construction activities would occur over a period of 6-9 months, both starting and ending in 2022. Project construction would result in temporary emissions of ROG, NO_X, PM₁₀, and PM_{2.5} associated with construction activities (e.g., site preparation, grading), operation of off-road equipment, material delivery (up to 50 truck trips could occur per day to haul fill material to the site), and worker commute trips. Fugitive dust emissions of PM₁₀ and PM_{2.5} would be primarily associated with site preparation and earthwork and vary as a function of soil silt content, soil moisture, wind speed, acreage of disturbance, and unpaved vehicle miles traveled. Exhaust from off-road equipment can also contain PM₁₀ and PM_{2.5}. Emissions of ozone precursors, ROG and NO_x, are associated primarily with construction equipment and on-road mobile exhaust. Construction activities associated with the project would likely require the use of equipment such as excavators, dozers, haul trucks (up to 50 truck trips could occur per day to haul fill material to the site), water trucks, loaders, and hammer compactors, as well as other diesel-fueled equipment, as necessary. Construction would be generally separated into five components: site preparation, concrete demolition, rough grading, soil cover placement, and drainage improvements.



Construction-generated emissions were estimated using the California Emissions Estimator Model (CalEEMod) Version 2016.3.2 computer program. Modeling was based on project-specific information, where available; reasonable assumptions based on typical construction activities; and default values in CalEEMod that are based on the project's location and land use type. As discussed in Chapter 2, soil stabilization and dust suppression activities would be used as part of the WPCP and would satisfy the requirements of Fugitive Dust Rule 403, set forth by SMAQMD, which would minimize emissions of PM₁₀ and PM_{2.5}. These measures would be consistent with the best management practices and best available control technology practices required by SMAQMD. These activities are included in the air guality modeling. Also, as noted in Chapter 2, the project would adhere to strict daily construction hours (7 a.m. to 6 p.m. on Monday through Saturday and 9 a.m. to 6 p.m. on Sunday). The construction analysis assumes that all construction equipment would be used for 8 hours each day. Worst-case construction emissions were estimated based on anticipated construction activities that would occur simultaneously (e.g., concrete demolition, pond excavation, cover soil placement, material hauling) over a $4\frac{1}{2}$ -month period. Table 3.3-2 summarizes the modeled maximum daily emissions from construction activities for all pollutants. For assumptions and modeling inputs, refer to Appendix A.

	Maximum Daily Emissions (Ibs/day)			
	ROG	NOx	PM ₁₀ (exhaust/fugitive)	PM _{2.5} (exhaust/fugitive)
Construction-Related Emissions	3.4	41.5	1.6/48.3	1.5/7.5
SMAQMD threshold of significance ^a	No Threshold	85	80	82
Exceeds threshold?	No	No	No	No

Table 3.3-2 Summary of Emissions Generated during Project Construction

Notes: ROG = reactive organic gases; NO_X = oxides of nitrogen; PM_{10} = particulate matter less than or equal to 10 microns in diameter; $PM_{2.5}$ = particulate matter less than or equal to 2.5 microns in diameter; Ibs/day = pounds per day; SMAQMD = Sacramento Metropolitan Air Quality Management District.

^{a.} Represents SMAQMD threshold of significance with compliance with SMAQMD Fugitive Dust Rule 403 using dust suppression activities and soil stabilization.

See Appendix A for details.

Source: Modeled by Ascent Environmental in 2020

As shown in Table 3.3-2, project construction would not generate emissions in excess of the SMAQMD thresholds for ROG, NO_x, PM₁₀, or PM_{2.5}. Therefore, this impact would be *less than significant*, and no mitigation is required.

b) Result in a cumulatively considerable net increase of any criteria pollutant for which the project region is non-attainment under an applicable federal or state ambient air quality standard?

Less than Significant. Sacramento County is currently in nonattainment for the federal and state ozone, state PM₁₀, and federal PM_{2.5} standards. As discussed above,



construction of the project would result in temporary emissions of criteria air pollutants, but project operational emissions would be negligible. Ozone impacts are the result of cumulative emissions from numerous sources that can be inside or outside the region. Ozone is formed in chemical reactions involving NO_X, ROG, and sunlight. Particulate matter (PM₁₀ and PM_{2.5}) has the potential to cause cumulative local impacts. For example, particulate matter could cause local issues if several unrelated grading or earth-moving activities occurred simultaneously at nearby sites, especially if conditions were dry and/or involved high winds. Such a scenario is not expected because no future projects have been planned or permitted adjacent to the project site that would be under construction at the same time as the project. Additionally, the soil stabilization and dust suppression activities that would be used as part of the WPCP would satisfy the requirements of Fugitive Dust Rule 403 and, thus, would minimize emissions of PM₁₀ and PM_{2.5}. As discussed previously, project-related emissions of NO_X, ROG, PM₁₀, and PM_{2.5} would not exceed SMAQMD thresholds during construction activities. Because construction emissions would be temporary and would not exceed SMAQMD thresholds, dust suppression measures would be taken, and minimal long-term emissions would be generated during project operations, project-generated emissions would not be cumulatively considerable, and this impact would be less than *significant*, and no mitigation is required.

c) Expose sensitive receptors to substantial pollutant concentrations?

Less than Significant. Sensitive receptors are generally considered to include those land uses where exposure to pollutants could result in health-related risks to sensitive individuals, such as children and the elderly. Residential dwellings, schools, hospitals, playgrounds, and similar facilities are of primary concern because of the presence of individuals particularly sensitive to pollutants and the potential for these individuals to experience increased and prolonged exposure to pollutants. The nearest sensitive receptors are the single-family residences west of the project site, the closest residence being approximately 780 feet from the nearest project site boundary. Other residential receptors located more distant from the project site include single-family residences in the New Era Park neighborhood, located approximately 930 feet south of the nearest project site boundary.

In terms of existing hazardous gases on the project site associated with historical landfilling, estimates of current and future landfill gas generation from the former NCLF were modeled in 2020. This evaluation indicated that the wastes in place have largely undergone the decomposition process that would generate landfill gas, and only residual volumes of landfill gas are currently being generated. The existing decomposition rate is very low, slowly declining, and is expected to continue to decline over time, which is normal at old landfill sites. While the modeling concluded that landfill gas generation and migration potential is considered to be very low, it is possible that, during final placement of the cover system, landfill gas migration may shift based on the adjustments to the surface contours. However, as part of the project, SMUD would continue to monitor landfill gas migration using the existing landfill gas monitoring system, including during the post-remediation period to ensure methane levels at the property



boundary are in compliance with state requirements for subsurface combustible gas migration control (Miller and Minshew, pers. comm., 2020).

During construction, particulate matter from diesel construction equipment exhaust is the primary TAC of concern. As shown above in Table 3.3-2, construction-related activities would result in emissions of 1.6 lbs/day of PM₁₀ and 1.5 lbs/day of PM_{2.5}, which would not exceed the SMAQMD thresholds. Additionally, the closest sensitive receptors are at a distance to which PM₁₀ and PM_{2.5} would dissipate before reaching them (780 feet away or farther). Furthermore, construction would occur temporarily and intermittently over a limited period of 6–9 months, a duration substantially shorter than the exposure period used for typical health risk calculations (i.e., 30 years). The project would also not generate substantial emissions during project operation as additional onsite activities would not occur following construction. Therefore, the project's short-term construction activities and long-term operation would not expose sensitive receptors to health risks caused by substantial or prolonged TAC concentrations. This impact would be **less than significant**, and no mitigation is required.

d) Result in other emissions (such as those leading to odors) adversely affecting a substantial number of people?

Less than Significant. The project site is located on properties that were historically used for landfill operations and/or disposal sites from approximately 1940 to 1949, 1980, and 1993. Because of the level of regulations associated with solid waste disposal at the time it was in use, the NCLF does not have a final cover or liner system. The project would include installing a 2-foot-thick soil cover, which would trap odorous emissions under the soil and, thus, reduce odors from existing conditions. Activities associated with project operation would be limited and would not generate any new odors.

Minor odors from the use of heavy equipment during construction would be temporary and intermittent and would dissipate rapidly from the source with increases in distance. As discussed above, the nearest residential receptors are approximately 780 feet west of the nearest project site boundary, which is sufficiently distant from the project site to allow for substantial odor dissipation.

For the reasons listed above, implementation of the project would not result in exposure of a substantial number of people to objectionable odors during construction or operation. Thus, this impact would be *less than significant*, and no mitigation is required.



3.4 Biological Resources

	ENVIRONMENTAL ISSUES	Potentially Significant Impact	Less Than Significant with Mitigation Incorporated	Less- Than- Significant Impact	No Impact
IV. Bio	logical Resources.				
Would t	he project:				
a)	Have a substantial adverse effect, either directly or through habitat modifications, on any species identified as a candidate, sensitive, or special- status species in local or regional plans, policies, or regulations, or by the California Department of Fish and Wildlife or the U.S. Fish and Wildlife Service?				
b)	Have a substantial adverse effect on any riparian habitat or other sensitive natural community identified in local or regional plans, policies, or regulations or by the California Department of Fish and Wildlife or the U.S. Fish and Wildlife Service?				
c)	Have a substantial adverse effect on state or federally protected wetlands (including, but not limited to, marsh, vernal pool, coastal, etc.) through direct removal, filling, hydrological interruption, or other means?				
d)	Interfere substantially with the movement of any native resident or migratory fish or wildlife species or with established native resident or migratory wildlife corridors, or impede the use of native wildlife nursery sites?				
e)	Conflict with any local policies or ordinances protecting biological resources, such as a tree preservation policy or ordinance?				
f)	Conflict with the provisions of an adopted Habitat Conservation Plan, Natural Community Conservation Plan, or other approved local, regional, or state habitat conservation plan?				\boxtimes

3.4.1 Environmental Setting

This section describes biological resources in the project site and evaluates potential impacts on such resources as a result of project implementation. To determine the biological resources that may be subject to project impacts, Ascent biologists reviewed the following data sources:

- California Natural Diversity Database (CNDDB) (CNDDB 2020);
- California Native Plant Society Online Inventory of Rare and Endangered Plants (CNPS 2020);



- U.S. Fish and Wildlife Service (USFWS) Information, Planning, and Consultation System (USFWS 2020a); and
- USFWS National Wetlands Inventory (USFWS 2020b).

In addition, an Ascent biologist conducted a reconnaissance survey of the project site on September 17, 2020.

Vegetation and Habitat Types

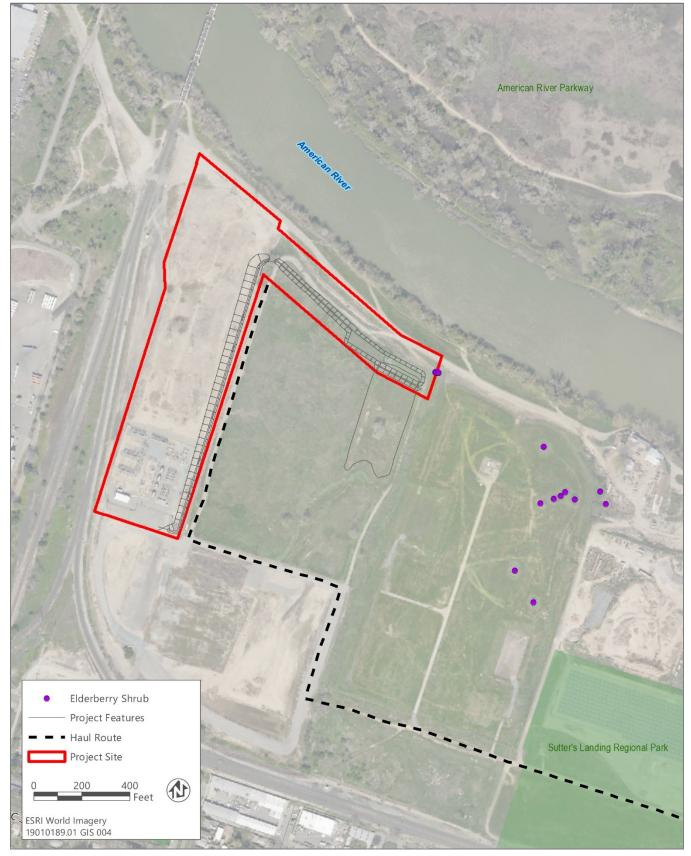
The project site and the surrounding area has been historically disturbed due to levee construction and urban development. The majority of the project site supports annual grassland and had been maintained/mowed for fire control purposes prior to the September 17, 2020, site visit. Plants observed within the project site include grasses and herbs that were hydroseeded for erosion control, such as clover (*Trifolium* sp.), rabbit's foot grass (*Polypogon monspeliensis*), and Italian ryegrass (*Festuca perennis*). There is a small cluster of invasive seedlings consisting of tree-of-heaven (*Ailanthus altisima*), black locust (*Robinia* sp.), and nonnative catalpa (*Catalpa* sp.) seedlings in the north central portion of the project site. Other plants observed include wild oat (*Avena* sp.), switchgrass (*Panicum virgatum*), Bermuda grass (*Cynodon dactylon*), Italian thistle (*Carduus pycnocephalus*), blessed milkthistle (*Silybum marianum*), yellow starthistle (*Centaurea solstitialis*), hemp dogbane (*Apocynum cannabinum*), sweet pea (*Lathyrus latifolius*), Russian thistle (*Salsola tragus*), perennial pepperweed (*Lepidium latifolium*), telegraph weed (*Heterotheca grandiflora*), Himalayan blackberry (*Rubus armeniacus*), and blue elderberry (*Sambucus nigra*).

Elderberry Shrubs

A cluster of five blue elderberry shrubs was identified within 100 feet of the project site. The nearest of the elderberry shrubs within the cluster is 4 and 13 feet from the eastern property line of the project site and approximately 50 and 59 feet from the edge of the proposed infiltration pond. The identified shrubs are shown in Figure 3.4-1. Elderberry shrubs are obligate host plants for valley elderberry longhorn beetle (*Desmocerus californicus dimorphus*), listed as a threatened species under the federal Endangered Species Act (ESA). Shrubs with live stems 1 inch or greater in diameter are considered suitable habitat for the valley elderberry longhorn beetle in California's Central Valley. Sustainable populations of valley elderberry longhorn beetle also require habitat connectivity because individual beetles normally require shrub canopy spacing of less than 100 feet for dispersal. Therefore, optimal habitat for valley elderberry longhorn beetle is considered riparian woodlands with large, mostly continuous populations of mature elderberry shrubs. USFWS has designated an area of critical habitat for valley elderberry longhorn beetle and an area of critical habitat for valley elderberry longhorn beetle and row and shabitat north of the American River.



North City Landfill Closure Project October 2020



Source: Adapted by Ascent Environmental in 2020 Figure 3.4-1 Elderberry Shrubs in the Vicinity of the Project Site



Review of historical topographic maps and historical aerial imagery revealed that the project area has not been part of the riparian area of the American River for at least 120 years. The elderberry shrubs appear to have sprouted during the summer 2011. A fire in 2014 and subsequent vegetation removal thinned out the area since then.

All five elderberry shrubs are within 100 feet of proposed construction activities and have stems that are between 1 inch and 2 inches in diameter at ground level. None of the shrubs are growing in riparian habitat, and no exit holes for valley elderberry longhorn beetle were observed.

Special-Status Species

Special-status species are plants and animals that are legally protected under the ESA, California Endangered Species Act (CESA), California Fish and Game Code, or local plans, policies, and regulations or that are otherwise considered sensitive by federal, state, or local resource conservation agencies. For this IS/MND, special-status species are defined as:

- species listed or proposed for listing as threatened or endangered under the ESA;
- species designated as candidates for listing as threatened or endangered under the ESA;
- species listed, proposed for listing, or candidates for listing as threatened or endangered under CESA;
- species listed as fully protected under the California Fish and Game Code;
- animals identified by CDFW as species of special concern;
- plants considered by CDFW to be "rare, threatened or endangered in California" and assigned a California Rare Plant Ranks of 1A, presumed extinct in California; 1B, considered rare or endangered in California and elsewhere; 2A, presumed extinct in California but more common elsewhere; and 2B, considered rare or endangered in California but more common elsewhere;
- species considered a locally significant species—that is, species that are not rare from a statewide perspective but are rare or uncommon in a local context, such as in a county or region (CEQA Section 15125[c]), or that are so designated in local or regional plans, policies, or ordinances (State CEQA Guidelines Appendix G); and
- taxa (i.e., taxonomic categories or groups) that meet the criteria for listing even if they are not currently included on any list, as described in CCR Section 15380 of the State CEQA Guidelines.



Based on a review of existing data sources (CNDDB 2020; CNPS 2020; USFWS 2020a), 28 special-status wildlife species and 17 special-status plant species have potential to occur in the project area (Appendix B). Species ranges and habitat requirements were further evaluated to determine potential for occurrence on the project site. Because it is highly disturbed, the project site does not contain suitable habitat for any of the special-status plant species. Therefore, no special-status plant species are expected to occur on the project site. Refer to Appendix B for additional detail. Out of the 28 special-status wildlife species, three species are considered likely to occur in or immediately adjacent to the project site: valley elderberry longhorn beetle, Swainson's hawk (*Buteo swainsoni*), and white-tailed kite (*Elanus leucurus*).

3.4.2 Discussion

a) Have a substantial adverse effect, either directly or through habitat modifications, on any species identified as a candidate, sensitive, or special-status species in local or regional plans, policies, or regulations, or by the California Department of Fish and Wildlife or the U.S. Fish and Wildlife Service?

Less than Significant with Mitigation Incorporated. Ground disturbance associated with the project would occur within previously disturbed land, and as explained above, no special-status plants are expected to occur on the site. Therefore, the project would have no impact on special-status plant species. The project has potential to adversely affect valley elderberry longhorn beetle, Swainson's hawk, white-tailed kite, and other nesting birds. Potential impacts on these species are addressed below.

Valley Elderberry Longhorn Beetle

The project has the potential to result in incidental take of valley elderberry longhorn beetle without avoidance measures through disturbance of elderberry shrubs. Valley elderberry longhorn beetle habitat may be affected by ground disturbance within 100 feet of elderberry shrubs. A cluster of five elderberry shrubs was found between 4 and 13 feet from the eastern project boundary and between 50 and 57 feet from the proposed infiltration pond. The five elderberry shrubs are located within previously disturbed ruderal habitat that burned in 2014. Remnant stumps of larger elderberry shrubs were also observed in proximity to these five shrubs.

Some of these stumps have holes similar to exit holes, but a determination as to whether the holes were created before or after removal could not be reached. All five elderberry shrubs observed have one stem between 1 and 2 inches in diameter at ground level, and no exit holes were observed on any of the stems. All five elderberry shrubs are behind a chain-link fence. The USFWS *Framework for Assessing Impacts to the Valley Elderberry Longhorn Beetle (Desmocerus californicus dimorphus)* (Framework) (USFWS 2017) details a protocol for determining occupancy of valley elderberry longhorn beetle. Based on this protocol, an evaluation of valley elderberry longhorn beetle occurrences and habitat within 2,652 feet (800 meters) was conducted.



Although the project site is not within continuous riparian vegetation cover, riparian vegetation is approximately 140 feet north of the elderberry cluster along the American River. A large homeless encampment is currently present in this riparian habitat. The next nearest elderberry shrub is 525 feet (160 meters) to the east within private property. The nearest valley elderberry longhorn beetle known occurrence (CNDDB Occ. No. 281) is approximately 890 feet (277 meters) to the northwest. Occurrence number 281 dates to 2009 and is from the south bank of the American River within riparian habitat. The other two occurrences within 2,652 feet date back to 1984 and are located within the north bank of the American River (CNDDB Occ. Nos. 6 and 9) also within riparian habitat. CNDDB occurrence number 6 is part of USFWS-designated critical habitat for valley elderberry longhorn beetle. Based on the elderberry survey and analysis following the Framework, we cannot dismiss the potential for the elderberry stumps, proximity of riparian habitat, and known recent occurrences of valley elderberry longhorn beetles within 2,526 feet of the project site.

Although the project would not result in the removal of these five elderberry shrubs, the shrubs are located within 20 feet of the project footprint and the closest soil disturbance to the shrubs is approximately 50 feet; thus, there is potential for direct and indirect impacts on elderberry shrubs, such as excessive dust created by construction activities depositing on elderberry shrub leaves and grading in proximity to the shrubs causing damage to the roots. These activities could adversely affect the health and vigor of the shrubs, ultimately resulting in their death and the loss of valley elderberry longhorn beetles that inhabit the shrubs. Direct or indirect incidental take of habitat for a federally listed species is considered a potentially significant impact. With implementation of the mitigation measures, adverse impacts to VELB are not expected and take is not anticipated.

Mitigation Measure 3.4-1: Avoid Elderberry Shrubs

To maintain the health and vigor of elderberry shrubs, SMUD shall avoid the elderberry shrubs and implement the following incidental take avoidance measure:

1. No grading would occur within 20 feet of the dripline of the elderberry shrubs.

SMUD shall implement the following impact avoidance measures for activities conducted between 20 and 100 feet of elderberry shrubs to avoid incidental take during construction:

- 1. The presence of elderberry shrubs in the construction area and vicinity will be documented on work orders, and the SMUD project manager will be informed.
- 2. A qualified biologist shall provide training for all contractors, work crews, and any on-site personnel on the status of valley elderberry longhorn beetle, its host plant and habitat, the need to avoid damaging the elderberry shrubs, and the possible penalties for non-compliance.



- 3. A 20-foot exclusion boundary around elderberry shrubs will be clearly flagged or fenced in the field and marked on construction plans, and signs will be posted with the following information: "This area is habitat of the valley elderberry longhorn beetle, a threatened species, and must not be disturbed. This species is protected by the Endangered Species Act of 1973, as amended. Violators are subject to prosecution, fines, and imprisonment." The signs shall be clearly readable and must be maintained for the duration of construction.
- 4 The excluded zone will be designated an Environmentally Sensitive Area and a biological monitor will be required to supervise rough grading of the infiltration pond. The monitor will have the authority to stop work if personnel are out of compliance with the valley elderberry longhorn beetle avoidance measures or if there is a risk that incidental take may occur.
- 5 Watering of the site for dust suppression will help reduce the amount of dust that could affect the health and vigor of the elderberry shrubs.

Significance after Mitigation

Implementation of Mitigation Measure 3.4-1 would minimize impacts on valley elderberry longhorn beetle by avoiding the elderberry shrubs, documenting the location of the shrubs on work orders, implementing worker environmental awareness training, fencing or flagging an avoidance area at least 20 feet from the dripline of the elderberry shrubs, watering of the site would reduce dust that could affect the health and vigor of the shrubs, and conducting biological monitoring during rough grading activities of the infiltration pond. With implementation of Mitigation Measure 3.4-1, the potential impact on valley elderberry longhorn beetle would be reduced to a *less-than-significant* level.

Swainson's Hawk, White-Tailed Kite, and Other Nesting Birds

The project involves landfill closure activities at the North City property, which would include demolition of the substation concrete slab and piers, regrading of the site, placement of soil cover, and drainage improvements. The closure activities proposed for Lot 31 consist of regrading the site, constructing an infiltration pond, making drainage improvements, and placing soil cover over areas that contain waste. Although construction activities would result in the temporary disturbance of foraging habitat, after the soil cover placement is complete, the project site would continue to provide and will slightly expand the available foraging habitat for Swainson's hawk and other raptors.

The demolition of the North City substation concrete slab and piers within the NCLF property would result in 3.2 acres of developed habitat reverting to grassland habitat after remediation is completed. Although the temporary disturbance to foraging habitat would occur, there is adjacent foraging habitat in parcels next to the site and along the north shore of the American River; thus, no mitigation for the temporary disturbance to foraging habitat is required.



The project site does not contain trees that could provide suitable nesting habitat for Swainson's hawk or white-tailed kite; however, trees within the American River riparian area and the New Era Park, Boulevard Park, and Marshall School and other nearby neighborhoods provide habitat suitable for these and other raptor species. White-tailed kites generally nest within 0.5 mile of foraging habitat and are rarely found away from their preferred foraging habitats, which include alfalfa and other hay crops, irrigated pastures, sugar beets, and tomatoes (Erichsen et al. 1994; Dunk 1995; CDFW 2005). Swainson's hawk nest sites are generally located within approximately two miles of suitable foraging habitat, which consists of alfalfa, disced fields, fallow fields, dryland pasture, beets, tomatoes, irrigated pasture, grains, other row crops, and uncultivated grasslands (Estep 1989, 2009). Although Swainson's hawks may forage 10 miles or more from their nest sites, foraging habitat within 1 mile of the nest is of primary importance, and reproductive success decreases for Swainson's hawks as distance from foraging habitat increases (Estep 1989; England et al. 1995, cited in Estep 2009; England et al. 1997).

There are 34 known Swainson's hawk nests within 5 miles of the project site. Of these 34 nests, four have been active within the last 5 years, and the nearest of these active nests is within the Boulevard Park neighborhood 0.59 mile south of the project site. A pair of white-tailed kites is suspected to nest in the New Era Park and Boulevard Park neighborhoods; the nearest CNDDB record is across the American River, 818 feet north of the project site. A white-tailed kite pair was observed foraging in the annual grassland east of the project site during the September 17, 2020, site visit. Although the project site does not support trees suitable for nesting raptors, the project site is adjacent to potentially suitable nesting habitat for raptors and native migratory bird species.

Native migratory bird species and their nests are afforded protection under state law even if they do not have a special-status species designation. Destruction of any bird nest or take of the nest or eggs of any bird is a violation of Section 3503 of the California Fish and Game Code. Project construction could include removal of one of the landscape trees and therefore has the potential to result in direct removal of bird nests. Additionally, construction activities occurring during the nesting season (between approximately February 1 and August 31), such as demolition, ground disturbance, and presence of construction equipment and crews, could generate noise and visual stimuli that may result in disturbance to active bird nests, if present, potentially resulting in nest abandonment. Nest abandonment may result in death of chicks or loss of eggs if the adult bird does not return to the nest. Although the loss of nests of common migratory bird or raptor species (e.g., mourning dove, house sparrow, and Cooper's hawk (Accipiter cooperii) would not be considered a significant impact because it would not result in a substantial effect on their populations locally or regionally, cause any population to drop below self-sustaining levels, or result in a trend toward these species being listed as threatened or endangered, destruction of any migratory bird nest is a violation of the Migratory Bird Treaty Act and Section 3503 of the California Fish and Game Code.



As noted above, there are no known occurrences of either Swainson's Hawk or whitetailed kite in the immediate vicinity of the project site. However, because several mature trees are present in the surrounding area and because occurrences of these two species nesting within urban areas have been documented, there is a potential that either species could nest near or adjacent to the project site. If so, there is a potential that construction activities at the project site could disturb active nests, resulting in nest abandonment, which would be considered a significant impact.

In addition to providing potential nesting sites for Swainson's hawk and white-tailed kite, mature trees in the general project area could support nests of common raptors, including Cooper's hawk, red-tailed hawk (*Buteo jamaicensis*), red-shouldered hawk (*Buteo lineatus*), and great horned owl (*Bubo virginianus*). In addition to common raptors, trees adjacent to the project site may also support other common nesting birds. The nests of common raptors and other common birds are protected under Sections 3503 and 3503.5 of California Fish and Game Code. As a result, this impact would be potentially significant without implementation of mitigation.

<u>Mitigation Measure 3.4-2: Avoid or Minimize Effects on Nesting Swainson's Hawk,</u> <u>White-Tailed Kite, and Other Nesting Birds</u>

The following measures shall be implemented to avoid or minimize loss of active Swainson's hawk, white-tailed kite, and other raptor nests:

- If construction (including vegetation removal) would occur during the nesting season (between February 1 and August 31), a SMUD project biologist/biological monitor shall conduct pre-construction nesting bird surveys to determine whether birds are nesting in the work area or within 0.25 mile for Swainson's hawk and 500 feet for all other nesting birds of the project site.
- The pre-construction nesting bird surveys will identify on-site bird species and any nest-building behavior. If no nesting Swainson's hawks are found on or within 0.25 mile of the project site or if no nesting birds are found on or within 500 feet of the project site during the pre-construction clearance surveys, construction activities may proceed as scheduled.
- If pre-nesting behavior is observed but an active nest of common nesting bird has not yet been established (e.g., courtship displays but no eggs in a constructed nest), a nesting bird deterrence and removal program will be implemented. Such deterrence methods include removal of the previous year's nesting materials and removal of partially completed nests in progress. After a nest is situated and identified with eggs or young, it is considered to be "active," and the nest cannot be removed until the young have fledged.



- If active Swainson's hawk nests are found within the nest survey area, the construction contractor shall avoid impacts on such nests by establishing a no-disturbance buffer around the nest. Monitoring of the nest by a qualified biologist during construction activities shall be required if the activity has the potential to adversely affect the nest. Based on guidance for determining a project's potential for affecting Swainson's hawks (Swainson's Hawk Technical Advisory Committee 2000), projects in urban areas have a low risk of adversely affecting nests greater than 600 feet from project activities. Therefore, 600 feet is anticipated to be the adequate buffer size for protecting nesting Swainson's hawks from disturbances associated with the project. However, the qualified biologist shall consult with CDFW to confirm the adequacy of the no-disturbance buffer and/or whether the buffer may be reduced based on the biologist's professional judgment.
- If an active white-tailed kite nest or nest of a common bird species is found on or within 500 feet of the project site during construction, a "noconstruction" buffer zone will be established around the active nest (usually a minimum radius of 50 feet for passerine birds and 500 feet for raptors) to minimize the potential for disturbance of the nesting activity. The project biologist/biological monitor will determine and flag the appropriate buffer size required, based on the species, specific activities being conducted, tolerances of the species, and the nest location. Project activities will resume in the buffer area when the project biologist/biological monitor has determined that the nest(s) is (are) no longer active or the biologist/biological monitor has determined that with implementation of an appropriate buffer, work activities would not disturb the bird's nesting behavior.
- If special-status bird species are found nesting on or within 500 feet of the project site, the project biologist/biological monitor shall notify SMUD's project manager to notify CDFW or USFWS, as appropriate, within 24 hours of the first nesting observation.

Significance after Mitigation

Implementation of Mitigation Measure 3.4-2 would ensure that the project would not result in disturbance to or loss of nesting birds by either undertaking activities outside of nesting bird season or implementing buffers around active nests during the nesting bird season. Therefore, the impact to nesting Swainson's hawk, white-tailed kite, and other nesting birds would be reduced to a *less-than-significant* level.



b) Have a substantial adverse effect on any riparian habitat or other sensitive natural community identified in local or regional plans, policies, or regulations or by the California Department of Fish and Wildlife or the U.S. Fish and Wildlife Service?

No Impact. The project site does not contain riparian habitat or sensitive natural communities. All project activities would take place in previously disturbed areas. Therefore, there would be *no impact* on riparian habitat or other sensitive natural communities, and no mitigation is required.

c) Have a substantial adverse effect on state or federally protected wetlands (including, but not limited to, marsh, vernal pool, coastal, etc.) through direct removal, filling, hydrological interruption, or other means?

No Impact. The project area does not contain any wetland, stream, or other aquatic habitat that could be considered jurisdictional waters of the United States or waters of the state. The proposed drainage ditch would direct on-site runoff into the proposed shallow infiltration pond, and no runoff would occur. Therefore, there would be **no impact** on state-protected or federally protected wetlands or other waters of the United States or waters of the states or waters of the state, and no mitigation is required.

d) Interfere substantially with the movement of any native resident or migratory fish or wildlife species or with established native resident or migratory wildlife corridors, or impede the use of native wildlife nursery sites?

No impact. A search of CDFW's California Essential Habitat Connectivity and Missing Linkages in California Landscape data did not identify any designated essential habitat connectivity areas or missing linkages on the project site or in the immediate project vicinity. Additionally, the project area does not contain any known wildlife nursery sites. The project site is located completely within previously disturbed land, and all project activities, including staging, would occur within the NCLF property. Therefore, there would be *no impact*, and no mitigation is required.

e) Conflict with any local policies or ordinances protecting biological resources, such as a tree preservation policy or ordinance?

Less Than Significant. All of the non-native (i.e., catalpa) or invasive trees (i.e., tree-of-heaven, black locust) that would be removed from the project site are less than 12 inches in diameter at standard height (DSH), and most are less than 2 inches in DSH. Therefore, they do not fall under the definition of private trees that would require a permit from the City of Sacramento. The removal of non-native and invasive trees from the project site is considered a *less-than-significant* impact, and no mitigation is required.



f) Conflict with the provisions of an adopted Habitat Conservation Plan, Natural Community Conservation Plan, or other approved local, regional, or state habitat conservation plan?

No Impact. The project site is not located within the plan area of an adopted habitat conservation plan, natural community conservation plan or other applicable and approved habitat conservation plan. As a result, it would not conflict with the provisions of any such plan. Therefore, the project would result in *no impact*, and no mitigation is required.



3.5 Cultural Resources

	ENVIRONMENTAL ISSUES	Potentially Significant Impact	Less Than Significant with Mitigation Incorporated	Less- Than- Significant Impact	No Impact
V. Cu	ltural Resources.				
Would t	he project:				
a)	Cause a substantial adverse change in the significance of a historical resource pursuant to Section 15064.5?				\boxtimes
b)	Cause a substantial adverse change in the significance of an archaeological resource pursuant to Section 15064.5?		\boxtimes		
c)	Disturb any human remains, including those interred outside of dedicated cemeteries?		\boxtimes		

3.5.1 Environmental Setting

A cultural resources report was prepared by ICF for the project; see Appendix D. In October 2020, a California Historical Resources Information System records search was conducted by the North Central Information Center on the campus of California State University, Sacramento to determine whether prehistoric archaeological, historic-period archaeological, or built-environment historical resources have been previously recorded within the project site, the extent to which the project site has been previously surveyed, and the number and type of cultural resources within a 0.25-mile radius of the project site. The results indicated that there are no previously recorded resources or surveys within the project site. No previous studies have been conducted within the project site (ICF 2020).

There are two known built-environment resources located outside of the project site, but within the 0.25 mile radius. These resources consist of a segment of the Union Pacific Railroad located to the west of the project site and the South Bank American River Levee located north of the project site. One previous cultural resource study has been conducted within 0.25 miles of the project site (ICF 2020).

A pedestrian survey was conducted on October 15, 2020 and revealed one historicperiod archaeological site. The site consists of a refuse dump dating between 1940-1950; previous analysis indicates that intact deposits of the site are located between 3 and 18 feet below ground surface with construction debris overlying the site. The archaeological site was evaluated for potential California Register of Historical Resources (CRHR) eligibly and recommended not eligible due to a lack of data potential and integrity of artifacts due to burn operations at the dump. Previous analysis also indicates that refuse visible on the surface is in a mixed and churned historic-period refuse with modern debris, consistent with observations during the current pedestrian survey (ICF 2020).



3.5.2 Discussion

a) Cause a substantial adverse change in the significance of a historical resource pursuant to Section 15064.5?

No Impact. The records search and the pedestrian survey revealed no builtenvironment historical resources within the project site. Therefore, there would be **no impact** to historical resources, and no mitigation is required.

b) Cause a substantial adverse change in the significance of an archaeological resource pursuant to Section 15064.5?

Less than Significant with Mitigation Incorporated. A historic-period archaeological site was discovered during the pedestrian survey. More specifically, sections of the project site within SMUD's NCLF property contain historic-period and modern refuse fill (up to 31 feet). This resource was evaluated and recommended not eligible for listing on the CRHR (ICF 2020). Therefore, the site is not considered a resource under CEQA.

The City of Sacramento's Lot 31 contains some construction and demolition debris beneath the surface from historic landfill operation. In addition, areas within Lot 31 have further been substantially altered through the installation of a large stormwater retention basin at the eastern extent of the project site. Given these factors, the project site has low sensitivity for buried prehistoric archaeological resources within SMUD's NCLF property and low-to-moderate sensitivity for buried prehistoric archaeological resources within the City's Lot 31. While Lot 31 was on the northern edge of historical disposal activities and was altered by installation of a stormwater retention basin, there is a lowto-moderate potential for pockets of buried historic archaeological resources elsewhere within Lot 31. This impact would be potentially significant.

<u>Mitigation Measure 3.5-1: Worker awareness and response for discovery of</u> <u>previously unknown cultural resources</u>

In the event that a prehistoric archeological site (such as any unusual amounts of stone, bone, or shell) or a historic-period archaeological site (such as concentrated deposits of bottles or bricks with makers marks, amethyst glass, or other historic refuse), is uncovered during grading or other construction activities, all ground-disturbing activity within 100 feet of the discovery shall be halted until a qualified archaeologist can assess the significance of the find. SMUD will be notified of the potential find and a qualified archeologist shall be retained to investigate its significance. If the find is a prehistoric archeological site, the appropriate Native American group shall be notified. Any previously undiscovered resources found during construction will be recorded on appropriate California Department of Parks and Recreation 523 forms and evaluated for significance under all applicable regulatory criteria. If the archaeologist determines that the find does not meet the CRHR standards of significance for cultural resources, construction may proceed. If the find is determined to be significant by the qualified archaeologist (i.e., because the find is determined to constitute either an historical resource or a



unique archaeological resource), the archaeologist shall work with SMUD to follow accepted professional standards such as further testing for evaluation or data recovery, as necessary. If artifacts are recovered from significant historic archaeological resources, they shall be housed at a qualified curation facility. The results of the identification, evaluation, and/or data recovery program for any unanticipated discoveries shall be presented in a professional-quality report that details all methods and findings, evaluates the nature and significance of the resources, analyzes and interprets the results.

Historic-period pieces (e.g., bottles, bricks, etc.), if encountered, are only considered potentially significant and requiring evaluation pursuant to this measure within the Lot 31 portion of the project site.

Implementation of Mitigation Measure 3.5-1 would reduce potential impacts to archaeological resources discovered during project construction activities to a *less-than-significant* level by requiring preservation options and proper curation if significant artifacts are recovered.

c) Disturb any human remains, including those interred outside of formal cemeteries?

Less than significant with mitigation incorporated. There are no known past cemeteries or burials on the project site or immediate area. However, because earthmoving activities associated with project construction would occur, there is potential to encounter buried human remains or unknown cemeteries in areas with little or no previous disturbance. This impact would be potentially significant.

Mitigation Measure 3.5-2: Halt ground disturbance upon discovery of human remains

Consistent with the California Health and Safety Code and the California Native American Historical, Cultural, and Sacred Sites Act, if suspected human remains are found during construction, all work shall be halted in the immediate area and place an exclusion zone (lath and flagging) around the burial. The Principal Investigator will notify the City of Sacramento Police Department, who will in turn notify the county coroner to determine the nature of the remains. The coroner shall examine all discoveries of suspected human remains within 48 hours of receiving notice of a discovery on private or State lands (Health and Safety Code Section 7050.5[b]). If the coroner determines that the remains are those of a Native American, he or she shall contact the NAHC by phone within 24 hours of making that determination (Health and Safety Code Section 7050[c]). The NAHC shall then assign a most likely descendant to serve as the main point of Native American contact and consultation. Following the coroner's findings, the MLD, in consultation with the City, shall determine the ultimate treatment and disposition of the remains.

Implementation of Mitigation Measure 3.5-2 would reduce potential impacts related to human remains to a *less-than-significant* level by requiring work to stop if suspected human remains are found, communication with the county coroner, and the proper



identification and treatment of the remains consistent with the California Health and Safety Code and the California Native American Historical, Cultural, and Sacred Sites Act.

3.6 Energy

	ENVIRONMENTAL ISSUES	Potentially Significant Impact	Less Than Significant with Mitigation Incorporated	Less- Than- Significant Impact	No Impact
VI. En	67				
Would t	he project:				
a)	Result in potentially significant environmental impact due to wasteful, inefficient, or unnecessary consumption of energy resources, during project construction or operation?			\boxtimes	
b)	Conflict with or obstruct a state or local plan for renewable energy or energy efficiency?				\boxtimes

3.6.1 Environmental Setting

California relies on a regional power system composed of a diverse mix of natural gas, petroleum, renewable, hydroelectric, and nuclear generation resources:

- **Petroleum**: Petroleum products (gasoline, diesel, jet fuel) are consumed almost exclusively by the transportation sector, which is responsible for almost 90 percent of the petroleum consumed in the state (EIA 2020). In 2015, a total of 15.1 billion gallons of gasoline were sold in California (CEC 2020). To meet CARB regulations, all gasoline and diesel fuel sold in California for motor vehicles is refined to be a specific blend of motor gasoline called California Reformulated Gasoline (EIA 2020).
- **Natural gas**: While the majority of natural gas consumers in California are residential and small commercial users, these users consume only about 35 percent of natural gas in the state. Larger volume gas consumers, such as utilities for electricity generation and industrial consumers, although fewer in number, consume the remaining 65 percent of natural gas used in the state (CPUC 2020).
- Electricity and renewables: In 2002, Senate Bill 1078 established a renewables portfolio standard (RPS) program. The program is jointly implemented by the California Public Utilities Commission and the California Energy Commission and requires all load-serving entities to procure 60 percent of their total electricity retail sales from renewable energy sources by 2030. Most retail sellers met or exceeded their 29-percent interim RPS target in 2018, including all large investor-owned utilities, which provide electricity to 72 percent of all utility customers (CPUC 2019, EIA 2019).
- Alternative fuels: Conventional gasoline and diesel may be replaced (depending on the capability of the vehicle) with many alternative transportation fuels (e.g.,



biodiesel, hydrogen, electricity). Use of alternative fuels is encouraged through various statewide regulations and plans (e.g., Low Carbon Fuel Standard, Assembly Bill 32 Scoping Plan).

3.6.2 Discussion

a) Result in potentially significant environmental impact due to wasteful, inefficient, or unnecessary consumption of energy resources, during project construction or operation?

Less than Significant. Energy would be consumed during project construction to operate and maintain construction equipment and transport construction materials. It also would be consumed for worker commutes. Levels of construction-related fuel consumption were calculated using equipment assumptions consistent with CalEEMod Version 2016.3.2 and fuel consumption factors derived from EMFAC 2011. See Appendix A for detailed calculations. An estimated 1,031 gallons of gasoline and 27,856 gallons of diesel would be consumed during project construction, accounting for both on-site equipment use and off-site vehicle travel for worker commutes and haul trips. This one-time energy expenditure required to construct the project would be nonrecoverable. However, energy needs for project construction would be temporary and would not require additional capacity or increase peak or base period demands for electricity or other forms of energy.

Monitoring and maintenance trips would be essential during implementation of the monitoring and maintenance plan for ensuring that the closed landfills remains safe for surrounding land uses, such as through the inspection of proper site drainage, monitoring of the soil cover, and monitoring of groundwater quality, and these activities would be consistent in terms of type, number, and purpose with existing activities associated with the project site. Therefore, the project would not result in an inefficient, wasteful, or unnecessary consumption of energy resources. This impact would be *less than significant*. No mitigation is required.

b) Conflict with or obstruct a state or local plan for renewable energy or energy efficiency

No Impact. As discussed above, the project would not result in the inefficient, wasteful, or unnecessary consumption of energy resources. Furthermore, the project would not involve the construction or installation of any energy-consuming buildings, structures, or equipment. Thus, the project would not conflict with or obstruct a state or local plan for renewable energy or energy efficiency. The project would have *no impact*, and no mitigation is required.



3.7 Geology and Soils

		ENVIRONMENTAL ISSUES	Potentially Significant Impact	Less Than Significant with Mitigation Incorporated	Less- Than- Significant Impact	No Impact
VII. Ge	olog	gy and Soils.				
Would	the p	project:				
a)	ad	rectly or indirectly cause potential substantial lverse effects, including the risk of loss, injury, death involving:				
	i)	Rupture of a known earthquake fault, as delineated on the most recent Alquist-Priolo Earthquake Fault Zoning Map issued by the State Geologist for the area or based on other substantial evidence of a known fault? (Refer to California Geological Survey Special Publication 42.)				
	ii)	Strong seismic ground shaking?				\boxtimes
	iii)	Seismic-related ground failure, including liquefaction?				\boxtimes
	iv)	Landslides?			\boxtimes	
b)		esult in substantial soil erosion or the loss of osoil?			\boxtimes	
 Be located on a geologic unit or soil that is unstable, or that would become unstable as a result of the project, and potentially result in on- or off-site landslide, lateral spreading, 		stable, or that would become unstable as a substitution such as a such as the project, and potentially result in on-				
d)	Та (1	e located on expansive soil, as defined in able 18-1-B of the Uniform Building Code 994, as updated), creating substantial direct or direct risks to life or property?			\boxtimes	
e)	th wa	ave soils incapable of adequately supporting e use of septic tanks or alternative waste ater disposal systems where sewers are not ailable for the disposal of waste water?				
f)	ра	rectly or indirectly destroy a unique leontological resource or site or unique ologic feature?			\boxtimes	

3.7.1 Environmental Setting

Geology

The project site is within California's Central Valley and situated on Quaternary-age fluvial and alluvial deposits. The Sacramento Valley forms the northern half of the Great Valley, which fills a northwest-trending structural depression bounded on the west by the Great Valley Fault Zone and the southern Coast Ranges and bounded on the east by the Sierra Nevada and the Foothills Fault Zone. Most of the surface of the Great Valley is covered with alluvium of Holocene and Pleistocene age, composed primarily of



sediments from the Sierra Nevada and the Coast Ranges that were carried by rivers and deposited on the valley floor.

The topography of the site is overall flat, with stockpiled soil reaching up to 10 feet tall. Landfill material consisting of construction and demolition debris and municipal waste makes up the first 20–30 feet below ground surface of the NCLF property. Quaternary-age deposits lie beneath the landfill material and are mainly composed of fluvial, poorly graded sands with intermixed gravelly beds and silty sands (Hargis +Associates 2020).

Seismicity

The Great Valley is bounded on the west by the Great Valley fault zone and the Coast Ranges and on the east by the Foothills fault zone and the Sierra Nevada. Relatively few faults in the Great Valley have been active during the last 11,700 years. The closest faults to the project alignment with evidence of displacement during Holocene time are the Dunnigan Hills Fault (approximately 35 miles to the northwest) and the Cleveland Hills Fault (approximately 60 miles to the north). In general, active faults are located along the western margin of the Central Valley (e.g., the Great Valley Fault) and within the Coast Ranges (Jennings 1994).

According to the California Geological Survey Earthquake Shaking Potential for California, the Sacramento region would experience lower levels of shaking less frequently, due to the regions distance from known, active faults. However, very infrequent earthquakes could still cause strong shaking here (CGS 2016). The occurrence of liquefaction during an earthquake can potentially cause reduction in or loss of shear strength, seismically induced settlements, formation of boils, or lateral spreading of the liquefied soil. In order for liquefaction of soils due to ground shaking to occur, it is generally accepted that subsurface soils must be in a relatively loose state, soils must be saturated, soils must be sand like (e.g., non-plastic or of very low plasticity), and the ground motion is of sufficient intensity to act as a triggering mechanism.

Because the project site is flat, slope stability, landslide, and erosion hazards do not present substantial hazards to people and property. Site-specific effects of erosion are generally limited to construction, when stormwater runoff can carry sediment into local waterways or fugitive dust emissions.

Soils

A site investigation of the project site indicated that landfill materials can be grouped into two generalized layers: a construction and demolition debris layer at the surface and an underlying municipal waste layer. The construction and demolition debris layer consists of inert materials, such as concrete, brick, wood, and metal mixed with sandy silts. The underlying municipal waste layer contains household garbage, and portions of the waste have been burned. The burned waste appears black and contains ash, metal, and deformed glass bottles. A layer of construction debris lays at a thickness of 3 to 18



feet above a municipal waste dump. Both the construction debris and municipal waste dump reach a depth of up to 31 feet below ground surface (Brown and Caldwell 2015).

In 1996, the Lot 31 parcel was divided from a larger area that was for owned by Blue Diamond. Areas within the Blue Diamond parcel were historically used for landfill operations and for discharged hydraulic wastes (Appendix D). A site investigation of the Blue Diamond parcel was completed in 2011, during which time it still encompassed the area referred to as Lot 31. Soil borings taken from areas within the current boundary of Lot 31 indicate the presence of some construction and demolition debris and native soils (Kleinfelder 2011). Native soils within the project site consist of Columbia sandy loam (NRCS 2020).

Paleontological Resources

The Society of Vertebrate Paleontology (SVP) has established guidelines for the identification, assessment, and mitigation of adverse impacts on nonrenewable paleontological resources (SVP 2010). Most practicing paleontologists in the United States adhere closely to the SVP's assessment, mitigation, and monitoring requirements as outlined in these guidelines, which were approved through a consensus of professional paleontologists and reflect the currently accepted standard practices. Many federal, state, county, and city agencies have either formally or informally adopted the SVP's standard guidelines for the mitigation of adverse construction-related impacts on paleontological resources. The SVP has helped define the value of paleontological resources and, in particular, indicates the following:

- Vertebrate fossils and fossiliferous (fossil-containing) deposits are considered significant nonrenewable paleontological resources and are afforded protection by federal, state, and local environmental laws and guidelines.
- ► A paleontological resource is considered to be older than recorded history, or 5,000 years before present, and is not to be confused with an archaeological resource.
- Invertebrate fossils are not significant paleontological resources unless they are present within an assemblage of vertebrate fossils or they provide undiscovered information on the origin and character of the plant species, past climatic conditions, or the age of the rock unit itself.
- A project paleontologist, special interest group, lead agency, or local government can designate certain plant or invertebrate fossils as significant.

In accordance with these principles, the SVP outlined criteria for screening the paleontological potential of rock units and established assessment and mitigation procedures tailored to such potential (SVP 2010). Table 3.5-1 lists the criteria for high-potential, undetermined, and low-potential rock units.



	Description	
	High	Geologic units from which vertebrate or significant invertebrate or plant fossils have been recovered. Only invertebrate fossils that provide new information on existing flora or fauna or on the age of a rock unit would be considered significant.
	Undetermined	Geologic units for which little to no information is available.
	Low	Geologic units that are not known to have produced a substantial body of significant paleontological material.

Table 3.5-1 Criteria for Determining Paleontological Potential

Source: SVP 2010

The project site contains quaternary-age deposits that are mainly composed of fluvial, poorly graded sands with intermixed gravelly beds and silty sands (Hargis +Associates 2020). Although not discussed in the SVP standards, artificial fills, surface soils, and high-grade metamorphic rocks do not contain paleontological resources. While such materials were originally derived from rocks, they have been altered, weathered, or reworked such that the discovery of intact fossils would be rare. Therefore, there is little potential for the project site to contain fossils or paleontological resources (SVP 2010).

3.7.2 Discussion

- a) Directly or indirectly cause potential substantial adverse effects, including the risk of loss, injury, or death involving:
- i) Rupture of a known earthquake fault, as delineated on the most recent Alquist-Priolo Earthquake Fault Zoning Map issued by the State Geologist for the area or based on other substantial evidence of a known fault? (Refer to California Geological Survey Special Publication 42.)
- ii) Strong seismic ground shaking?
- iii) Seismic-related ground failure, including liquefaction?

No Impact. Surface ground rupture along faults is generally limited to a linear zone a few yards wide. There are no Alquist-Priolo Earthquake Fault Zones within Sacramento County (CGS 2016). *No impact* would be associated with fault rupture, and no mitigation is required.

iv) Landslides?

Less than Significant. The project site is located within an area of low relief, having nearly flat terrain. Implementation of the project would involve grading and installation of drainage features within the project site. Project plans, including any recontouring for drainage control purposes, would be conducted in a manner consistent with CCR Title 27 Section 21090, which provides requirements for closure and post-closure procedures for landfills (e.g., measures related to drainage, erosion control, and slope stability). Thus, impacts related to landslides would be *less than significant*, and no mitigation is required.



b) Result in substantial soil erosion or the loss of topsoil?

Less than Significant. Construction of the project would include the short-term placement of soil in stockpiles during grading activities. Stockpiled soils would be exposed to wind and water erosion that could transport sediments onto adjacent parcels. However, as part of the project, a soil stockpile management plan would be prepared and implemented at the site. This plan would address the movement, relocation, staging, and use of soil stockpiles on the project site, and would include dust and erosion control measures related to the movement and use of stockpiles that would be subject to review and approval by the project engineer and SMUD. Furthermore, CCR Title 27 Section 21090 provides requirements for closure and post-closure procedures for landfills, including drainage and erosion control and slope stability. Because these requirements require the final cover to be designed to reduce erosion throughout the minimum 30-year post-closure maintenance period and beyond this impact would be *less than significant*, and no mitigation is required.

- c) Be located on a geologic unit or soil that is unstable, or that would become unstable as a result of the project, and potentially result in on- or off-site landslide, lateral spreading, subsidence, liquefaction, or collapse?
- d) Be located on expansive soil, as defined in Table 18-1-B of the Uniform Building Code (1994, as updated), creating substantial direct or indirect risks to life or property?

Less than Significant. The project site is located within an area of low relief, having nearly flat terrain. There are no structures proposed as part of the project that could present a risk to life or property due to the presence of unstable or expansive soils. In addition, per CCR Title 27 Section 21090, the final cover at closure of the project would be designed to accommodate anticipated settlement and subsidence and to withstand the effects of seismic events throughout the minimum 30-year post-closure maintenance period and beyond. Thus, this impact would be *less than significant*, and no mitigation is required.

e) Have soils incapable of adequately supporting the use of septic tanks or alternative waste water disposal systems where sewers are not available for the disposal of waste water?

No Impact. The project would not require the use of septic tanks or alternative wastewater disposal systems. Thus, the project would have **no impact** related to whether the soil is suitable for the use of septic tanks or alternative wastewater disposal systems, and no mitigation is required.

f) Directly or indirectly destroy a unique paleontological resource or site or unique geologic feature?

Less than Significant. The project site contains quaternary-age deposits that are mainly composed of fluvial, poorly graded sands with intermixed gravelly beds and silty



sands (Hargis +Associates 2020). Although not discussed in the SVP standards, artificial fills, surface soils, and high-grade metamorphic rocks do not contain paleontological resources. While such materials were originally derived from rocks, they have been altered, weathered, or reworked such that the discovery of intact fossils would be rare. Therefore, there is little potential for the project site to contain fossils or paleontological resources (SVP 2010). Therefore, the destruction of a unique paleontological resource or site, or the destruction of a unique geological feature, would not be anticipated with project implementation. Thus, this impact would be *less than significant*, and no mitigation is required.



3.8 Greenhouse Gas Emissions

	ENVIRONMENTAL ISSUES	Potentially Significant Impact	Less Than Significant with Mitigation Incorporated	Less- Than- Significant Impact	No Impact
VIII. Gre	eenhouse Gas Emissions.				
Would t	he project:				
a)	Generate greenhouse gas emissions, either directly or indirectly, that may have a significant impact on the environment?			\boxtimes	
b)	Conflict with an applicable plan, policy or regulation adopted for the purpose of reducing the emissions of greenhouse gases?				

3.8.1 Environmental Setting

Greenhouse gases (GHGs) are gases in the earth's atmosphere that trap heat through a phenomenon called the greenhouse effect. Prominent GHGs that contribute to the greenhouse effect are carbon dioxide (CO₂), methane, nitrous oxide,

hydrofluorocarbons, perfluorocarbons, and sulfur hexafluoride. The greenhouse effect occurs when solar radiation enters the earth's atmosphere and infrared radiation is absorbed by GHGs rather than being reflected back into space. This trapping of infrared radiation results in the warming of the atmosphere and is responsible for maintaining a habitable climate on earth. However, GHG emissions from human activities have greatly increased GHG concentrations in the atmosphere and caused levels of warming far above natural levels, resulting in global climate change. It is "extremely likely" that more than half of the observed increase in average global temperature from 1951 to 2010 was caused by anthropogenic (i.e., human-caused) increases in GHG concentrations, along with other anthropogenic forcings (IPCC 2014:5). GHG emissions contributing to global climate change are attributable, in large part, to human activities, electricity generation and consumption, residential and commercial on-site fuel use, and agriculture and forestry.

Climate change is a global issue because GHGs are global pollutants, and even local GHG emissions contribute to global impacts. Many GHGs have long atmospheric lifetimes, from 1 to several thousand years, and persist in the atmosphere for long enough durations to be dispersed around the globe. Although the lifetime of any particular GHG molecule is dependent on multiple variables and cannot be determined with certainty, scientists have concluded that more CO_2 is emitted into the atmosphere than is sequestered by ocean uptake, vegetation, and other forms of sequestration, resulting in a net increase in atmospheric CO_2 (IPCC 2013:467).

SMAQMD is the primary agency responsible for addressing air quality concerns in Sacramento County and has established quantitative significance thresholds for evaluating GHG emissions. For construction emissions generated by land development



projects, the SMAQMD threshold is 1,100 metric tons per year of CO₂ equivalent (MTCO₂e) (SMAQMD 2020).

3.8.2 Discussion

a) Generate greenhouse gas emissions, either directly or indirectly, that may have a significant impact on the environment?

Less than Significant. Project operation would not generate substantial GHG emissions because operational activities would be limited to occasional and infrequent monitoring and maintenance. However, the project would generate GHGs during construction from the use of heavy-duty off-road construction equipment and vehicle use for worker commutes. Construction would include site preparation, concrete demolition, rough grading, soil cover placement, and drainage improvements. The project's construction-related GHG emissions were estimated using CalEEMod Version 2016.3.2. A detailed discussion of the major construction activities and model assumptions is provided in Section 3.3, "Air Quality," and model outputs are included in Appendix A. Total construction activity would result in emissions of 334 MTCO₂e over a period of approximately 6–9 months, which would not exceed SMAQMD's established significance threshold of 1,100 MTCO₂e. Therefore, this impact would be *less than significant*, and no mitigation is required.

b) Conflict with an applicable plan, policy or regulation adopted for the purpose of reducing the emissions of greenhouse gases?

Less than Significant. Plans, policies, and regulations adopted for the purpose of reducing GHG emissions are developed with the purpose of reducing cumulative emissions related, primarily, to long-term operational emissions. As described previously, the project would not generate substantial GHG emissions during operations, and construction-related GHG emissions would be finite and would not exceed SMAQMD's threshold for construction emissions, which were established in order to support statewide GHG emission targets. Thus, the project would not conflict with any applicable plan, policy, or regulation adopted for the purpose of reducing emissions of GHGs. This impact would be *less than significant*, and no mitigation is required.



3.9 Hazards and Hazardous Materials

	ENVIRONMENTAL ISSUES	Potentially Significant Impact	Less Than Significant with Mitigation Incorporated	Less- Than- Significant Impact	No Impact
IX. Ha	zards and Hazardous Materials.				
Would t	he project:				
a)	Create a significant hazard to the public or the environment through the routine transport, use, or disposal of hazardous materials?			\boxtimes	
b)	Create a significant hazard to the public or the environment through reasonably foreseeable upset and/or accident conditions involving the release of hazardous materials into the environment?				
c)	Emit hazardous emissions or handle hazardous or acutely hazardous materials, substances, or waste within one-quarter mile of an existing or proposed school?				
d)	Be located on a site which is included on a list of hazardous materials sites compiled pursuant to Government Code Section 65962.5 and, as a result, would it create a significant hazard to the public or the environment?				
e)	For a project located within an airport land use plan or, where such a plan has not been adopted, within two miles of a public airport or public use airport, would the project result in a safety hazard or excessive noise for people residing or working in the project area?				
f)	Impair implementation of or physically interfere with an adopted emergency response plan or emergency evacuation plan?				\boxtimes
g)	Expose people or structures, either directly or indirectly, to a significant risk of loss, injury, or death involving wildland fires?			\boxtimes	

3.9.1 Environmental Setting

The NCLF property is identified in the California Department of Resources Recycling and Recovery Solid Waste Information System as Facility No. 34-CR-0005, with regulatory status unpermitted and operational status closed. Available information indicates that the NCLF property historically operated as a disposal site, where burning of waste occurred, by the City from approximately 1940 to 1949.

SMUD also used the NCLF property for disposal of soil and construction and demolition debris from construction projects from 1980 through 1993. Adjacent lands to the south, east, and southeast were also historically used as disposal facilities (Brown and Caldwell 2015).



The NCLF property consisting of a layer of construction and demolition debris, which lays over municipal waste. Based on boring and test pit investigations of the NCLF property, the construction and debris layer ranges from 3 to 18 feet thick in the northern portion of the landfill and increases to 19 feet thick toward the southern edge of the property. The municipal waste layer is 8 to 19 feet thick throughout the landfill. At most locations along the west and east slopes of the NCLF property, the depth of landfill materials are 7 to 11 feet deep (Brown and Caldwell 2015).

Testing of the soil indicated the following conditions within the NCLF property (Brown and Caldwell 2015):

- Metals: Total and soluble testing for metals in the soil indicates that arsenic, cadmium, and lead were detected above California Human Health Screening Levels for commercial and industrial land use. These samples were found at a depth of 5 26 feet bgs. Solubility testing indicates that if municipal waste is excavated, copper and lead concentrations would exceed California Soluble Threshold Limit Concentrations limits; and lead would also exceed Toxicity Characteristic Leaching Procedure limits.
- **Petroleum hydrocarbons**: Testing indicates that heavier range petroleum hydrocarbons are prevalent throughout the site, from surface level to 18 feet bgs. The maximum petroleum hydrocarbon detection occurred at 18 feet below ground surface in burned waste in the northern portion of the project site. Native soils beneath the waste materials have minimal levels of contamination.
- Semi-volatile organic compounds: Only one of 69 semi-volatile organic compounds tested was detected in soil samples, and bis(2-ethylhexyl)phthalate detections were below the screening level. Polycyclic aromatic hydrocarbons were present at the project site in mixtures. Exceedances are distributed sporadically across the project site in both surface and subsurface samples.
- **Polychlorinated biphenyls**: Only one of eight polychlorinated biphenyl (PCB) congeners was detected in soil samples, and PCB-1260 detections were below the screening level. These results are consistent with previous investigations in 1984 and 1986, the results of which indicated that PCBs are detected sporadically at the project site in shallow soil (less than 5 feet below ground surface) at concentrations of less than 1 milligram per kilogram.
- **Dioxins/furans**: Dioxins and furans were present in two samples of burned waste but at concentrations below the screening level.

The NCLF property currently has a network of seven landfill gas monitoring wells. Four of the wells are installed in soils outside of the waste limits and the remaining wells are installed in waste materials. The wells are tested for combustible gas (methane) levels on a monthly basis. The methane levels measured at the perimeter (i.e. installed in soil) wells range from non-detect to 0.6 percent, which indicates that the NCLF property is



compliant with state requirement (less than 5 percent) for subsurface combustible gas migration control. Methane gas levels in the in-fill wells (i.e. installed in waste materials) range from 20 percent to 28 percent, during the time period of 2016 to 2020 (Miller and Minshew, pers. comm., 2020).

In 1996, the Lot 31 parcel was divided from a larger area that was for owned by Blue Diamond. Areas within the Blue Diamond parcel were historically used for landfill operations and for discharged hydraulic wastes (Appendix D). A site investigation of the Blue Diamond parcel was completed in 2011, during which time it still encompassed the area referred to as Lot 31. Soil borings taken from areas within the current boundary of Lot 31 indicate the presence of some construction and demolition debris beneath the surface toward the western edge of the parcel, and the presence of arsenic and dieldrin above environmental screening levels 1.5 feet below ground surface (Kleinfelder 2011).

The State Water Resources Control Board's GeoTracker website, which provides data relating to leaking underground storage tanks (USTs) and other types of soil and groundwater contamination, along with associated cleanup activities, did not identify any hazards related to USTs and other types of contamination on or near the project site (SWRCB 2020). The California Department of Toxic Substances Control's (DTSC's) EnviroStor website, which provides data related to hazardous materials spills and cleanups, also did not identify any hazards related to any cleanup sites on or near the project site (DTSC 2020).

With respect to schools, Courtyard Private School is located approximately 0.26 mile from the North City substation and 0.08 mile from the haul route. No other schools are located within one-quarter mile of the project site.

The nearest airport is the Sacramento Executive Airport, located approximately 5.5 miles south of the project site. The project site is not located in a Very High, High, or Moderate Fire Hazard Severity Zone (CAL FIRE 2020).

3.9.2 Discussion

a) Create a significant hazard to the public or the environment through the routine transport, use, or disposal of hazardous materials?

Less than Significant. Construction activities would involve the use of hazardous materials, such as fuels, gasoline, and oil. The use and storage of these materials could potentially expose and adversely affect workers, the public, or the environment through improper handling or use, accident, environmentally unsound disposal methods, fire, explosion, or other emergencies. Exposure to hazardous materials may result in adverse health or environmental effects.

The California Highway Patrol and California Department of Transportation are responsible for enforcing regulations related to the transportation of hazardous materials on local roadways, and the use of these materials is regulated by DTSC, as



outlined in CCR Title 22. SMUD and its construction contractors would be required to comply with the California Environmental Protection Agency's Unified Program, which protects Californians from hazardous waste and hazardous materials by ensuring consistency throughout the state regarding the implementation of administrative requirements, permits, inspections, and enforcement at the local regulatory level. Regulated activities would be managed by the Sacramento County Environmental Management Department, which is the designated Certified Unified Program Agency, and in accordance with the regulations included in the Unified Program (e.g., hazardous materials release response plans and inventories, California Uniform Fire Code hazardous material management plans and inventories). Such compliance would reduce the potential for accidental release of hazardous materials during project construction.

The project would be required to comply with existing laws and regulations regarding the transportation, use, and disposal of hazardous materials. These regulations are specifically designed to protect the public health and the environment and must be adhered to during project construction and operation. Because the project would comply with applicable regulations, the impact would be *less than significant*, and no mitigation is required.

b) Create a significant hazard to the public or the environment through reasonably foreseeable upset and/or accident conditions involving the release of hazardous materials into the environment?

Less than Significant. The project site is located on properties that were historically used as an open dump and burn dump, and most recently used to collect construction and demolition debris. Testing of soil at the project site indicates the presence of hazardous material, such as metals, semi-volatile organic compounds, pesticides, and PCBs. Samples exceeding California Human Health Screening Levels of metals, petroleum hydrocarbons, and semi-volatile organic compounds were at the surface of the NCLF property; and dieldrin and arsenic exceeding environmental screening levels were found approximately 1.5 feet below ground surface within the Lot 31 parcel. Other constituents, such as PCBs and dioxins/furans were present on the site, but at concentrations below environmental screening levels.

In addition, the general types of wastes dumped at the project site are known; however, the specific items buried from the 1940s are unknown. The components of solid waste present potential physical hazards, such as cuts from broken glass and sharp metal objects, splinters from pieces of wood, punctures, from nails and other sharp objects, and scrapes and abrasions from general handling of the solid waste. There also exists the potential for exposure to household hazardous products, such as bleach, cleansers, asbestos, and other chemicals, and potential infectious waste from domestic disposal. In addition, solid waste may emit methane, volatile organic compounds, and hydrogen sulfide during decomposition processes.



Ground-disturbing activity for the NCLF property would reach a maximum depth of 4.75 feet within the majority of the site. The maximum excavation depth, 11.5 feet, would occur along the eastern slope to prepare for construction of the drainage bench. Within Lot 31, the depth of excavation would range from approximately 7 to 3 feet, from the western to the eastern end of the site respectively. The drainage ditch would require a maximum cut of 7 feet below ground surface. Because the municipal waste level is located approximately 3 to 18 feet below ground surface, construction workers may come in contact with portions of the municipal waste layer and contaminated soils during grading activities. This may expose workers to contaminated dust emissions or wastes that contain hazardous constituents, such as asbestos or household products.

During earth moving activities, water would be applied uniformly and lightly throughout the site to to provide adequately control nuisance dust. As discussed in Section 3.3, Air Quality, the WPCP would satisfy the requirements of the Fugitive Dust Rule 403 to reduce PM emissions. This rule would also limit the amount of contaminated dust emitted by the project to the extent feasible, thus reducing the potential for inhalation of contaminated soils associated with the site.

In addition, a site-specific health and safety plan (SSHSP) would be prepared before the start of construction-related activities. The SSHSP would be subject to approval by a Certified Industrial Hygienist. The contents of the SSHSP would include:

- requirements related to worker use of personal protective equipment,
- general field safety procedures,
- standard operating procedures for the handling of potentially hazardous materials, and
- worker safety training requirements.

The SSHSP also requires that all activities associated with the project would be overseen by a health and safety monitor (H&S monitor). The H&S monitor would provide safety briefings to construction workers that would address site conditions, possible hazards, and safety measures provided in the SSHSP. In addition, the H&S monitor would be charged with operation of a 4-gas meter to determine methane, oxygen, volatile organic compounds, and hydrogen sulfide concentrations. In the case that the 4-gas meter indicates high levels of noxious gases, the H&S monitor would be responsible for alerting all construction site personnel and providing direction for appropriate actions. Thus, because an SSHSP would be implemented during construction activities, the potential for construction worker exposure to gases and hazards related to site conditions would be minimal.

Furthermore, the project involves closure of former landfills, subject to compliance with requirements established by CalRecycle and select parts of CCR Title 27 solid waste regulations and regulated by Sacramento County EMD. As noted previously, these



regulations are designed to ensure that construction-related and post-closure activities associated with the project site would not pose a threat to human health and the environment. Because long-term use of the site would be regulated under CCR Title 27, the potential for release of hazardous materials into the environment would be minimal.

In terms of existing hazardous gases on the project site associated with historical landfilling, estimates of current and future landfill generation from the NCLF were modeled in 2020. This evaluation indicates that the wastes in place have largely undergone the decomposition process and only residual volumes of landfill gas are currently being generated. The existing decomposition rate is very low, slowly declining and will continue to do so with time, which is normal at old landfill sites. In addition, the modeling concluded that landfill gas generation and migration potential is considered to be very low, but not zero. During final placement of the cover system at project site, it is possible that landfill gas migration may shift based on the adjustments to the surface contours. However, SMUD would continue to monitor landfill gas migration using existing landfill gas monitoring system, including during the post-remediation period to ensure methane levels at the property boundary are in compliance with state requirements for subsurface combustible gas migration control (Miller and Minshew, pers. comm., 2020).

In general, excavated materials are not expected to be hauled off site and would be buried within the landfill and place under the proposed cover. However, the contents of the former landfill remain unknown. In addition, while the construction and demolition debris layer of the landfill is known to be approximately 3 to 18 feet thick, the thickness throughout the site is not well known. Thus, the municipal layer could be encountered, particularly where excavation would be deeper along the drainage bench on the eastern slope of the NCLF property. As discussed above, municipal waste may contain household hazardous products, such as bleach, cleansers, asbestos, and other waste from domestic disposal that could be released into the environment. While the potential to encounter the municipal layer is considered to be low, this impact would be **potentially significant**. With implementation of the mitigation measures, potential exposure risks would not be significant.

Mitigation Measure 3.9-1: Manage accidental discovery of hazardous materials

In the event that contaminated soils or <u>unknown</u> potentially hazards items, <u>which were not identified in previous site investigations</u>, are discovered during earth moving activities, all ground-disturbing activities within 50 feet shall be halted until a qualified SMUD employee or SMUD representative can assess the conditions on the site. SMUD will notify the LEA (Sacramento County EMD), if appropriate, to determine if it is appropriate to rebury the potentially hazardous materials. <u>SMUD will also consult with other regulatory agencies</u> <u>such as the DTSC or RWQCB</u>, as necessary, to determine the appropriate <u>disposal method and location</u>. If it is determined that the hazardous material cannot be re-incorporated into the project site, it shall be hauled by a qualified hauler to an appropriate waste disposal facility.



Significance after Mitigation

Implementation of Mitigation Measure 3.9-1 would minimize impacts on accidental release into the environment because if a potentially hazardous material is encountered, it would be evaluated for reburial at the site or removal. This would ensure that any discovered hazardous materials would not be released into the environment or cause a substantial hazard to this public. Thus, this impact would be a reduced a *less-than-significant* level.

c) Emit hazardous emissions or handle hazardous or acutely hazardous materials, substances, or waste within one-quarter mile of an existing or proposed school?

Less than Significant. The nearest school to the project site is Courtyard Private School, which is located 0.26 mile from the North City substation and 0.08 mile from the haul route. As discussed above under a), compliance with existing laws and regulations regarding the transportation, use, and disposal of hazardous materials would protect the public health and the environment during construction of the project and use of the haul routes. Existing hazardous materials on the project site, such as contaminated soils and remnants from the former municipal landfill, may present a health risk to construction workers, as discussed above under b). However, this would occur at a distance greater than 0.25 mile from the school. Therefore, this impact would be *less than significant*, and no mitigation is required.

d) Be located on a site which is included on a list of hazardous materials sites compiled pursuant to Government Code §65962.5 and, as a result, would it create a significant hazard to the public or the environment?

No Impact. Government Code Section 65962.5 requires that DTSC compile and maintain a list of hazardous waste facilities subject to corrective action, land designated as hazardous waste property, and hazardous waste disposals on public land. The project alignment is not located on a site included on a list of hazardous material sites (SWRCB 2020; DTSC 2020). Thus, there would be *no impact*, and no mitigation is required.

e) For a project located within an airport land use plan or, where such a plan has not been adopted, within two miles of a public airport or public use airport, would the project result in a safety hazard or excessive noise for people residing or working in the project area?

No Impact. The project site is not located within an airport land use plan or within 2 miles of any public or public use airport. There would be *no impact*, and no mitigation is required.



f) Impair implementation of or physically interfere with an adopted emergency response plan or emergency evacuation plan?

No Impact. The project is not located in an area where it would impair implementation of, or physically interfere with, an adopted emergency response plan or emergency evacuation plan (City of Sacramento 2005). The project site is generally isolated from the surrounding residential and industrial community and adjacent Blue Diamond plant by the Western Pacific Railroad berms to the west and south. The American River, located north of the site, forms a barrier to evacuations. Development of the project would not interfere with the emergency evacuation routes identified for the downtown area in the City of Sacramento Emergency Operations Plan. These routes include the following streets: 15th (south), 16th (north), H (west), I (west), P (west), Q (east), Capitol (east), and Capitol Mall (west) (City of Sacramento 2005). Therefore, the project site would not be used as an evacuation route in the event of an emergency, and there would be *no impact* on an adopted emergency response plan or emergency evacuation plan. No mitigation is required.

g) Expose people or structures, either directly or indirectly, to a significant risk of loss, injury, or death involving wildland fires?

Less than Significant. The project site is located on land formerly used as a landfill that is sparsely vegetated. It is not located within any designated high fire hazard severity zones (CAL FIRE 2020). While the use of fuels and construction equipment could pose a risk to fire ignition, the potential to result in a wildland fire is low because of the location and condition of the project site. Therefore, the impact related to the exposure of people or structures to the risk of loss, injury, or death involving wildland fires would be *less than significant*, and no mitigation is required.



3.10 Hydrology and Water Quality

	ENVIRONMENTAL ISSUES	Potentially Significant Impact	Less Than Significant with Mitigation Incorporated	Less- Than- Significant Impact	No Impact
X. Hy	drology and Water Quality.				
Would t	he project:				
a)	Violate any water quality standards or waste discharge requirements or otherwise substantially degrade surface or groundwater quality?				
b)					
c)	Substantially alter the existing drainage pattern of the site or area, including through the alteration of the course of a stream or river or through the addition of impervious surfaces, in a manner which would:				
	Result in substantial on- or offsite erosion or siltation;			\boxtimes	
	 Substantially increase the rate or amount of surface runoff in a manner which would result in flooding on- or offsite; 				
	 Create or contribute runoff water which would exceed the capacity of existing or planned stormwater drainage systems or provide substantial additional sources of polluted runoff; or 				
	iv) Impede or redirect flood flows?			\boxtimes	
d)	In flood hazard, tsunami, or seiche zones, risk release of pollutants due to project inundation?			\boxtimes	
e)	Conflict with or obstruct implementation of a water quality control plan or sustainable groundwater management plan?				

3.10.1 Environmental Setting

Surface Water

The project site is located along the Lower American River and within the American River watershed, which encompasses approximately 1,900 square miles from the western slope of the Sierra Nevada to the City of Sacramento. The river is regulated by dams, canals, and pipelines for power generation, flood control, water supply, recreation, fisheries, and wildlife management. The project site is located approximately 150 feet south of the American River.



Water Quality

The City operates under a Phase I National Pollution Discharge Elimination System (NPDES) permit for stormwater municipal discharges to surface waters (NPDES No. CAS082597). The permit requires that the City impose water quality and watershed protection measures for all development projects. The intent of the waste discharge requirements in the permit is to attain water quality standards and protection of beneficial uses consistent with the Central Valley Regional Water Quality Control Board's Basin Plan. The NPDES permit prohibits discharges from causing violations of applicable water quality standards or result in conditions that create a nuisance or water quality impairment in receiving waters. A key component of the NPDES permit is the implementation of the Stormwater Quality Improvement Plan (SQIP), which consists of six Minimum Control elements 1) public education and outreach, 2) commercial/industrial control, 3) detection and elimination of illicit discharges, 4) construction stormwater control, 5) postconstruction stormwater control for new development and redevelopment 6) pollution prevention/good housekeeping for municipal operations). In addition, the City's Land Grading and Erosion Control Ordinance and Stormwater Management and Discharge Control Code provide additional regulation and guidance to prevent degradation of water guality.

Groundwater

The Sustainable Groundwater Management Act (SGMA) was adopted in September 2014 with implementation beginning January 1, 2015. Uncodified legislative findings of SGMA state that properly managed groundwater resources help protect communities, farms, and the environment against prolonged dry periods and climate change, thereby preserving water supplies for existing and potential beneficial uses. The project site overlays the Sacramento Valley–South American Subbasin. The California Department of Water Resources has designated this subbasin as a high-priority groundwater basin under the SGMA, requiring adoption of a groundwater sustainability plan or submittal of an alternative plan. In compliance with SGMA, the Sacramento Central Groundwater Authority has prepared a South American Subbasin Alternative Submittal (DWR 2020).

Groundwater is encountered beneath the project site in native materials consisting of sands with gravels and silts. There are six existing groundwater monitoring wells at the NCLF. Groundwater levels beneath the site are anticipated to fluctuate due to irrigation, large precipitation events, and seasonal flows in the American River, and typically range from 32 to 37 feet below ground surface in native materials consisting of sands with gravels and silts. Groundwater generally flows to the southwest across the project site at a relatively flat gradient of 0.002 foot/foot. Groundwater is not currently in contact with landfill materials (Brown and Caldwell 2015). Consistent with historic trends at the NCLF, the following regulatory exceedances are present (Hargis + Associates 2020):

 Arsenic was detected above the California Maximum Contaminant Limit (MCL)/ California Environmental Screening Level (ESL) in five wells.



- Cadmium was detected above the ESL in two wells.
- Chromium was detected about the MCL/ESL in one well.
- Cobalt was detected above the MCL in one well and above the ESL in three wells.
- Copper was detected above the ESL in four wells.
- Lead was detected above the MCL in one well and above the ESL in two wells.
- Nickel was detected above the ESL in three wells and above the MCL in one well.
- Vanadium was detected above the ESL in one well.
- Zinc was detected above the ESL in one well.

Flooding

The project site is within an area with reduced flood risk due to levee (Zone X) as identified on the Federal Emergency Management Agency (FEMA) flood maps (FEMA 2015).

3.10.2 Discussion

a) Violate any water quality standards or waste discharge requirements or otherwise substantially degrade surface or groundwater quality?

Less than Significant. As noted above in Section 3.10.1, "Environmental Setting," the level of some contaminants in groundwater underlying the project site exceeds the MCL and ECL. However, groundwater would not be encountered during construction-related activities; thus, project implementation would not degrade groundwater quality.

On-site drainage would be redirected toward the proposed drainage ditch and infiltration pond and would not come in contact with any waters of the state or United States. All imported soils would be sampled, and before it was distributed on the site, sampling results would be reviewed and approved by the CalRecycle and Sacramento County Environmental Management Department. No contaminated soils would be used as part of the soil cover, upon which stormwater would flow. In addition, as described in Section 2.4.4.1, "Water Pollution Control Plan," a WPCP would be implemented during construction to prevent sediment from leaving the project site. The WPCP would identify best management practices that address excavation areas, stockpile areas, street entrances and exits, construction vehicle maintenance areas, water tanks, dust suppression activities, and postconstruction site stabilization.

Therefore, the project would not affect surface water or groundwater quality, and this impact would be *less than significant*, and no mitigation is required.



b) Substantially decrease groundwater supplies or interfere substantially with groundwater recharge such that the project may impede sustainable groundwater management of the basin?

Less than Significant. The project would include closure of the NCLF property and construction of drainage facilities that would route runoff to an infiltration pond. Excavation activities would be limited to 11.5 feet below ground level within the NCLF property and 7 feet within Lot 31. Because groundwater sits at 32 to 37 feet below ground surface within the site, it would not be encountered during project activities. The stormwater infiltration through the pond would recharge groundwater supplies. Because soil used in the final cap of the landfill would be tested to prevent placement of contaminated soil onto the project site, polluted runoff or percolated water would not be expected.

The project would not use the site's groundwater resources to meet construction or operational water demands. Water for construction would be provided to the site by the City of Sacramento from existing water facilities. No water would be required for operation of the project. As a result, project implementation would not substantially decrease groundwater supplies or interfere with groundwater recharge. As a result, this impact would be *less than significant*, and no mitigation is required.

- c) Substantially alter the existing drainage pattern of the site or area, including through the alteration of the course of a stream or river or through the addition of impervious surfaces, in a manner which would:
- i) Result in substantial on- or offsite erosion or siltation;
- ii) Substantially increase the rate or amount of surface runoff in a manner which would result in flooding on- or offsite;
- iii) Create or contribute runoff water which would exceed the capacity of existing or planned stormwater drainage systems or provide substantial additional sources of polluted runoff; or
- iv) Impede or redirect flood flows?

Less than Significant. The project site would be graded so that runoff would drain in a generally west/east direction, as depicted in Figure 2-2. Easterly flowing runoff would be collected by the Western Pacific Railroad's surface water collection system, which has excess drainage capacity. Surface water runoff to the west would be minimized to the extent feasible. Grading along the project site edges would match that of the adjacent properties and would be performed such that no runoff would reach the American River or otherwise come into contact with waters of the state.

Thus, while the project would alter the existing drainage pattern, it would not result in substantial on- or off-site erosion or siltation, result in flooding off-site, exceed the capacity of existing or planned stormwater drainage systems, or impede or redirect



flood flows. In addition, the project site is located within an area with reduced flood risk due to levee (Zone X) as identified on FEMA flood maps (FEMA 2015), and would therefore not be subject to flood hazard. This impact would be *less than significant*, and no mitigation is required.

d) In flood hazard, tsunami, or seiche zones, risk release of pollutants due to project inundation?

Less than Significant. The project site is at an inland location that is outside of any ocean-related tsunami zones. The site is separated from the American River by flood control levees, thus limiting risks of flood or seiche. Thus, the project would not be at risk of flood, seiche, tsunamis, or the release of pollutants from inundation, and the impact would be *less than significant*, and no mitigation is required.

e) Conflict with or obstruct implementation of a water quality control plan or sustainable groundwater management plan?

Less than Significant. As discussed under (a), above, the project includes implementation of a WPCP and other features that would substantially reduce the pollution of runoff on the project site. Stormwater that drains to the infiltration pond would recharge groundwater supplies. Therefore, the project would not adversely affect surface water or groundwater quality or groundwater recharge. Thus, the project would not obstruct implementation of a water quality control plan or sustainable groundwater management plan. This impact would be *less than significant*, and no mitigation is required.



3.11 Land Use and Planning

	ENVIRONMENTAL ISSUES	Potentially Significant Impact	Less Than Significant with Mitigation Incorporated	Less-Than- Significant Impact	No Impact
XI. La	nd Use and Planning.				
Would t	the project:				
a)	Physically divide an established community?				\boxtimes
b)	Cause a significant environmental impact due to a conflict with any land use plan, policy, or regulation adopted for the purpose of avoiding or mitigating an environmental effect?				

3.11.1 Environmental Setting

The project site and surrounding areas, excluding the American River, are relatively flat and open, are zoned by Sacramento County as M-2-SPD-Heavy Industrial/American River Parkway Corridor/Special Planning District-East and are identified as Public and Employment Center (Low Rise) as part of the Central City Community Plan. Surrounding land uses consist primarily of industrial or residential uses.

3.11.2 Discussion

a) Physically divide an established community?

No Impact. There is no housing on the project site, and the project would have no potential to physically divide an established community. The project site would continue to be vacant land with implementation of the project. Therefore, implementation of the project would not physically divide an established community. There would be **no impact**, and no mitigation is required.

b) Cause a significant environmental impact due to a conflict with any land use plan, policy, or regulation adopted for the purpose of avoiding or mitigating an environmental effect?

No Impact. Project construction would occur within an area zoned by Sacramento County as M-2-SPD-Heavy Industrial/American River Parkway Corridor/Special Planning District-East and identified as Public and Employment Center (Low Rise) as part of the Central City Community Plan. The project would include remediation of the NCLF property and development of an infiltration pond on the City of Sacramento Lot 31 property. Both sites are currently vacant and would remain as such with implementation of the project. Thus, the project would not result in any land use changes and would not conflict with any adopted plans, policies, or regulations adopted for avoiding or mitigating an environmental effect. Therefore, this impact would be **no impact**, and no mitigation is required.



3.12 Mineral Resources

	ENVIRONMENTAL ISSUES	Potentially Significant Impact	Less Than Significant with Mitigation Incorporated	Less- Than- Significant Impact	No Impact
XII. Mir	neral Resources.				
Would t	he project:				
a)	Result in the loss of availability of a known mineral resource that would be of value to the region and the residents of the state?				\boxtimes
b)	Result in the loss of availability of a locally important mineral resource recovery site delineated on a local general plan, specific plan, or other land use plan?				

3.12.1 Environmental Setting

Existing mineral extraction activities in and around Sacramento include fine (sand) and coarse (gravel) construction aggregates, as well as clay. Construction aggregates come from two different sources: hardbed rock sources and river channel (alluvial) sources. Generally, sand, gravel, and clay are used as fill and for construction of highways and roads, streets, urban and suburban developments, canals, aqueducts, and pond linings.

Under the State Mining and Reclamation Act, areas containing economically significant mineral deposits are classified and mapped. The project site is not classified as an area that is likely to contain substantial mineral deposits (Dupras 1988; Sacramento County 2010).

3.12.2 Discussion

- a) Result in the loss of availability of a known mineral resource that would be of value to the region and the residents of the state?
- b) Result in the loss of availability of a locally important mineral resource recovery site delineated on a local general plan, specific plan, or other land use plan?

No Impact. The project site is heavily disturbed and has historically been used as a solid waste disposal site and a substation. The site is not classified as an area containing known mineral deposits, so implementing the project would not be expected to result in the loss of known mineral resources that would be of value to the region or residents of the state (Dupras 1988; Sacramento County 2010). Therefore, the loss of a known mineral resources a result of project implementation. *No impact* would occur, and no mitigation is required.



3.13 Noise

	ENVIRONMENTAL ISSUES	Potentially Significant Impact	Less Than Significant with Mitigation Incorporated	Less-Than- Significant Impact	No Impact
XIII. No	ise.				
Would t	the project result in:				
a)	Generation of a substantial temporary or permanent increase in ambient noise levels in the vicinity of the project in excess of standards established in the local general plan or noise ordinance, or in other applicable local, state, or federal standards?				
b)	Generation of excessive groundborne vibration or groundborne noise levels?			\boxtimes	
c)	For a project located within the vicinity of a private airstrip or an airport land use plan or, where such a plan has not been adopted, within two miles of a public airport or public use airport, would the project expose people residing or working in the project area to excessive noise levels?				

3.13.1 Environmental Setting

Acoustic Fundamentals

Acoustics is the scientific study that evaluates the perception, propagation, absorption, and reflection of sound waves. Sound is a mechanical form of radiant energy transmitted by a pressure wave through a solid, liquid, or gaseous medium. Sound that is loud, disagreeable, unexpected, or unwanted is generally defined as noise. Exposure to noise may result in physical damage to the auditory system, which may lead to gradual or traumatic hearing loss. Gradual hearing loss is caused by sustained exposure to moderately high noise levels over a period of time; traumatic hearing loss is caused by sudden exposure to extremely high noise levels over a short period. Non-auditory behavioral effects of noise on humans are primarily subjective effects, such as annoyance, nuisance, and dissatisfaction, which lead to interference with activities such as communication, sleep, and learning.

Noise is typically expressed in decibels (dB), which is a common measurement of sound energy. A decibel is logarithmic; it does not follow normal algebraic methods and cannot be directly summed. For example, a 65-dB source of sound, such as a truck, when joined by another 65-dB source results in a sound amplitude of 68 dB, not 130 dB (i.e., doubling the source strength increases the sound pressure by 3 dB). A sound level increase of 10 dB corresponds to 10 times the acoustical energy, and an increase of 20 dB equates to a 100-fold increase in acoustical energy. The human ear is not equally sensitive to loudness at all frequencies in the audible spectrum. To better relate overall



sound levels and loudness to human perception, frequency-dependent weighting networks were developed, identified as A through E. There is a strong correlation between the way humans perceive sound and A-weighted sound levels. For this reason, the A-weighted sound levels are used to predict community response to noise from the environment, including noise from transportation and stationary sources, and are expressed as A-weighted decibels. All sound levels discussed in this section are Aweighted decibels unless otherwise noted.

The intensity of environment noise fluctuates over time, and several different descriptors of time-average noise levels are used. The noise descriptors used in this chapter include:

- Equivalent Noise Level (L_{eq}): The equivalent steady-state noise level in a stated period of time that would contain the same acoustic energy as the time-varying noise level during the same period (i.e., average noise level)
- Maximum Noise Level (L_{max}): The highest instantaneous noise level during a specific time period.

Noise Generation and Attenuation

Noise can be generated by many sources, including mobile sources such as automobiles, trucks, and airplanes and stationary sources such as activity at construction sites, machinery, and commercial and industrial operations. As sound travels through the atmosphere from the source to the receiver, noise levels attenuate (i.e., decrease) depending on a variety of factors. Atmospheric conditions such as wind speed, wind direction, turbulence, temperature gradients, and humidity alter the propagation of noise and affect levels at a receiver. The presence of a barrier (e.g., topographic feature, intervening building, and dense vegetation) between the source and the receptor can provide substantial attenuation of noise levels at the receiver. Natural (e.g., berms, hills, and dense vegetation) and human-made features (e.g., buildings and walls) may function as noise barriers. To provide some context to noise levels described throughout this section, common sources of environmental noise and associated noise levels are presented in Table 3.13-1.



Table 3.13-1 Typical Noise Levels

Common Outdoor Activities	Noise Level (dB)	Common Indoor Activities
	110	Rock band
Jet flyover at 1,000 feet	100	
Gas lawnmower at 3 feet	90	
Diesel truck moving at 50 mph at 50 feet	80	Food blender at 3 feet, Garbage disposal at 3 feet
Noisy urban area, Gas lawnmower at 100 feet	70	Vacuum cleaner at 10 feet, Normal speech at 3 feet
Commercial area, Heavy traffic at 300 feet	60	
Quiet urban daytime	50	Large business office, Dishwasher in next room
Quiet urban nighttime	40	Theater, Large conference room (background)
Quiet suburban nighttime	30	Library, Bedroom at night, Concert hall (background)
Quiet rural nighttime	20	Broadcast/Recording Studio
	10	
Threshold of Human Hearing	0	Threshold of Human Hearing

Notes: dB = A-weighted decibels; mph = miles per hour Source: Caltrans 2013

Ground Vibration

Vibration is the periodic oscillation of a medium or object with respect to a given reference point. Sources of vibration include natural phenomena (e.g., earthquakes, volcanic eruptions, sea waves, landslides) and those introduced by human activity (e.g., explosions, machinery, traffic, trains, construction equipment). Vibration sources may be continuous, (e.g., operating factory machinery) or transient in nature (e.g., trains, buses, other vehicles).

Noise Regulations

<u>Federal</u>

To address the human response to ground vibration, the Federal Transit Authority (FTA) has guidelines for maximum-acceptable vibration impact criteria for different types of land uses. These guidelines are presented in Table 3.13-2.



Land Line Category	Ground-Borne Vibration Impact Leve (VdB re 1 microinch/second)				
Land Use Category	Frequent Events ¹	Occasional Events ²	Infrequent Events ³		
Category 1: Buildings where vibration would interfere with interior operations	65 ⁴	65 ⁴	65 ⁴		
Category 2: Residences and buildings where people normally sleep	72	75	80		
<i>Category 3:</i> Institutional land uses with primarily daytime uses	75	78	83		

Table 3.13-2 Ground-Borne Vibration Impact Criteria for General Assessment

Notes: VdB re 1 microinch/second = vibration decibels referenced to 1 microinch/second and based on the root mean square velocity amplitude.

¹ "Frequent Events" is defined as more than 70 vibration events of the same source per day.

² "Occasional Events" is defined as between 30 and 70 vibration events of the same source per day.

³ "Infrequent Events" is defined as fewer than 30 vibration events of the same source per day.

⁴ This criterion is based on levels that are acceptable for most moderately sensitive equipment such as optical microscopes. Vibration-sensitive manufacturing or research would require detailed evaluation to define acceptable vibration levels.

Source: FTA 2018

<u>State</u>

In 2013, the California Department of Transportation (Caltrans) published the Transportation and Construction Vibration Manual (Caltrans 2013). The manual provides general guidance on vibration issues associated with construction and operation of projects in relation to human perception and structural damage. Table 3.13-3 presents recommendations for levels of vibration that could result in damage to structures exposed to continuous vibration.

PPV (in/sec)	Effect on Buildings
0.4–0.6	Architectural damage and possible minor structural damage
0.2	Risk of architectural damage to normal dwelling houses
0.1	Virtually no risk of architectural damage to normal buildings
0.08	Recommended upper limit of vibration to which ruins and ancient monuments should be subjected
0.006-0.019	Vibration unlikely to cause damage of any type

Notes: in/sec = inches per second; PPV = peak particle velocity.

Source: Caltrans 2013



<u>Local</u>

Although SMUD is not subject to the goals and policies of the City of Sacramento, the City's 2035 General Plan Environmental Constraints Element contains noise policies and standards (e.g., exterior and interior noise-level performance standards for new projects affected by or including non-transportation noise sources, and maximum allowable noise exposure levels for transportation noise sources) and the City Noise Ordinance contains noise limits for sensitive receptors that are considered relevant to the evaluation of potential noise impacts as a result of the project. Applicable noise standards used in this analysis are summarized below.

8.68.060 Exterior Noise Standards

- A. The following noise standards, unless otherwise specifically indicated in this article, shall apply to all agricultural and residential properties.
 - 1. From seven a.m. to ten p.m. the exterior noise standard shall be fifty-five (55) dBA.
 - 2. From ten p.m. to seven a.m. the exterior noise standard shall be fifty (50) dBA.
- B. It is unlawful for any person at any location to create any noise which causes the noise levels when measured on agricultural or residential property to exceed for the duration of time set forth following, the specified exterior noise standards [Table 3.13-4] in any one hour by:

Cumulative Duration of the Intrusive Sound	Allowance Decibels
Cumulative period of 30 minutes per hour	0
Cumulative period of 15 minutes per hour	+5
Cumulative period of 5 minutes per hour	+10
Cumulative period of 1 minute per hour	+15
Level not to be exceeded for any time per hour	+20

- C. Each of the noise limits specified in subsection B. of this section shall be reduced by 5 dBA for impulsive or simple tone noises, or for noises consisting of speech or music.
- D. If the ambient noise level exceeds that permitted by any of the first four noise limit categories specified in subsection B of this section, the allowable noise limit shall be increased in 5 dBA increments in each category to encompass the ambient noise level. If the ambient noise level exceeds the fifth noise level category, the maximum ambient noise level shall be the noise limit for that category.



8.68.080 Exemptions

The following activities shall be exempted from the provisions of this chapter:

D. Noise sources due to the erection (including excavation), demolition, alteration or repair of any building or structure between the hours of seven a.m. and six p.m., on Monday, Tuesday, Wednesday, Thursday, Friday and Saturday, and between nine a.m. and six p.m. on Sunday; provided, however, that the operation of an internal combustion engine shall not be exempt pursuant to this subsection if such engine is not equipped with suitable exhaust and intake silencers which are in good working order. The director of building inspections may permit work to be done during the hours not exempt by this subsection in the case of urgent necessity and in the interest of public health and welfare for a period not to exceed three days. Application for this exemption may be made in conjunction with the application for the work permit or during progress of the work.

Existing Sensitive Receptors

The project site is in a primarily undeveloped area bounded by Western Pacific Railroad track to the west, the American River and levee to the north, and undeveloped parcels to the south and southeast. Existing noise sources include trains traveling along the Western Pacific Railroad track and boating activity along the American River.

Noise-sensitive land uses are generally considered to include those uses where noise exposure could result in health-related risks to individuals, as well as places where quiet is an essential element of their intended purpose. Residential dwellings are of primary concern because of the potential for increased and prolonged exposure of individuals to both interior and exterior noise levels, and because of the potential for nighttime noise to result in sleep disruption. The nearest noise-sensitive land uses to the project site are the single-family residences located approximately 780 feet to the west from the center edge of the project site.

3.13.2 Discussion

a) Generation of a substantial temporary or permanent increase in ambient noise levels in the vicinity of the project in excess of standards established in the local general plan or noise ordinance, or in other applicable local, state, or federal standards?

Less than Significant. The project would result in temporary increases in noise levels during construction as a result of heavy equipment movement and materials hauling, but no permanent increases in ambient noise levels would occur during post-remediation monitoring and maintenance.

Construction-related noise would result from the use of heavy-duty equipment for excavation, demolition, material hauling, and water trucks for dust suppression.



Construction noise would be short-term and temporary, and operation of heavy-duty construction equipment would be intermittent throughout the day during construction.

Based on the types of activities that would occur (e.g., excavation, fill, on--site material hauling), typical equipment such as dozers, excavators, compactors, work trucks, and haul trucks would be required. Reference noise levels for these equipment types are shown in Table 3.13-5.

	• •
Equipment Type	Typical Noise Level (dBA) at 50 Feet
Compactor	83
Excavator	81
Dozer	82
Dump truck	76
Concrete/Rock Crusher	82-87

Notes: reference noise levels based on actual measured levels.

Source: FTA 2018; City of San Marcos 2011.

It was conservatively assumed that the loudest four pieces of equipment—a compactor, a dozer, a concrete/rock crusher, and an excavator—would be operating simultaneously in close proximity to each other, combining to generate a modeled maximum noise level from construction activity. Note that pieces of construction equipment move around a construction site and generally are not close to each other for safety reasons; thus, noise levels would fluctuate throughout the day, depending on the actual activity taking place and equipment used at any one location on the site.

Assuming simultaneous operation of a dozer, a compactor, a concrete/rock crusher, and an excavator and accounting for typical use factors of individual pieces of equipment and activity types along with typical attenuation rates, on-site construction-related activities could result in hourly average noise levels of approximately 83 Leq and 89 dBA Lmax at 50 feet. As described above, the nearest sensitive land uses are residences located approximately 780 feet to the west of the project site. At this distance, noise from the use of heavy-duty equipment would attenuate, from distance alone, to 57 dBA Leq and 63 dBA Lmax.

Within the City of Sacramento, the City's Municipal Code Section 8.28.060 exempts certain activities, including construction, from the City's noise standards as long as the activities are limited to the hours of 7 a.m. to 6 p.m. on Monday through Saturday and 9 a.m. to 6 p.m. on Sunday. This exemption provides that construction equipment must include appropriately maintained exhaust and intake silencers. However, the City does not specify limits in terms of maximum noise levels that may occur during the allowable construction hours.

As described in the project description, construction activities would occur during the daytime hours when construction noise is exempt. Thus, implementing the project would



not generate a substantial temporary increase in ambient noise levels in excess of allowable standards in the vicinity of the project. The impact would be *less than significant*, and no mitigation is required.

b) Generation of excessive groundborne vibration or groundborne noise levels?

Less than Significant. Construction would result in varying degrees of temporary ground vibration and noise levels from the intermittent operation of various types of construction equipment and activities. Equipment that would be used for excavation would include dozers, excavators, haul trucks, and compactors. Of these, a large dozer would generate the highest ground vibration levels on the project site. In addition, up to 50 truck trips could occur per day to haul fill material to the site, generating vibration at receptors located near haul routes. Thus, this analysis focuses on vibration levels from the use of a dozer and haul trucks on haul routes. See Figure 2-3 for the location of haul routes.

Large dozers generate vibration levels that could result in 0.089 inch per second (in/sec) peak particle velocity (PPV) and 87 vibration decibels (VdB) at 25 feet of operational construction equipment, and loaded haul trucks can generate vibration levels of 0.076 in/sec PPV and 86 VdB at 25 feet (FTA 2006). Caltrans recommends a level of 0.2 in/sec PPV with respect to structural damage, and FTA recommends a maximum acceptable level of 75 VdB with respect to human response for residential uses (i.e., annoyance) for events that occur from 30 to 70 times per day. FTA guidance for maximum acceptable VdB levels is primarily concerned with sleep disturbance in residential areas, which can be avoided by keeping exposures at or below 75 VdB during typical sleeping hours.

Construction on the project site would be located approximately 780 feet from any sensitive land use and approximately 420 feet from the nearest structure, located west of the project site. Thus, on-site construction activities would occur beyond 50 feet from any existing structure or sensitive land use and therefore would not result in any potential for structural damage or annoyance. Truck hauling activity could result in 50 truck trips per day during the most intense period of construction. After haul trucks exit the freeway, they would use 28th Street, 29th Street, and 30th Street to access the site. Residences are located as close as 30 feet from the edge of these roadways. At 30 feet from a loaded and moving truck, vibration levels would reach 83.6 VdB and 0.068 in/sec PPV, not exceeding the recommended levels where structural damage could occur. However, vibration levels would exceed the recommended level for human annoyance (75 VdB). Nonetheless, as described above, construction activities would occur during the daytime hours when people are generally awake and less sensitive to noise levels. In addition, traffic volumes on these roads would also be higher during these times; therefore, an increase in haul trips associated with temporary construction activities would not result in new or substantially different vibration sources than already exist. Because project construction activities would not occur during typical sleep hours (i.e., construction would occur only between 7 a.m. and 6 p.m. on Monday through Friday



and between 9 a.m. and 6 p.m. on Sunday), the project would not result in the exposure of existing off-site receptors to excessive ground vibration levels. This impact would be *less than significant*, and no mitigation is required.

c) For a project located within the vicinity of a private airstrip or an airport land use plan or, where such a plan has not been adopted, within two miles of a public airport or public use airport, would the project expose people residing or working in the project area to excessive noise levels?

No Impact. There are no private airstrips or airports within 2 miles of the project site. The nearest airport is the Sacramento Executive Airport, located approximately 5.5 miles south of the project site. In addition, the project would be limited to short-term temporary construction work associated with landfill closure; thus, no new land uses where people would work or reside would be constructed. There would be *no impact*, and no mitigation is required.



3.14 Population and Housing

	ENVIRONMENTAL ISSUES	Potentially Significant Impact	Less Than Significant with Mitigation Incorporated	Less-Than- Significant Impact	No Impact
XIV.Po	pulation and Housing.				
Would t	he project:				
a)	Induce substantial unplanned population growth in an area, either directly (for example, by proposing new homes and businesses) or indirectly (for example, through extension of roads or other infrastructure)?				
b)	Displace substantial numbers of existing people or housing, necessitating the construction of replacement housing elsewhere?				\boxtimes

3.14.1 Environmental Setting

The project site is located on the northern edge of Sacramento's Boulevard Park neighborhood. The surrounding land uses are characterized by existing and former industrial uses with a mix of commercial/residential/park uses located further to the south and across the American River Parkway to the north.

3.14.2 Discussion

a) Induce substantial unplanned population growth in an area, either directly (for example, by proposing new homes and businesses) or indirectly (for example, through extension of roads or other infrastructure)?

No Impact. The project involves installation of a soil cover and construction of drainage improvements within the project site. Upon completion of construction, no new permanent jobs or residents would be located at the project site. Therefore, the project would not result in unplanned population growth, either directly or indirectly. *No impact* would occur, and no mitigation is required.

b) Displace substantial numbers of existing people or housing, necessitating the construction of replacement housing elsewhere?

No Impact. No persons or homes would be displaced as a result of project construction or operation. Therefore, the project would have *no impact*, and no mitigation is required.



3.15 Public Services

	ENVIRONMENTAL ISSUES	Potentially Significant Impact	Less Than Significant with Mitigation Incorporated	Less-Than- Significant Impact	No Impact
XV. Pu	blic Services.				
Would	the project:				
a)	Result in substantial adverse physical impacts associated with the provision of new or physically altered governmental facilities, or the need for new or physically altered governmental facilities, the construction of which could cause significant environmental impacts, in order to maintain acceptable service ratios, response times, or other performance objectives for any of the public services:				
	Fire protection?				\bowtie
	Police protection?				\boxtimes
	Schools?				\boxtimes
	Parks?				\boxtimes
	Other public facilities?				\boxtimes

3.15.1 Environmental Setting

The project site and haul route are located north of the New Era Park, Boulevard Park, and Marshall School neighborhood in the City of Sacramento in Sacramento County. The project site is bounded by Western Pacific Railroad tracks and right-of-way to the west, the American River and levee to the north, undeveloped parcels owned by Blue Diamond Growers and the City of Sacramento to the east, and SMUD-owned property to the south and southeast. The Boulevard Park neighborhood of Sacramento is located south of the project site.

Fire Protection Services

The Sacramento Fire Department provides fire protection services to the project site, as well as the entire city. The project site is within the response zone of Fire Station #2 and Fire Station #14 (SFD 2019). Fire Station #2 is located at 1229 I Street, approximately 1 mile southwest of the project site, and Fire Station #14 is located at 1341 North C Street, approximately 0.5 mile west of the site.

Police Protection Services

The Sacramento Police Department is principally responsible for providing police protection services in the City of Sacramento, including the project site.



The project site is located within the patrol area of the Central Command and beat 3B (SPD 2016:8). The Central Command is based at the Richards Police Facility, located at 300 Richards Boulevard, approximately 1.5 miles west of the project site.

Schools

The project site is located within the Sacramento Unified School District. The closest school to the project site is the Courtyard Private School, located approximately 0.26 mile from the project site at 205 24th Street. The nearest public school is the Phoebe A. Hearst Elementary School, located at 1410 60th Street, approximately 3.2 miles southeast of the site.

Parks and Other Public Facilities

The park nearest to the project site is Ulysses S. Grant Park, a 2.37-acre neighborhood park located at 205 21st Street, approximately 0.3 mile from the site. The next closest park is Leland Stanford Park, a 2.74-acre park located at 205 27th Street, approximately 0.5 mile southeast of the project site. Sutter Landing Regional Park, approximately 166.83 acres in size, is located approximately 0.5 mile to the east of the project site and is the largest park in the area.

3.15.2 Discussion

a) Result in substantial adverse physical impacts associated with the provision of new or physically altered governmental facilities, or the need for new or physically altered governmental facilities, the construction of which could cause significant environmental impacts, in order to maintain acceptable service ratios, response times, or other performance objectives for any of the public services:

Fire protection?

No Impact. Implementation of the project would not increase demand for Sacramento Fire Department fire protection services, because the project would not generate new residents, which is the driving factor for fire protection services, nor would it result in the operation of additional structures on the project site that could generate calls for service. Because the project would not increase demand for fire protection services, no construction of new or expansion of existing fire service facilities would be required. Therefore, there would be **no impact**, and no mitigation is required.

Police protection?

No Impact. Implementation of the project would not increase demand for Sacramento Police Department police protection services, because the project would not generate new residents, which is the driving factor for police protection services, nor would it result in the operation of additional structures on the project site that could generate calls for service. Because the project would not increase demand for police protection



services, no construction of new or expansion of existing police service facilities would be required. Therefore, there would be *no impact*, and no mitigation is required.

Schools?

No Impact. The project would not provide any new housing, so it would not generate new students in the community or result in an increase in employment opportunities that could indirectly contribute new students to the local school district. Therefore, there would be *no impact*, and no mitigation is required.

Parks?

No Impact. The project would not provide any new structures that could result in additional residents or employees or necessitate new or expanded park facilities. Therefore, there would be *no impact*, and no mitigation is required.

Other public facilities?

No Impact. No other public facilities in the project area could be affected by implementation of the project. Therefore, there would be *no impact*, and no mitigation is required.



3.16 Recreation

	ENVIRONMENTAL ISSUES	Potentially Significant Impact	Less Than Significant with Mitigation Incorporated	Less-Than- Significant Impact	No Impact
XVI.Re	creation.				
Would	the project:				
a)	Increase the use of existing neighborhood and regional parks or other recreational facilities such that substantial physical deterioration of the facility would occur or be accelerated?				
b)	Include recreational facilities or require the construction or expansion of recreational facilities that might have an adverse physical effect on the environment?				

3.16.1 Environmental Setting

The project site and haul route are located north of the New Era Park, Boulevard Park, and Marshall School neighborhoods in the City of Sacramento in Sacramento County. The park nearest to the project site is Ulysses S. Grant Park, a 2.37-acre neighborhood park located at 205 21st Street, approximately 0.3 mile from the site. The next closest park is Leland Stanford Park, a 2.74-acre park located at 205 27th Street, approximately 0.5 mile southeast of the project site. Sutter Landing Regional Park is an approximately 166.83-acre park and is the largest park in the area with the most amenities. It is located at 20 28th Street, approximately 0.5 mile east and southeast of the project site.

3.16.2 Discussion

a) Increase the use of existing neighborhood and regional parks or other recreational facilities such that substantial physical deterioration of the facility would occur or be accelerated?

No Impact. The project does not include any new development that could increase the use of existing parks or recreational facilities. Therefore, there would be **no impact**, and no mitigation is required.

b) Include recreational facilities or require the construction or expansion of recreational facilities that might have an adverse physical effect on the environment?

No Impact. The project does not include any new development that could necessitate new or expanded recreational facilities. Therefore, there would be *no impact*, and no mitigation is required.



3.17 Transportation

	ENVIRONMENTAL ISSUES	Potentially Significant Impact	Less Than Significant with Mitigation Incorporated	Less-Than- Significant Impact	No Impact
XVII.	Transportation.				
Would t	he project:				
a)	Conflict with a program, plan, ordinance or policy addressing the circulation system, including transit, roadway, bicycle, and pedestrian facilities?			\boxtimes	
b)	Conflict or be inconsistent with CEQA Guidelines Section 15064.3, subdivision (b)?			\bowtie	
c)	Substantially increase hazards due to a geometric design feature (e.g., sharp curves or dangerous intersections) or incompatible uses (e.g., farm equipment)?				\boxtimes
d)	Result in inadequate emergency access?				\boxtimes

3.17.1 Environmental Setting

- 3.17.2 Regional access to the project site is available from Business 80, via Exit 7B (E Street). The majority of local roadways within Downtown Sacramento in the vicinity of the project site are paved two-way streets, with one lane of travel in each direction. Primary access to the project site is limited to gravel roadways that connect the project site to 28th Street near Sutter's Landing Regional Park, and secondary access for the project site would be from C and 20th Streets. Discussion
- a) Conflict with a program, plan, ordinance or policy addressing the circulation system, including transit, roadway, bicycle, and pedestrian facilities?

Less than Significant. Construction equipment and the materials staging area would be located adjacent to the project site on SMUD Station E property, located immediately south of the NCLF site. During construction, primary access to the site would be maintained, with the primary access for construction equipment, deliveries, and workers from 28th Street, near Sutter's Landing Regional Park and secondary access would be from C and 20th Streets. Trucks and construction equipment would enter and exit the project site along existing gravel roadways, as shown in Figure 2-3. The project is located in an area that is not associated with a circulation system that is available for use by the general public. The project would not affect transit, roadway, bicycle, or pedestrian programs, plans, ordinances, or policies. This impact would be *less than significant*, and no mitigation is required.



b) Conflict or be inconsistent with CEQA Guidelines Section 15064.3(b), which pertains to vehicle miles travelled?

Less than Significant. Temporary construction activities would result in slight increases in vehicle trips associated with worker commutes and materials (i.e., soil) delivery (a maximum of 50 truck trips per day are expected, see Section 3.13, "Noise"). However, these additional trips would occur only during the construction period. During operation, no new vehicle trips would be generated, because the project involves closure of a former landfill and development of drainage facilities. Because the project would not change the amount of development projected for the area, would be consistent with the population growth and vehicle miles traveled projections in regional and local plans, and would result in only a slight increase in vehicle miles traveled during construction, this impact would be *less than significant*, and no mitigation is required.

c) Substantially increase hazards due to a geometric design feature (e.g., sharp curves or dangerous intersections) or incompatible uses (e.g., farm equipment)?

No Impact. The project does not involve any changes in road geometry or new uses. There would be *no impact*, and no mitigation is required.

d) Result in inadequate emergency access?

No Impact. The project involves the installation of a soil cover and construction of drainage improvements within the project site. It is not located in an area where public access is available and would not be used as an emergency evacuation route. There would be *no impact*, and no mitigation is required.



3.18 Tribal Cultural Resources

	ENVIRONMENTAL ISSUES	Potentially Significant Impact	Less Than Significant with Mitigation Incorporated	Less- Than- Significant Impact	No Impact
XVIII.	Tribal Cultural Resources.				
consult	California Native American Tribe requested ation in accordance with Public Resources ection 21080.3.1(b)?		Yes	□ N	0
Public I defined	the project cause a substantial adverse change in t Resources Code Section 21074 as either a site, fea in terms of the size and scope of the landscape, s American tribe, and that is:	ature, place, cu	ultural landscape	that is geogra	phically
a)	Listed or eligible for listing in the California Register of Historical Resources, or in a local register of historical resources as defined in Public Resources Code Section 5020.1(k)?				
b)	A resource determined by the lead agency, in		\boxtimes		

3.18.1 Environmental Setting

Under PRC section 21080.3.1 and 21082.3, SMUD must consult with tribes traditionally and culturally affiliated with the project area that have requested formal notification and responded with a request for consultation. The parties must consult in good faith. Consultation is deemed concluded when the parties agree to measures to mitigate or avoid a significant effect on a tribal cultural resource when one is present or when a party concludes that mutual agreement cannot be reached. Mitigation measures agreed on during the consultation process must be recommended for inclusion in the environmental document.

Tribal Consultation

On August 24th and 26th, 2020, SMUD sent notification letters that the project was being addressed under CEQA, as required by PRC 21080.3.1, to the four Native American tribes that had previously requested such notifications, Wilton Rancheria, United Auburn Indian Community (UAIC), Shingle Springs Band of Miwok Indians, and Ione Band of Miwok Indians. Shingle Springs and UAIC responded requesting consultation. While the specific details of consultation are confidential pursuant to California law, consultation resulted in the conclusion that there are no known resources on the project site considered to be tribal cultural resources as defined in



PRC Section 21074; however, the area is sensitive for tribal cultural resources and mitigation measures were requested.

The cultural resources study (ICF 2020) prepared for the project included a request for a Native American Heritage Commission (NAHC) Sacred Lands File search. The NAHC search indicated that the Sacred Lands File was positive for the presence of Native American resources within the project site.

3.18.2 Discussion

Would the project cause a substantial adverse change in the significance of a tribal cultural resource, defined in Public Resources Code Section 21074 as either a site, feature, place, cultural landscape that is geographically defined in terms of the size and scope of the landscape, sacred place, or object with cultural value to a California Native American tribe, and that is:

a) Listed or eligible for listing in the California Register of Historical Resources, or in a local register of historical resources as defined in Public Resources Code Section 5020.1(k)?

No Impact. The project site contains no tribal cultural resources that are listed or eligible for listing in the California Register of Historical Resources, or in a local register of historical resources. There would be *no impact*, and no mitigation is required.

b) A resource determined by the lead agency, in its discretion and supported by substantial evidence, to be significant pursuant to criteria set forth in subdivision (c) of Public Resources Code Section 5024.1. In applying the criteria set forth in subdivision (c) of Public Resource Code Section 5024.1, the lead agency shall consider the significance of the resource to a California Native American tribe?

Less than Significant with Mitigation Incorporated. Consultation with UAIC and Shingle Springs revealed that the project site is considered culturally sensitive. Although the NAHC Sacred Lands File was positive, neither tribe identified a tribal cultural resource. Therefore, it is possible that yet-undiscovered tribal cultural resources could be encountered or damaged during ground-disturbing construction activities. This impact would be potentially significant.

Mitigation Measure 3.18-1: Avoid Tribal Cultural Resource; Post Ground Disturbance

A minimum of seven days prior to beginning earthwork, clearing and grubbing, or other soil disturbing activities, SMUD shall contact the Tribes with the proposed earthwork start-date and a Tribal Representative or Tribal Monitor shall be invited to inspect the project site, including any soil piles, trenches, or other disturbed areas, within the first five days of groundbreaking activity, or as appropriate for the type and size of project. During this inspection, a Tribal Representative or Tribal



Monitor may provide an on-site meeting for construction personnel information on TCRs and workers awareness brochure.

If any TCRs are encountered during this initial inspection, or during any subsequent construction activities, Mitigation Measure 3.18-2 shall be implemented.

Mitigation Measure 3.18-2: Unanticipated Discoveries of Potential TCRs

If any suspected TCRs are discovered during ground disturbing construction activities, including midden soil, artifacts, chipped stone, exotic rock (nonnative), or unusual amounts of baked clay, shell, or bone, all work shall cease within 100 feet of the find. Appropriate Tribal Representative(s) shall be immediately notified and shall determine if the find is a TCR (pursuant to PRC section 21074). The tribal representative will make recommendations for further evaluation and treatment, as necessary.

Preservation in place is the preferred alternative under CEQA and the Tribes' protocols, and every effort must be made to preserve the resources in place, including through project redesign. Culturally appropriate treatment may be, but is not limited to, processing materials for reburial, minimizing handling of cultural objects, leaving objects in place within the landscape, returning objects to a location within the project area where they will not be subject to future impacts. The Tribe does not consider curation of TCRs to be appropriate or respectful and request that materials not be permanently curated, unless approved by the Tribe. Treatment that preserves or restores the cultural character and integrity of a Tribal Cultural Resource may include Tribal Monitoring, culturally appropriate recovery of cultural objects, and reburial of cultural objects or cultural soil.

Implementation of Mitigation Measures 3.18-1 and 3.18-2 would reduce impacts to tribal cultural resources to a *less-than-significant* level by requiring notification of tribal representatives prior to earth-disturbing activities and, in the case of a discovery, appropriate treatment and proper care of significant tribal cultural resources.



3.19 Utilities and Service Systems

	ENVIRONMENTAL ISSUES	Potentially Significant Impact	Less Than Significant with Mitigation Incorporated	Less- Than- Significant Impact	No Impact
XIX.Uti	lities and Service Systems.				
Would t	he project:				
a)	Require or result in the relocation or construction of construction of new or expanded water, wastewater treatment or stormwater drainage, electric power, natural gas, or telecommunication facilities, the construction or relocation of which could cause significant environmental effects?				
b)	Have insufficient water supplies available to serve the project and reasonably foreseeable future development during normal, dry and multiple dry years?			\boxtimes	
c)	Result in a determination by the wastewater treatment provider that serves or may serve the project that it has inadequate capacity to serve the project's projected demand, in addition to the provider's existing commitments?				
d)	Generate solid waste in excess of State or local standards, or in excess of the capacity of local infrastructure, or otherwise impair the attainment of solid waste reduction goals?			\boxtimes	
e)	Fail to comply with federal, state, and local management and reduction statutes and regulations related to solid waste?			\boxtimes	

3.19.1 Environmental Setting

The project site currently contains the North City substation, which will be decommissioned before project construction begins. The project site is not served with water, stormwater, wastewater, treatment or stormwater drainage, or telecommunication facilities.

3.19.2 Discussion

a) Require or result in the relocation or construction of construction of new or expanded water, wastewater treatment or stormwater drainage, electric power, natural gas, or telecommunication facilities, the construction or relocation of which could cause significant environmental effects?

Less than Significant. The project does not include the construction of new or expanded water, wastewater treatment, electric power, natural gas, or telecommunication facilities and therefore could not cause significant environmental effects related to the provision of these facilities. The project does include stormwater drainage improvements to accommodate a 100-year storm event. East-flowing runoff would be collected in the project infiltration pond. West-flowing runoff would be collected



by the Western Pacific Railroad's surface water collection system, which has excess drainage capacity. Surface water runoff to the west would be minimized to the extent feasible. Furthermore, the project would implement a WPCP that includes best management practices that address excavation areas, stockpile areas, street entrances and exits, construction vehicle maintenance areas, water tanks, dust suppression activities, and post-construction site stabilization to minimize stormwater runoff. The environmental impacts associated with development of the on-site stormwater drainage system are evaluated throughout this IS. Therefore, the impact would be *less than significant*, and no mitigation is required.

b) Have insufficient water supplies available to serve the project and reasonably foreseeable future development during normal, dry, and multiple dry years?

Less than Significant. Project construction would require a small amount of water for dust suppression activities that would be provided by the City of Sacramento and stored on the site in water tanks. The project would not require new water supplies upon completion of the project. Therefore, the impact related to water supplies would be *less than significant*, and no mitigation is required.

c) Result in a determination by the wastewater treatment provider that serves or may serve the project that it has inadequate capacity to serve the project's projected demand, in addition to the provider's existing commitments?

No impact. The project involves the installation of a soil cover and construction of drainage improvements within the project site. Project implementation would not result in wastewater generation or require wastewater treatment. There would be **no impact**, and no mitigation is required.

- d) Generate solid waste in excess of State or local standards, or in excess of the capacity of local infrastructure, or otherwise impair the attainment of solid waste reduction goals?
- e) Fail to comply with federal, state, and local management and reduction statutes and regulations related to solid waste?

Less than Significant. The project would the installation of a soil cover and construction of drainage improvements within the project site. Substation concrete debris would be consolidated within the NCLF property for use as part of the landfill rough grading. Waste (soil and construction and demolition debris) that is excavated as part of the landfill rough grading of the east slope of the landfill would be consolidated over the landfill surface. Soil is not expected to be hauled off site, however, in the event that any excavated soil would not be consolidated into the rough grading of the project site would be sampled and submitted to the LEA. If hazardous waste is encountered, it would remain on-site or otherwise be disposed of in accordance with applicable statues and regulations, under the direction of the LEA. Thus, this impact would be *less than significant*, and no mitigation is required.



3.20 Wildfire

	ENVIRONMENTAL ISSUES	Potentially Significant Impact	Less Than Significant with Mitigation Incorporated	Less-Than- Significant Impact	No Impact
XX. Wil	dfire.				
	roject located in or near state responsibility areas sclassified as high fire hazard severity zones?				
	ed in or near state responsibility areas or lands ed as very high fire hazard severity zones, would ect:	☐ Yes		🛛 No	
a)	Substantially impair an adopted emergency response plan or emergency evacuation plan?				\boxtimes
b)	Due to slope, prevailing winds, and other factors, exacerbate wildfire risks, and thereby expose project occupants to pollutant concentrations from a wildfire or the uncontrolled spread of a wildfire?				
c)	Require the installation of associated infrastructure (such as roads, fuel breaks, emergency water sources, power lines or other utilities) that may exacerbate fire risk or that may result in temporary or ongoing impacts to the environment?				
d)	Expose people or structures to significant risks, including downslope or downstream flooding or landslides, as a result of runoff, post-fire slope instability, or drainage changes?				

3.20.1 Environmental Setting

The project site is located within a Local Responsibility Area that is designated as a non-Very High Fire Hazard Severity Zone (CAL FIRE 2008). However, Chapter 7, "Public Health and Safety," of the Background Report for the City of Sacramento 2035 General Plan recognizes areas near the American River to be subject to urban wildfires due to the dense tree coverage on the river shorelines (City of Sacramento 2015).

3.20.2 Discussion

- a) Substantially impair an adopted emergency response plan or emergency evacuation plan?
- b) Due to slope, prevailing winds, and other factors, exacerbate wildfire risks, and thereby expose project occupants to pollutant concentrations from a wildfire or the uncontrolled spread of a wildfire?
- c) Require the installation of associated infrastructure (such as roads, fuel breaks, emergency water sources, power lines or other utilities) that may exacerbate fire risk or that may result in temporary or ongoing impacts to the environment?



d) Expose people or structures to significant risks, including downslope or downstream flooding or landslides, as a result of runoff, post-fire slope instability, or drainage changes?

No Impact. The project involves the installation of a soil cover and construction of drainage improvements within the project site. The project would not exacerbate wildfire risks because the project site is not located within a high or very high wildfire hazard zone. Construction equipment would be stored away from vegetation that could provide fire fuel if ignited. In addition, vegetation would be removed or trimmed on the project site, as needed, to ensure that construction activities do not increase risks associated with wildfires. Thus, the project would not affect the potential for wildfires to ignite or spread within areas surrounding the project site. There would be **no impact**, and no mitigation is required.



3.21 Mandatory Findings of Significance

	ENVIRONMENTAL ISSUES	Potentially Significant Impact	Less Than Significant with Mitigation Incorporated	Less-Than- Significant Impact	No Impact
XXI.Ma	ndatory Findings of Significance.				
a)	Does the project have the potential to substantially degrade the quality of the environment, substantially reduce the habitat of a fish or wildlife species, cause a fish or wildlife population to drop below self-sustaining levels, threaten to eliminate a plant or animal community, substantially reduce the number or restrict the range of an endangered, rare, or threatened species, or eliminate important examples of the major periods of California history or prehistory?				
b)	Does the project have impacts that are individually limited, but cumulatively considerable? ("Cumulatively considerable" means that the incremental effects of a project are considerable when viewed in connection with the effects of past projects, the effects of other current projects, and the effects of probable future projects.)				
c)	Does the project have environmental effects that will cause substantial adverse effects on human beings, either directly or indirectly?		\boxtimes		

3.21.1 Discussion

a) Does the project have the potential to substantially degrade the quality of the environment, substantially reduce the habitat of a fish or wildlife species, cause a fish or wildlife population to drop below self-sustaining levels, threaten to eliminate a plant or animal community, substantially reduce the number or restrict the range of an endangered, rare, or threatened species, or eliminate important examples of the major periods of California history or prehistory?

Less than Significant with Mitigation Incorporated. As discussed in Section 3.4, "Biological Resources," of this IS/MND, ground disturbance associated with the project would occur within previously disturbed land, and as explained in Section 3.4, "Biological Resources," no special-status plants are expected to occur on the site. Therefore, the project would have no impact on special-status plant species. The project has potential to adversely affect valley elderberry longhorn beetle, Swainson's hawk, white-tailed kite, and other nesting birds. Potentially significant impacts would be reduced to a less-than-significant level with implementation of Mitigation Measures 3.4-1 and 3.4-2.



As discussed in Section 3.5, "Cultural Resources," a historic-period archaeological site was discovered during the pedestrian survey. While this resource was not evaluated and may be eligible for the California Register of Historical Resources, intact, undisturbed deposits are located between 3 and 18 feet below ground surface. Ground-disturbing activity for the project site will extend 1 to 5 feet below ground surface and therefore would not affect the archaeological site. However, the project site has a high sensitivity for buried historic era archaeological resources. As such, it is possible that archaeological materials could be encountered during ground disturbing activities. Mitigation Measure 3.5-1 would reduce potential impacts to archaeological resources discovered during project construction activities to a *less-than-significant* level by requiring construction monitoring and, in the case of a discovery, preservation options (including data recovery, mapping, capping, or avoidance) and proper curation if significant artifacts are recovered.

b) Does the project have impacts that are individually limited, but cumulatively considerable? ("Cumulatively considerable" means that the incremental effects of a project are considerable when viewed in connection with the effects of past projects, the effects of other current projects, and the effects of probable future projects.)

Less than Significant with Mitigation Incorporated. Project impacts would be individually limited and not cumulatively considerable due to the site-specific nature of the potential impacts. The potentially significant impacts to biological resources and cultural resources can be reduced to a less-than-significant level with implementation of recommended mitigation measures. These impacts would primarily be related to construction activities, would be temporary in nature, and would not substantially contribute to any potential cumulative impacts associated with these topics.

Potentially significant biological resources impacts would be reduced to a less-thansignificant level with implementation of Mitigation Measures 3.4-1 and 3.4-2. Potentially significant cultural resources impacts would be reduced to less-than-significant levels with implementation of Mitigation Measures 3.5-1 and 3.5-2. Potentially significant hazard and hazardous materials impacts would be reduced to a less-than-significant level with implementation of 3.9-1. Potentially significant tribal cultural resources impacts would be reduced to a less-than-significant level with implementation of Mitigation Measures 3.18-1 and 3.18-2.

The project would have no impact or less than significant impacts to the following environmental areas: aesthetics, agriculture and forestry resources, air quality, energy, geology and soils, greenhouse gas emissions, hydrology and water quality, land use and planning, mineral resources, noise, population and housing, public services, recreation, transportation, utilities and service systems, and wildfire. Therefore, the project would not substantially contribute to any potential cumulative impacts for these topics. All environmental impacts that could occur as a result of the project would be reduced to a less-than-significant level through the implementation of the mitigation measures recommended in this document. Implementation of these measures would



ensure that the impacts of the project would be below established thresholds of significance and that these impacts would not combine with the impacts of other cumulative projects to result in a cumulatively considerable impact on the environment as a result of project implementation. Therefore, this impact would be *less than significant*.

c) Does the project have environmental effects that will cause substantial adverse effects on human beings, either directly or indirectly?

Less than Significant with Mitigation Incorporated. The project would have potentially significant impacts related to biological resources, cultural resources, hazards and hazardous materials, and tribal cultural resources. However, all of these impacts would be reduced to less-than-significant levels with incorporation of the mitigation measures included in the respective section discussions above. No other direct or indirect impacts on human beings were identified in this IS/MND. Therefore, this impact would be *less than significant*.



4.0 ENVIRONMENTAL JUSTICE EVALUATION

4.1 Introduction

At present, there are no direct references to the evaluation of environmental justice (EJ) as an environmental topic in the Appendix G Environmental Checklist, CEQA statute, or State CEQA Guidelines; however, requirements to evaluate inconsistencies with general, regional, or specific plans (State CEQA Guidelines Section 15125[d]) and determine whether there is a "conflict" with a "policy" "adopted for the purpose of avoiding or mitigating an environmental effect" (Environmental Checklist Section XI[b]) can implicate EJ policies. As additional cities and counties comply with Senate Bill (SB) 1000 (2016), which requires local jurisdictions to adopt EJ policies when two or more general plan elements are amended, environmental protection policies connected to EJ will become more common.

"Environmental Justice" is defined in California law as the fair treatment and meaningful involvement of people of all races, cultures, incomes, and national origins with respect to the development, adoption, implementation, and enforcement of environmental laws, regulations, and policies (California Government Code Section 30107.3[a]). "Fair treatment" can be defined as a condition under which "no group of people, including racial, ethnic, or socioeconomic group, shall bear a disproportionate share of negative environmental consequences resulting from industrial, municipal, and commercial operations or the execution of federal, state, local, and tribal programs and policies" (EPA 2011).

SMUD created the Sustainable Communities Initiative, which encompasses the framework of EJ, to help bring environmental equity and economic vitality to all communities in SMUD's service area with special attention to historically underserved neighborhoods. The initiative focuses on the development of holistically sustainable neighborhoods through partnerships and collaboration. The goal of this effort is to ensure the advancement of prosperity in the Sacramento region regardless of zip code or socioeconomic status by focusing on equitable access to mobility, a prosperous economy, a healthy environment, and social well-being. To support the initiative, SMUD teams are working internally and with community partners to improve equitable access to healthy neighborhood environments, energy efficiency programs and services, environmentally friendly transit modes (including electric vehicles), and energy-related workforce development and economic development prospects. To the extent these goals seek to avoid environmental impacts affecting vulnerable communities, the State CEQA Guidelines already require consideration of whether a proposed project may conflict with goals that support sustainable communities. The following analysis has been provided by SMUD, as a proactive evaluation in excess of CEQA requirements, to identify any localized existing conditions to which the project, as proposed, may worsen adverse conditions and negatively impact the local community and identifies the need for implementation of additional site or local considerations, where necessary. Environmental justice issues are being considered in this CEQA document to help



inform decision makers about whether the project supports SMUD's goal of helping to advance environmental justice and economic vitality to all communities in SMUD's service area with special attention to historically underserved neighborhoods.

4.2 Regulatory Context

California legislation, state agency programs, and guidance have been issued in recent years that aim to more comprehensively address EJ issues, including SB 1000 (2016), SB 535 (2012) and Assembly Bill (AB) 1550 (2016), AB 617 (2017), the California Department of Justice Bureau of Environmental Justice, the California Communities Environmental Health Screening Tool (CalEnviroScreen), and the Governor's Office of Planning and Research's (OPR's) 2020 General Plan Guidelines, Environmental Justice Element. In particular, SB 1000 has provided an impetus to more broadly address EJ; coupled with the existing requirements of CEQA, it is now time to elevate the coverage of significant environmental impacts in the context of EJ in environmental documents. These other bills have also provided the necessary policy direction to address EJ under CEQA.

4.2.1 Senate Bill 1000

SB 1000, which was enacted in 2016, amended California Government Code Section 65302 to require that general plans include an EJ element or EJ-related goals, policies, and objectives in other elements of general plans with respect to disadvantaged communities (DACs) beginning in 2018. The EJ policies are required when a city or county adopts or revises two or more general plan elements and the city or county contains a DAC. EJ-related policies must aim to reduce the disproportionate health risks in DACs, promote civic engagement in the public decision-making process, and prioritize improvements that address the needs of DACs (California Government Code Section 65302[h]). Policies should focus on improving the health and overall well-being of vulnerable and at-risk communities through reductions in pollution exposure, increased access to healthy foods and homes, improved air quality, and increased physical activity.

4.2.2 Senate Bill 535 and Assembly Bill 1550

Authorized by the California Global Warming Solutions Act of 2006 (AB 32), the capand-trade program is one of several strategies that California uses to reduce greenhouse gases (GHGs) that cause climate change. The state's portion of the capand-trade auction proceeds are deposited in the Greenhouse Gas Reduction Fund (GGRF) and used to further the objectives of AB 32. In 2012, the California Legislature passed SB 535 (de Leon), directing that 25 percent of the proceeds from the GGRF go to projects that provide a benefit to DACs. In 2016, the legislature passed AB 1550 (Gomez), which now requires that 25 percent of proceeds from the GGRF be spent on projects located in DACs. The law requires the investment plan to allocate (1) a minimum of 25 percent of the available moneys in the fund to projects located within and benefiting individuals living in DACs; (2) an additional minimum of 5 percent to



projects that benefit low-income households or to projects located within, and benefiting individuals living in, low-income communities located anywhere in the state; and (3) an additional minimum of 5 percent either to projects that benefit low-income households that are outside of, but within 0.5 mile of, DACs, or to projects located within the boundaries of, and benefiting individuals living in, low-income communities that are outside of, but within 0.5 mile of, DACs.

4.2.3 Assembly Bill 617

AB 617 of 2017 aims to help protect air quality and public health in communities around industries subject to the state's cap-and-trade program for GHG emissions. AB 617 imposes a new state-mandated local program to address nonvehicular sources (e.g., refineries, manufacturing facilities) of criteria air pollutants and toxic air contaminants. The bill requires the California Air Resources Board (CARB) to identify high-pollution areas and directs air districts to focus air quality improvement efforts through the adoption of community emission reduction programs in these identified areas. Currently, air districts review individual stationary sources and impose emissions limits on emitters based on best available control technology, pollutant type, and proximity to nearby existing land uses. This bill addresses the cumulative and additive nature of air pollutant health effects by requiring communitywide air quality assessment and emission reduction planning, called a community risk reduction plan in some jurisdictions. CARB has developed a statewide blueprint that outlines the process for identifying affected communities, statewide strategies to reduce emissions of criteria air pollutants and toxic air contaminants, and criteria for developing community emissions reduction programs and community air monitoring plans.

4.2.4 California Department of Justice's Bureau of Environmental Justice

In February 2018, California Attorney General Xavier Becerra announced the establishment of a Bureau of Environmental Justice within the Environmental Section at the California Department of Justice. The purpose of the bureau is to enforce environmental laws, including CEQA, to protect communities disproportionately burdened by pollution and contamination. The bureau accomplishes this through oversight and investigation and by using the law enforcement powers of the Attorney General's Office to identify and pursue matters affecting vulnerable communities.

In 2012, then Attorney General Kamala Harris published a fact sheet titled, "Environmental Justice at the Local and Regional Level," highlighting existing provisions in the California Government Code and CEQA principles that provide for the consideration of EJ in local planning efforts and CEQA. Attorney General Becerra cites the fact sheet on his web page, indicating its continued relevance.

4.2.5 California Communities Environmental Health Screening Tool

CalEnviroScreen is a mapping tool developed by the Office of Environmental Health Hazards Assessment to help identify low-income census tracts in California that are



disproportionately burdened by and vulnerable to multiple sources of pollution. It uses environmental, health, and socioeconomic information based on data sets available from state and federal government sources to produce scores for every census tract in the state. Scores are generated using 20 statewide indicators that fall into four categories: exposures, environmental effects, sensitive populations, and socioeconomic factors. The exposures and environmental effects categories characterize the pollution burden that a community faces, whereas the sensitive populations and socioeconomic factors categories define population characteristics.

CalEnviroScreen prioritizes census tracts based on their combined pollution burden and population characteristics score, from low to high. A percentile for the overall score is then calculated from the ordered values. The California Environmental Protection Agency has designated the top 25 percent of highest scoring tracts in CalEnviroScreen (i.e., those that fall in or above the 75th percentile) as DACs, which are targeted for investment proceeds under SB 535, the state's cap-and-trade program.

4.2.6 Governor's Office of Planning and Research's 2020 Updated EJ Element Guidelines

OPR published updated General Plan Guidelines in June 2020 that include revised EJ guidance in response to SB 1000. OPR has also published example policy language in an appendix document along with several case studies to highlight EJ-related policies and initiatives that can be considered by other jurisdictions. Section 4.8 of the General Plan Guidelines contains the EJ guidance. The guidelines offer recommendations for identifying vulnerable communities and reducing pollution exposure related to health conditions, air quality, project siting, water quality, and land use compatibility related to industrial and large-scale agricultural operations, childcare facilities, and schools, among other things. It provides many useful resources, including links to research, tools, reports, and sample general plans.

4.3 Sensitivity of Project Location

4.3.1 Community Description

As part of its Sustainable Communities Initiative, SMUD created and maintains the Sustainable Communities Resource Priorities Map,¹ which reflects several data sets related to community attributes that SMUD uses to identify historically underserved communities. One of the key components of the map is the California Communities Environmental Health Screening Tool (CalEnviroScreen Version 3.0), which identifies communities facing socioeconomic disadvantages or health disadvantages such as multiple sources of pollution. The Sustainable Communities Resource Priorities map provides an analysis of current data sets to indicate areas ranging from low to high sensitivity and can be used to describe the relevant socioeconomic characteristics and

¹ The Sustainable Communities Resource Priorities Map is available at <u>https://usage.smud.org/SustainableCommunities/?_ga=2.223364443.1927542179.1598288052-1197903775.1589235097.</u>



current environmental burdens of the project area can be described. SMUD has determined that it will evaluate EJ effects for projects located in, adjacent to, or proximate to (e.g., within 500 feet of) a high-sensitivity area as shown on the Sustainable Communities Resource Priorities Map or located in a census tract with a CalEnviroScreen score of 71% or greater.

The proposed project is located in a high sensitivity area per the Sustainable Communities Resource Priorities Map (SMUD 2020). The project area is a high sensitivity area because the project area was designated as an Opportunity Zone, a Sacramento Promise Zone, and as a Disadvantaged Communities by state Senate Bill 535, which are used as tools for targeting economic development, designated by the Healthy Sacramento Coalition as an area with consistent high rates of poor health outcomes, and designated as located in an area with a population that is highly vulnerable and susceptible to harm from exposure to a hazard, and its ability to prepare for, respond to, and recover from hazards.

The proposed project is located in a census tract with a CalEnviroScreen score of 91% or greater, which indicates the area is confronted with many burdens and vulnerabilities from environmental pollutants. The high CalEnviroScreen score is driven by environmental conditions such as multiple potential exposures to pollutants and adverse environmental conditions caused by pollution, and high health and socioeconomic vulnerability to pollution. The pollution burden of the census tract is from a high concentration of groundwater and soil cleanup sites and solid waste facilities, including the project site. The population characteristics of the census tract that contribute to a community's pollution burden and vulnerability include low birth weight, poverty and unemployment.

4.4 Environmental Conditions

This discussion references the analysis conducted in the Environmental Checklist of the IS/MND and provides additional detail with respect to the current environmental conditions in the project area. Within CalEnviroScreen, the census tract associated with the project site's score is largely driven by the identification (within CalEnviroScreen) of the North City substation and the presence of the former landfill at the project site. Additionally, the American River, located to the north of the project site, is listed as an impaired water body. The focus of this discussion is on environmental justice issues relevant to the project.

- **Aesthetics:** The visual characteristics of the project site and adjacent uses are largely vacant but previously disturbed land with some industrial land uses to the west and east. The site is publicly visible from the American River levee but is not visible from nearby roadways or residences.
- Air Quality: The project site is located in an area adjacent to an existing rail line and is located on former disposal sites. Nearby industrial uses can also contribute toxic air contaminants to the area during operation. Nearby receptors



are located approximately 780 feet from the edge project site, either across the American River or to the south of the existing rail line. The nearby receptors are located at lower elevation than the project site.

- Cultural Resources and Tribal Cultural Resources: There are no known cultural resources or tribal cultural resources on the project site.
- Energy: Communities near the project area have access to electric vehicles through a local car share, and the portion of the project area to the south of the site within the "home zone" where those vehicles may be parked. The project area is served by SMUD, which offers the Greenergy program, which offers electricity generated with 100 percent renewable and carbon-free resources.
- Greenhouse Gas Emissions and Climate Change Vulnerabilities: The project area is in an area that would likely be subject to increased heat stress from climate change. Although the project area is not in a 100-year flood zone, maximum flood depth maps indicate the area may be inundated under certain levee breach scenarios (Sacramento County 2015). Furthermore, climate change can exacerbate any issues with levees (Romero 2020).
- Hazards and Hazardous Materials: There are no active hazardous materials sites adjacent to the project site. As discussed in Section 3.9, Hazardous and Hazardous Materials, above, the site contains soil contaminated with metals, petroleum hydrocarbons, and semi-volatile organic compounds were at the surface of the NCLF site; and dieldrin and arsenic exceeding environmental screening levels were found approximately 1.5 feet below ground surface within the Lot 31 parcel. PCBs and dioxins/furans were also found on site, but in concentrations below environmental screening levels. Existing industrial operations in the vicinity of the project site are conducted in accordance with applicable regulations related to on-site operations and transport and storage of materials.
- **Noise:** Noise sources in the project area include vehicle and rail traffic, as well as noise associated with nearby industrial operations. No sensitive receptors (i.e., residences) are located approximately 780 feet from the edge of the project site. Due to the distance between the construction activities to the sensitive receptor, and the relative elevation difference (the project site is located at a higher elevation), noise would be expected to dissipate and not substantially affect nearby residents.
- **Public Services:** Public services such as police and fire protection are available in the area.
- **Recreation:** The nearest park is about 0.3 mile from the project site.



- **Transportation:** The project site is largely inaccessible with no paved roads or bicycle facilities or directly accessible public transit access points (e.g., light rail, bus, and train).
- **Utilities:** Due to the lack of development at the project site, no utility connections are provided on-site or within the adjacent properties to the east. The remainder of the project area is served by SMUD for electricity and by the City for storm drains and sewers.

4.5 Evaluation of the Project's Contribution to a Community's Sensitivity

As noted previously, the project would involve the recontouring and closure of NCLF and Lot 31. The project's contributions to the community's sensitivity are as follows:

- Aesthetics: There would be temporary and minor modification of views in the project area during construction activities due to presence of construction equipment, which is common in urban areas. The project may increase the aesthetic setting of the area because it would involve the permanent closure of the former landfill sites and allow for the potential use of the site as a recreational amenity by the City in the future, as noted in Chapter 2, "Project Description."
- Air Quality: Some excavation and grading would be required during recontouring and the placement of additional soil material at the project site. This would result in emissions of diesel particulate matter and fugitive dust at the project site, as discussed in Section 3.3., Air Quality, criterion (c). Considering the highly dispersive properties of diesel PM, the relatively low mass of diesel PM emissions that would be generated at any single place during project construction, and the relatively short period during which diesel-PM-emitting construction activities would take place, construction-related TACs would not expose sensitive receptors to an incremental increase in cancer risk that exceeds 10 in one million. As discussed in Chapter 2, soil stabilization and dust suppression activities would be used as part of the WPCP and would satisfy the requirements of Fugitive Dust Rule 403, set forth by SMAQMD, which would minimize emissions of PM₁₀ and PM_{2.5}. These measures would be consistent with the best management practices and best available control technology practices required by SMAQMD.
- **Cultural Resources and Tribal Cultural Resources:** The project would not affect known cultural resources or tribal cultural resources.
- **Energy:** The project would not affect access to electricity or electric vehicles because it would not preclude access to car shares, and electrical service would be maintained throughout construction.



- **Greenhouse Gas Emissions and Climate Change Vulnerabilities:** The project would not worsen the area's flooding vulnerabilities because it would not affect the area's topography or levee system.
- Hazards and Hazardous Materials: The use and handling of hazardous materials during construction would be conducted in a manner consistent with existing regulations, including CCR Title 27. In addition, a SSHSP would be implemented during construction activities, which would reduce the potential for construction worker, and by consequence the surrounding communities, from exposure to hazardous materials. Upon completion of construction, no on-site operations would involve the use, transport, or disposal of potential hazardous materials. The perimeter landfill gas wells will continue to be monitored during post-closure activities to ensure methane levels at the property boundary are in compliance with state requirements for subsurface combustible gas migration control.
- **Noise:** Noise would be generated during construction, but it would be temporary, conducted in compliance with the City of Sacramento Noise Ordinance, and similar to other construction type noise that occurs in downtown Sacramento. No substantial increases in ambient noise levels at sensitive receptors in the area would occur.
- **Public Services:** As the project site is undeveloped, the project would not interrupt or otherwise affect the provision of public services to the area.
- **Recreation:** The project would not affect any parks or recreational opportunities. Future use of the site may potentially include recreation, pending deeding of the land to the City, and other utility improvements. Please note that details and funding related to these actions are unknown at this time, cannot be known at the time of release of this document, and when they are undertaken would constitute separate efforts from the project (i.e., would be analyzed as separate project under CEQA).
- **Transportation:** The project site would not affect public transit access points or bike lanes.
- **Utilities:** The project would not adversely affect provision of utilities. The existing transmission towers at the site would be maintained, and no interruption or reduction in service capacity would occur as a result of the project.

As described for each environmental resource area, the project would not contribute to the community's current sensitivity.



4.6 Summary of Environmental Justice Assessment

Per SMUD's Sustainable Communities Resource Priorities Map, 2 which reflects several data sets related to community attributes that SMUD uses to identify historically underserved communities, the project site is located in a high sensitivity area (SMUD 2020), due in part to the project area's designation as an Opportunity Zone, a Sacramento Promise Zone, and as a Disadvantaged Communities by state Senate Bill 535. However, the project involves the improvement and long-term closure of a former landfill sites. Objectives of the project include remediating the NCLF and Lot 31 to be in compliance with current requirements and regulations, which are designed to ensure that construction-related and post-closure activities associated with the project site would not pose a threat to human health and the environment, to minimize potential impacts to sensitive receptors, public health and the environment by reducing infiltration and improving storm water runoff quality from the site and reducing the chance for direct contact with solid waste and waste constituents. The project will reduce potential impacts on the community by minimizing the potential for release of hazardous materials into the environment and providing a benefit to public health. As a result, the project does not have the potential to further affect the community and/or worsen existing adverse environmental conditions. Further, upon final closure of the NCLF and pending deeding of the land to the City the NLCF could repurpose the site for recreational and beneficial use to the community. Therefore, no existing environmental justice conditions would be worsened as a result of the project.

Although the project would not worsen existing environmental justice conditions, as a leader in building healthy communities, one of SMUD's Sustainable Communities goals is to help bring environmental equity and economic vitality to all communities. By investing in underserved neighborhoods and working with community partners, SMUD is part of a larger regional mission to deliver energy, health, housing, transportation, education and economic development solutions to support sustainable communities. Sustainable Communities currently has two partnerships in the project area:

 Sierra Nevada Journeys: With an investment from SMUD's Sustainable Communities, Sierra Nevada Journeys is conducting a community needs assessment in order to develop cultural relevant education materials. This information will be shared with SMUD/other local partners and will be used to develop curriculum that is pertinent to historically marginalized communities as well as inclusive of Black, Indigenous, and People of Color. The new curriculum will be deployed through Sierra Nevada Journeys' Classroom Unleashed Program.

² The Sustainable Communities Resource Priorities Map is available at <u>https://usage.smud.org/SustainableCommunities/?_ga=2.223364443.1927542179.1598288052-1197903775.1589235097.</u>



- The mission of Sierra Nevada Journeys is to deliver innovative outdoor, sciencebased education programs for youth to develop critical thinking skills and to inspire natural resource stewardship. More than 50 percent of the students they serve are from low-income families and 61 percent are students of color, working with Title 1 schools in the area. In addition, Sierra Nevada Journeys strong working relationships with local Tribes.
- Sacramento Native American Health Center(s): The Sacramento Native American Health Center Inc. (SNAHC) is a non-profit, Federally Qualified Health Center, located in Midtown Sacramento. The health center is committed to enhancing quality of life by providing a culturally competent, holistic, and patientcentered continuum of care. There are no tribal or ethnic requirements to receive care here.
- SNAHC is community-owned and operated; a Board of Directors governs the center. Since the grand opening the center staff has grown to meet the needs of the community, 26 percent are Native American from both local and out-of-state Tribes.



5.0 LIST OF PREPARERS

SACRAMENTO MUNICIPAL UTILITY DISTRICT

Kim Crawford Environmental Specialist
ASCENT
Chris MundhenkPrincipal
Marianne LowenthalProject Manager
Jim MerkEditor
Alta CunninghamCultural Resources Specialist
Erin Kraft Environmental Planner
Masury Lynch Air Quality Specialist
Dimitri AntoniouNoise Specialist
Carlos Alvarado Wildlife Biologist
Tammie Beyerl Senior Wildlife Biologist
Lisa MerryGIS Specialist
Phi NgoGIS Specialist
Corey AllingGraphics Specialist
Gayiety Lane Publishing Specialist
Michele Mattei Publishing Specialist
ICF
Christiaan Havelaar Senior Archaeologist
Erik AllenArchaeologist



This page intentionally left blank.



6.0 **REFERENCES**

Chapter 1, "Introduction"

No sources are cited in this section.

Chapter 2, "Project Description"

Brown and Caldwell. 2015. *Site Investigation Results Report. North City Substation Property*. Sacramento California. Prepared for SMUD.

- Kleinfelder. 2011. Field Investigation Report. Blue Diamond Property. Sacramento, California.
- Sacramento Municipal Utility District. 2014. Substation E Substation Initial Study/Mitigated Negative Declaration.
- SMUD. See Sacramento Municipal Utility District.

Section 3.1, "Aesthetics"

California Department of Transportation. 2020. Officially Designated County Scenic Highways. Available: <u>https://dot.ca.gov/-/media/dot-</u> <u>media/programs/design/documents/od-county-scenic-hwys-2015-a11y.pdf</u>. Accessed: October 2020.

Caltrans. See California Department of Transportation.

Section 3.2, "Agriculture and Forestry Resources"

- California Department of Conservation. 2018. California Important Farmland Finder. Accessed September 11, 2020.
- City of Sacramento. 2019. Planning and Development Code. Available: <u>https://www.cityofsacramento.org/-</u> <u>/media/Corporate/Files/CDD/Planning/Maps/Sacramento_Zoning_Cv10/Sacrame</u> nto_Zoning_17X22.pdf?la=en. Accessed: October 2020.
- DOC. See California Department of Conservation.
- Sacramento County. 2020. Sacramento County GIS Open Data Site. Available: <u>https://data.saccounty.net/datasets/199810930ef9465a9a1ae0315e5a7535_0</u>. Accessed: October 2020.



Section 3.3, "Air Quality"

California Air Resources Board. 2019. Maps of State and Federal Area Designations. Available: https://ww2.arb.ca.gov/resources/documents/maps-state-and-federalarea-

designations#:~:text=CARB%20makes%20State%20area%20designations,sulfid e%2C%20and%20visibility%20reducing%20particles. Accessed: October 7, 2020.

- CARB. See California Air Resources Board.
- EPA. See U.S. Environmental Protection Agency.
- Miller, Joseph P.E., and Wendell Minshew, P.E. 2020 (April 21). SMUD North City Landfill Closure. Evaluation of Landfill Gas Generation and Migration Potential Review Draft. Letter memorandum to Sarah Cheney, P.E., SMUD North City Landfill Closure Project Manager. Sacramento, CA.
- U.S. Environmental Protection Agency. 2018. Criteria Air Pollutants. Available: https://www.epa.gov/criteria-air-pollutants. Accessed: October 7, 2020.

Section 3.4, "Biological Resources"

- California Department of Fish and Wildlife. 2005. *California Wildlife Habitat Relationship System*. California Interagency Wildlife Task Group.
- California Natural Diversity Database. 2020. California Natural Diversity Database. 2020. BIOS selection. Accessed August 2020.
- California Native Plant Society, Rare Plant Program. 2020. Inventory of Rare and Endangered Plants (online edition, v8-02). California Native Plant Society, Sacramento, CA. Available: http://www.rareplants.cnps.org. Accessed August 2020.
- CDFW. See California Department of Fish and Wildlife.
- CNDDB. See California Natural Diversity Database.
- CNPS. See California Native Plant Society.
- Dunk, Jeffrey R. 1995. White-Tailed Kite. The Birds of North America. No. 170.
- England, A. Sidney, James A Estep, and Waldo R. Holt. 1995. Nest-Site Selection and Reproductive Performance of Urban-Nesting Swainson's Hawks in the Central Valley of California. *Journal of Raptor Research*. Volume 29(3): 179-186.
- England, A. Sidney, Marc J Bechard, and Stuart Houstin. 1997. Swainson's Hawk. *The Birds of North America.* No 265, 1997.



- Erichsen, A. L, N.D. Ottum, and D.M. Fry. 1994. The white-tailed kite: GIS analysis of habitat selection in the Sacramento Valley, California with implications for conservation of wildlife in agricultural landscapes.
- Estep, James A. 1989. *Biology, Movement, and Habitat Relationships of the Swainson's Hawk in the Central Valley of California*. State of California Department of Fish and Game.
 - ——. 2009 (January). The Distribution, Abundance, and Habitat Associations of the Swainson's Hawk (Buteo Swainsoni) in the City of Elk Grove, California. Prepared for the City of Elk Grove.
- Swainson's Hawk Technical Advisory Committee. 2000. *Recommended Timing and Methodology for Swainson's Hawk Nesting Surveys in California's Central Valley.*
- U.S. Fish and Wildlife Service. 2017. *Framework for Assessing Impacts to the Valley Elderberry Longhorn Beetle*.
 - ——. 2020a (August 20). List of Threatened and Endangered Species that may occur in your Proposed Project Location, and/or may be Affected by your Proposed Project. Consultation Code: 08ESMF00-2020-SLI-2680.
- ——. 2020b. National Wetlands Inventory. Accessed: September 2020.
- USFWS. See U.S. Fish and Wildlife Service.

Section 3.5, "Cultural Resources"

ICF. 2020 (December). *Cultural Resources Inventory Report for the North City Landfill Project, Sacramento County, California*. December. Sacramento, CA. Prepared for the Sacramento Municipal Utility District, Sacramento, CA.

Section 3.6, "Energy"

California Energy Commission. 2020. California Gasoline Data, Facts, and Statistics. Available: https://www.energy.ca.gov/data-reports/energy-almanac/transportationenergy/california-gasoline-data-facts-andstatistics#:~:text=In%202015%2C%2015.1%20billion%20gallons,Board)%20and%2 010%20percent%20ethanol. Accessed October 12, 2020.

California Public Utilities Commission. 2019. California Renewables Portfolio Standard Annual Report. Available: https://www.cpuc.ca.gov/uploadedFiles/CPUC_Public_Website/Content/Utilities_an d_Industries/Energy_-

_Electricity_and_Natural_Gas/2019%20RPS%20Annual%20Report.pdf. Accessed October 12, 2020.



. 2020. Natural Gas and California. Available:

https://www.cpuc.ca.gov/natural_gas/#:~:text=California's%20natural%20gas%20util ities%20provide%20service%20to%20over%2011%20million%20gas%20meters.&t ext=Although%20very%20small%20in%20number,core%20customers%20consum e%20about%2035%25. Accessed October 12, 2020.

- CEC. See California Energy Commission.
- CPUC. See California Public Utilities Commission.
- EIA. See U.S. Energy Information Administration.
- U.S. Energy Information Administration. 2019. Investor-Owned Utilities Served 72% of U.S. Electricity Customers in 2017. Available: https://www.eia.gov/todayinenergy/detail.php?id=40913#:~:text=The%20two%20I argest%20IOUs%20are,%2C%20and%20municipal%2Drun%20utilities. Accessed October 12, 2020.

 2020. California State Profile and Energy Estimates. Available: https://www.eia.gov/state/analysis.php?sid=CA#:~:text=California%20is%20the% 20largest%20consumer,used%20in%20the%20transportation%20sector. Accessed October 12, 2020.

Section 3.7, "Geology and Soils"

- Brown and Caldwell. 2015. *Site Investigation Results Report. North City Substation Property*. Sacramento California. Prepared for SMUD.
- California Department of Conservation, California Geological Survey. 2016. *Earthquake Shaking Potential for California*. Available: <u>https://www.conservation.ca.gov/cgs/Documents/MS_48.pdf</u>. Accessed October 2020.
- Hargis +Associates. 2020. *Groundwater Monitoring Report First Quarter 2020. North City Landfill. North B Street and 20th Street. Sacramento, CA.*
- Jennings, C. W. (1994), Fault Activity Map of California and Adjacent Areas with Locations and Ages of Recent Volcanic Eruptions, California Department of Conservation, Division of Mines and Geology.
- Kleinfelder. 2011. *Field Investigation Report. Blue Diamond Property*. Sacramento, California.
- NRCS. See US Department of Agriculture, Natural Resources Conservation Service.



Natural Resources Conservation Service. 2020. *Web Soil Survey National Cooperative Soil Survey*. Available:

https://websoilsurvey.nrcs.usda.gov/app/WebSoilSurvey.aspx. Accessed November 2020.

- Society of Vertebrate Paleontology. 2010. Standard Procedures for the Assessment and Mitigation of Adverse Impacts to Paleontological Resources. Available: <u>http://vertpaleo.org/Membership/Member-</u> Ethics/SVP Impact Mitigation Guidelines.aspx. Accessed October 2020.
- SVP. See Society of Vertebrate Paleontology.

Section 3.8, "Greenhouse Gas Emissions"

Intergovernmental Panel on Climate Change. 2013. Chapter 6, Carbon and Other Biogeochemical Cycles. Pages 465–570 in *Climate Change 2013: The Physical Science Basis*. Working Group I Contribution to the Fifth Assessment Report of the Intergovernmental Panel on Climate Change. Available: https://www.ipcc.ch/site/assets/uploads/2018/02/WG1AR5_Chapter06_FINAL.pd f. Accessed October 9, 2020.

—. 2014. Climate Change 2014 Synthesis Report: Summary for Policymakers. Available: https://www.ipcc.ch/pdf/assessmentreport/ar5/syr/AR5_SYR_FINAL_SPM.pdf. Accessed October 9, 2020.

Sacramento Metropolitan Air Quality Management District. 2020 (April). SMAQMD Thresholds of Significance Table. Available: http://www.airquality.org/Residents/CEQA-Land-Use-Planning/CEQA-Guidance-Tools. Accessed October 9, 2020.

SMAQMD. See Sacramento Metropolitan Air Quality Management District.

Section 3.9, "Hazards and Hazardous Materials"

California Department of Forestry and Fire. 2020. FHSZ Viewer. Available: <u>https://egis.fire.ca.gov/FHSZ/</u>. Accessed: October 2020.

California Department of Toxic Substances Control. EnviroStor Database. Available: <u>https://dtsc.ca.gov/your-envirostor/</u>. Accessed: October 2020.

- City of Sacramento. 2005 (April). *City of Sacramento, CA Emergency Operations Plan.* Available: <u>http://www.sacramentoready.org/Documents/sac_018942.pdf</u>
- DTSC. See California Department of Toxic Substances Control.
- Kleinfelder. 2011. *Field Investigation Report. Blue Diamond Property*. Sacramento, California.



- Miller, Joseph P.E., and Wendell Minshew, P.E. 2020 (April 21). SMUD North City Landfill Closure. Evaluation of Landfill Gas Generation and Migration Potential Review Draft. Letter memorandum to Sarah Cheney, P.E., SMUD North City Landfill Closure Project Manager. Sacramento, CA.
- State Water Resources Control Board. 2020. Geo Tracker. Available: <u>https://geotracker.waterboards.ca.gov/</u>. Accessed: October 2020.
- SWRCB. See State Water Resources Control Board.

Section 3.10, "Hydrology and Water Quality"

- Brown and Caldwell. 2015. *Site Investigation Results Report. North City Substation Property*. Sacramento California. Prepared for SMUD.
- California Department of Water Resources. 2020. SGMA Basin Prioritization Dashboard. Accessed: October 2020.
- DWR. See California Department of Water Resources.
- Federal Emergency Management Agency. 2015. National Flood Hazard Layer. Panel 0180J Effective June 16, 2015. Available: http://www.msc.fema.gov.
- Hargis +Associates. 2020. *Groundwater Monitoring Report First Quarter 2020. North City Landfill. North B Street and 20th Street. Sacramento, CA.*

Section 3.11, "Land Use and Planning"

No sources are cited in this section.

Section 3.12, "Mineral Resources"

- Dupras, D. L. 1988. Mineral Land Classification: Portland Cement Concrete-Grade Aggregate in the Sacramento-Fairfield Production. Consumption Region.
- Sacramento County. 2010. Final Environmental Impact Report Volume II, Sacramento County General Plan Update.

Section 3.13, "Noise"

California Department of Transportation. 2013. (September). *Technical Noise Supplement*. California Department of Transportation Division of Environmental Analysis. Sacramento, CA. Prepared by ICF Jones & Stokes.

Caltrans. See California Department of Transportation.



- Federal Transit Administration. 2006. *Transit Noise and Vibration Impact Assessment*. Washington, D.C. Available: https://www.transit.dot.gov/regulations-andguidance/environmental-programs/fta-noise-and-vibration-impact-assessment. Accessed July 3, 2017.
 - ——. 2018. Transit Noise and Vibration Impact Assessment Manual. U.S Department of Transportation. Prepared by John A Volpe, National Transportation Systems Center.
- FTA. See Federal Transit Administration.
- City of San Marcos. 2011. Appendix D: Noise Assessment for the University District Rock Crusher Conditional Use Permit. Prepared by LDN Consulting Inc.

Section 3.14, "Population and Housing"

No sources are cited in this section.

Section 3.15, "Public Services"

- Sacramento Fire Department. 2019. Engine Company First-In Districts and Response Zones - BARB Configuration. Available: https://www.cityofsacramento.org/-/media/Corporate/Files/Fire/Maps/Engine-Districts-20120423.pdf?la=en. Accessed September 21, 2020.
- Sacramento Police Department. 2016. Sacramento Police Department 2016 Annual Report. Available: https://www.cityofsacramento.org/-/media/Corporate/Files/Police/About-SPD/Annual-Reports/ar16.pdf?la=en. Accessed September 24, 2020.
- SFD. See Sacramento Fire Department.

SPD. See Sacramento Police Department.

Section 3.16, "Recreation"

No sources are cited in this section.

Section 3.17, "Transportation"

No sources are cited in this section.

Section 3.18, "Tribal Cultural Resources"

No sources are cited in this section.



Section 3.19, "Utilities and Service Systems"

No sources are cited in this section.

Section 3.20, "Wildfire"

CAL FIRE. See California Department of Forestry and Fire Protection.

- California Department of Forestry and Fire Protection. 2008 (July 30). Sacramento County, Very High Fire Hazard Severity Zones in LRA. 1:100,000 Scale. Sacramento, CA.
- City of Sacramento. 2015 (March 3). *Sacramento 2035 General Plan Background Report*. Adopted March 3, 2015.

Section 3.21, "Mandatory Findings of Significance"

No sources are cited in this section.

Chapter 4, "Environmental Justice Evaluation"

EPA. See U.S. Environmental Protection Agency.

- Romero, Ezra David. "Could Sacramento Flood Like New Orleans? It's possible, But Water Managers Are Trying To Make It Less Likely." *CapRadio*. <u>https://www.capradio.org/articles/2020/01/21/could-sacramento-flood-like-new-orleans-its-possible-but-water-managers-are-trying-to-make-it-less-likely/</u>. Accessed January 2021.
- Sacramento County. 2015. Storm Ready: American River South Flood Maps. Available at <u>https://waterresources.saccounty.net/stormready/Pages/American-River-</u> <u>South-Flood-Maps.aspx</u>. Accessed September 4, 2020.
- Sacramento Municipal Utility District. 2020. Sustainable Communities Resource Priorities Map. Available: <u>https://usage.smud.org/SustainableCommunities/?_ga=2.56450731.1470289330.</u> 1602260466-1c965eb829e0a76be61bbfcd2ac34f63. Accessed October 9, 2020.
- SMUD. See Sacramento Municipal Utility District.
- U.S. Environmental Protection Agency. 2011 (September). *Plan EJ 2014*. Available: <u>https://nepis.epa.gov/Exe/ZyPDF.cgi/P100DFCQ.PDF?Dockey=P100DFCQ.PDF</u>. Accessed August 24, 2020.

SSS No.

TR21-002

BOARD AGENDA ITEM

STAFFING SUMMARY SHEET

Committee Meeting & Date ERCS - 05/19/21 Board Meeting Date May 20, 2021

	то															
1. Jon Olson	6.	5. Stephen Clemons														
2. Scott Martin				7.	-											
3. Jennifer Davids	3. Jennifer Davidson															
4. Frankie McDerr	9.	9. Legal														
5. Tracy Carlson	10.															
Consent Calendar	X Yes	No If no, schedt	ule a dry run presentation.	Bud	geted		Yes	х	No (If no, exp section.)	olain in Cos	t/Budgeted					
FROM (IPR)			DEPARTMENT	MAIL STOP EXT. DATE SENT												
Russell Mills			Treasury						B355	6509	4/26/21					
Requested Action: Summary:	IARRATIVE: Requested Action: Approve the sale of 2023 local Resource Adequacy (RA), on behalf of Valley Clean Energy (VCE), to the newly designated Central Procurement Entity (CPE), Pacific Gas & Electric (PG&E).															
Board Policy: (Number & Title) Benefits:	Strategic Direction SD-3, Access to Credit Markets; Strategic Direction SD-11, Public Power Business Model; Strategic Direction SD-17, Energy Risk Management; Strategic Direction SD-19, Diversified Business Allows VCE to monetize its Local RA for 2023 and improve its financial position as a result.															
Cost/Budgeted: Alternatives:	Not Applicable If no action is taken, SMUD would be unable to sell VCE's Local RA in order to recover the costs it has already incurred under the original regulatory construct for RA.															

Affected Parties: Energy Trading & Contracts, Treasury, Settlements

Coordination: Community Energy Services, Energy Trading & Contracts, Treasury, Legal

Presenter: Russell Mills, Director of Risk Management & Treasurer

Additional Links:

Approval for Valley Clean Energy (VCE) Trading Transaction

ITEM NO. (FOR LEGAL USE ONLY)

ITEMS SUBMITTED AFTER DEADLINE WILL BE POSTPONED UNTIL NEXT MEETING.

SMUD-1516 1/16 Forms Management

SUBJECT

Page 1

SSS No.

BOARD AGENDA ITEM BOD 2021-003

STAFFING SUMMARY SHEET

Committee Meeting & Date ERCS 2021 Board Meeting Date N/A

ТО												то		
												10		
1.	Stephen Clemons													
2.	Frankie McDermott													
3.							8.							
4.							9.	Legal	l					
5.							10.	CEO	& (Gener	al N	/Ianager		
Consent C	Consent Calendar			x	No If no, sc presentation	hedule a dry run 1.	Budgeted Yes				No (If no, explain in Cost/Budgeted section.)			
FROM (IPR	,					DEPARTMENT						MAIL STOP	EXT.	DATE SENT
Brandon NARRATI	Rose / Donn	a Loft	on			Board Office						B307	5079	12/22/20
	ve: ested Action	• Dr	ovido		mmorriofo	ommittee direction	on from	the De	ard t	o Staf	r			
	Summary Board Policy	op mo Bo pr r: G e) ac	During a Board discussion at the January 2017 Policy Committee, the Board requested having an on-going opportunity to do a wrap up period at the end of each committee meeting to summarize various Board member suggestions and requests that were made at the meeting in an effort to make clear the will of the Board. The Committee Chair will summarize Board member requests that come out of the committee presentations for this meeting. GP-4 Agenda Planning states the Board will focus on the results the Board wants the organization to achieve.											
	Benefits	the	Having an agendized opportunity to summarize the Board's requests and suggestions that arise during the committee meeting will help clarify what the will of the Board.											
Co	st/Budgeted	l: N	N/A											
	Alternatives	: N	Not summarize the Board's requests at this meeting.											
Affe	ected Parties	в: В	Board of Directors and Executive Staff											
C	coordination	: D	Donna Lofton, Special Assistant to the Board											
	Presenter	: Br	Brandon Rose, ERCS Committee Chair											

Additional Links:

SUBJECT

Summary of Committee Direction

ITEM NO. (FOR LEGAL USE ONLY)

ITEMS SUBMITTED AFTER DEADLINE WILL BE POSTPONED UNTIL NEXT MEETING.